MINUTES OF MEETING OF BOARD OF DIRECTORS FEBRUARY 17, 2022

THE STATE OF TEXAS	§
COUNTY OF HARRIS	§
HARRIS COUNTY MUNICIPAL UTILITY DISTRICT NO. 132	§

The Board of Directors (the "*Board*") of Harris County Municipal Utility District No. 132 (the "*District*") met in regular session, open to the public, at the office of Norton Rose Fulbright US LLP, 1301 McKinney, Suite 5100, Houston, Texas 77010, and via teleconference, on February 17, 2022 at 3:00 p.m.; whereupon the roll was called of the Board, to-wit:

Tim Stine, President
Don House, Vice President
Gregg Mielke, Secretary
Michael Whitaker, Assistant Secretary
Darrell Jamison, Assistant Secretary

All members of the Board were present. Also attending all or parts of the meeting were Mr. Nick Bailey of BGE, Inc. ("BGE"), engineers for the District; Ms. Lina Loaiza of Bob Leared Interests, Tax Assessor and Collector for the District; Ms. Karrie Kay of Myrtle Cruz, Inc. ("MCI"), bookkeepers for the District; Mr. Allen Jenkins of Inframark ("Inframark"), operator of the District's facilities; and Ms. Kathleen Ellison and Ms. Jane Maher of Norton Rose Fulbright US LLP ("NRF"), attorneys for the District.

Call to Order. The President called the meeting to order in accordance with notice posted pursuant to law, copies of certificates of posting of which are attached hereto as *Exhibit "A"*, and the following business was transacted:

- 1. Board finding of existence of emergency or public necessity making the convening at one location of a quorum of the governmental body difficult or impossible and permitting a meeting by telephone pursuant Section 551.125 of the Texas Open Meetings Act. Upon motion by Director House, seconded by Director Jamison, after full discussion and the question being put to the Board, the Board voted unanimously to find the existence of an emergency or public necessity making the convening at one location of a quorum of the governmental body difficult or impossible and permitting a meeting by telephone pursuant to Section 551.125 of the Texas Open Meetings Act due to COVID-19 variants.
 - 2. **Public Comments.** There were no comments.
- 3. **Minutes.** Proposed minutes of the regular meeting of January 20, 2022, previously distributed to the Board, were presented for approval. Upon motion by Director Mielke, seconded by Director House, after full discussion and the question being put to the Board, the Board voted unanimously to approve the minutes of the meeting of January 20, 2022, as revised.
- 4. **Review Tax Assessor and Collector's Report and authorize payment of certain bills.** The President recognized Ms. Loaiza, who reviewed with the Board the Tax Assessor and Collector's Report, a copy of which is attached hereto as *Exhibit B*. She reported that 94.75% of the District's 2021 taxes had been collected as of January 31, 2022.
 - Ms. Loaiza reviewed a spreadsheet of the appraised value split history, residential vs.

commercial, a copy of which is attached hereto as Exhibit C.

Upon motion by Director House, seconded by Director Whitaker, after full discussion and the question being put to the Board, the Board voted unanimously to approve the Tax Assessor and Collector's Report and to authorize payment of check numbers 1019 through 1033 from the Tax Account to the persons, in the amounts, and for the purposes stated in the report.

5. Review Bookkeeper's Report, authorize payment of bills and approve Investment Report. The President recognized Ms. Kay, who reviewed the Bookkeeper's Report, the Investment Report, and the Deposit Collateral Report, copies of which are attached hereto as *Exhibit D*.

Director Whitaker stated that the amount of check no. 1099 should be \$1,425.00. Ms. Kay stated that she would send a revised check for the Board's execution.

The President discussed the Actual vs. Budget report and stated the wastewater collection line item seems high. Ms. Kay stated that she would verify the amount.

Upon motion by Director Jamison, seconded by Director Mielke, after full discussion and the question being put to the Board, the Board voted unanimously to accept the Bookkeeper's Report and to authorize payment of check numbers 1085 through 1102 from the Operating Account to the persons, in the amounts, and for the purposes stated therein.

- 6. Review Operations Report and authorize District maintenance and termination of delinquent account. The President recognized Mr. Jenkins, who reviewed the Operations Report for January 2022, a copy of which is attached as *Exhibit E.* He reported an 84.6% accountability for the period December 28, 2021 through January 26, 2022. Discussion ensued regarding accountability.
- Mr. Jenkins reviewed back charge invoices from a City of Houston job on Atascocita Shores Dr., copies of which are attached to the Operator's Report. He asked if the Board would like to keep the charges on builder damages, or write-off the charges. Ms. Ellison stated that the District hired an attorney regarding this matter and that she would reach out to the attorney.
- Mr. Jenkins reviewed the Executive Summary and the Major Maintenance Summary for January.
- Mr. Jenkins reviewed delinquencies. He reported that 88 letters were mailed, 35 delinquent tags were hung, and 13 accounts were disconnected for non-payment.
- Mr. Jenkins discussed a sewer stoppage at 7903 Pine Green. He suggested that the Board consider televising the line.
- Mr. Jenkins stated that the commercial meters in the District were tested. He stated that three meters need to be replaced, three need to be repaired and the other three are working satisfactorily. He stated that the total cost to replace the nine commercial meters with smart meters is \$63,470.00.

Upon motion by Director House, seconded by Director Mielke, after full discussion and the question being put to the Board, the Board voted unanimously to approve the Operations Report, to approve termination of the delinquent accounts in accordance with the terms of the District's

Rate Order, televise the Pine Green sewer line and approve the purchase and installation of nine commercial smart meters at a cost of \$63,470.00.

- 7. Review Engineer's Report, authorize necessary capital projects and authorize capacity commitments. The President recognized Mr. Bailey, who presented to and reviewed with the Board the Engineer's Report, a copy of which is attached hereto as *Exhibit F*.
- Mr. Bailey updated the Board on the District's annual tank evaluations. He stated that BGE should begin to perform the 2022 tank inspections in the spring or summer.
- Mr. Bailey reported on the Waterline Replacement, Phase 2. He stated that the contractor, Android Construction Services, LLC, is finishing the installation of the water lines and switchovers of the service connections, along with site restoration in completed areas. He stated there is no pay estimate this month, but that there is a request for a change order for additional two-inch service connections and the tie-in to the existing six-inch meter in vault serving the Pro Shop and club house. He presented and recommended approval of Change Order No. 4 in the amount of \$30,024.13. Discussion ensued.
- Mr. Bailey reported on the Waterline Replacement, Phase 3 and stated that BGE has resubmitted revised construction plans to the City of Houston for final approval. He requested the Board's authorization to advertise for bids pending final approval. He estimated the Phase 3 construction cost to be approximately \$2,350,000. Discussion ensued regarding managing the construction. The Board decided to defer action on this item.
- Mr. Bailey stated that the contractor for the Rehabilitation of Lift Station Nos. 2 and 3, T. Gray Utility & Rehab, is finishing work at Lift Station No. 2. He presented and recommended Pay Estimate No. 3 in the amount of \$34,120.13.
- Mr. Bailey reported on the rehabilitation of the Water Plant facilities and stated that the contractor, D&M Tank, LLC, is substantially complete with work on the project and noted that the final inspection was held last week. He presented and recommended payment of Pay Estimate No. 4 in the amount of \$56,745.00 to D&M Tank, LLC.
- Mr. Bailey discussed the Lift Station No. 1 driveway. He stated that Texas Department of Transportation ("TxDOT") has set temporary pavement along FM 1960 in front of the lift station at a location and elevation that makes the driveway into the facility very steep. He noted that this hinders the ability of Inframark and its contractors to access the facility and is a safety issue. He stated that Inframark is setting up a site meeting with TxDOT representatives to discuss the situation. He noted that BGE is also working on the design of the site pavement improvements on the lift station property, which will include improvements to the area to the east of the existing lift station fence. He stated that BGE will coordinate with TxDOT regarding the installation of a new driveway to the east of the existing one. Mr. Jenkins discussed the actions being taken by Inframark to obtain better access to the lift station.
- Mr. Bailey discussed the drainage on Kings River Road. He stated that BGE has addressed review comments from Harris County and has submitted for final approval. He stated that the project scope consists of lowering of the roadside ditch on the south side of Kings River Road, which will help facilitate drainage in the areas behind the houses on the east side of Kings Crown Ct.
 - Mr. Bailey discussed the Point Holes 8 and 9 Drainage Improvements. He stated that the

contractor, Compact TX Contracting, Inc., continues to work on the project and they expect to be finished next week. He stated that three additional trees were cut down on Point Hole 8 and that BGE would get a price from the contractor to haul away the debris. It was the consensus of the Board to authorize Mr. Bailey to negotiate a price from the contractor to haul away the debris in an amount not to exceed \$15,000.

Mr. Bailey reported that the Atascocita Joint Operations Board ("AJOB") met on Tuesday, February 15, and stated that an updated Capital Improvements Plan was presented for approval.

Mr. Bailey reported on development plan reviews, and stated that BGE has received and reviewed plans for a proposed buildout for a Heartland Dental in the retail center of 6500 FM 1960 F

Mr. Bailey reported on capacity commitments and stated that BGE received a capacity commitment request for 17,136 gallons per day of water and wastewater for a proposed 144 unit apartment development at 20001 Atascocita Shores Drive. He noted that this is a tract on the west side of Atascocita Shores, between the new convenience store and the drainage channel. He stated that the District has the capacity to serve the proposed development, and upon approval, BGE will draft a capacity commitment letter for execution. The Board discussed requiring the apartment developer to separate wastewater from food preparation areas from other wastewater and to install a grease trap. Mr. Bailey stated that the commitment letter will be revised to include that requirement.

Upon motion by Director Mielke, seconded by Director House, after full discussion and the question being put to the Board, the Board voted unanimously to: (1) approve the Engineer's Report; (2) approve Change Order No. 4 to Android Construction Services, LLC in the amount of \$30,024.13, for the Waterline Replacement, Phase 2; (3) approve Pay Estimate No. 3 to T. Gray Utility & Rehab in the amount of \$34,120.13 for the Rehabilitation of Lift Station Nos. 2 and 3; (4) approve Pay Estimate No. 4 to D&M Tank, LLC in the amount of \$56,745.00 for the Water Plant 1 and 2 Rehabilitation; (5) approve the capacity commitment letter for the proposed apartment development on Atascocita Shores Drive, as revised; and (6) authorize Mr. Bailey to negotiate with Compact TX Contracting, Inc. to haul away the debris from Point Hole 8 at a cost not to exceed \$15,000.

8. Consider FM 1960 Widening issues, including amendment to Advance Funding Agreement. The President recognized Ms. Ellison, who presented to and reviewed with the Board a Quitclaim Deed with TxDOT and a letter cancelling the Utility Joint Use Acknowledgement Reimbursable Utility Adjustment arrangement with TxDOT, copies of which are attached hereto as *Exhibit G*. She said that before the District is reimbursed for its costs, TxDOT requires these items. She said the Quitclaim Deed conveys to TxDOT the District's rights in the easements and facilities now in the 1960 road right-of-way, which are no longer being used. She said the letter acknowledges that there will be no facilities jointly used by TxDOT and the District.

Ms. Ellison also asked the Board to approve Change Order No. 10 for the removal of trees in connection with the installation of the new water line on FM 1960. She said the District's share is approximately \$4,000 and it has been reviewed by the President and Mr. Bailey.

Upon motion by Director House, seconded by Director Mielke, after full discussion and the question being put to the Board, the Board voted unanimously to approve the Quitclaim Deed, the letter cancelling the Utility Joint Use Acknowledgement Reimbursable Utility Adjustment arrangement, and the Change Order.

- 9. Discuss and take action in connection with District communications and website. There was no report.
- 10. **Approve Order Calling Directors Election.** The President recognized Ms. Ellison, who presented to and reviewed with the Board the Order Calling Directors Election (the "Order"), a copy of which is attached hereto as *Exhibit H*. She stated that the Board needs to approve the Order in order to call the directors election for May 7, 2022. She noted that should the District have an election, it would be held at the Atascocita Lutheran Church.

Upon motion by Director Jamison, seconded by Director Mielke, after full discussion and the question being put to the Board, the Board voted unanimously to approve the Order, thereby calling the directors election for May 7, 2022.

- 11. **Report on AWBD conference.** The Board discussed the Winter AWBD conference.
- 12. **Discuss meeting location and time and take appropriate action.** It was the consensus of the Board to hold the next meeting at the Atascocita Waste Water Treatment Plant.

HERE BEING NO FURTHER BUSINESS TO COME BEFORE THE BOARD, the meeting was adjourned.

* *

The above and foregoing minutes were passed and approved by the Board of Directors on March 17, 2022.

President, Board of Directors

ATTEST:

(DISTRICT SEAD) CIPAL U.

132 HARRIS COUNTY MUNICIPAL UTILITY DISTRICT NO. 132 NOTICE

In accordance with Chapter 551, Texas Government Code, take notice that the Board of Directors of Harris County Municipal Utility District No. 132 will meet in regular session, open to the public, at Norton Rose Fulbright US LLP, 1301 McKinney, Suite 5100, Houston, Texas 77010, and by teleconference at 3:00 p.m. on **Thursday, February 17, 2022**. Directors, consultants, and the general public may participate in the meeting by attending the meeting at the location listed or dialing the following number: 1-346-248-7799, Meeting ID: 986 1325 9968. Meeting documents can be found at https://www.hcmud132.com/.

VIDEOCONFERENCE MEETING. You can join by computer or any smart device with the Zoom app. Join Zoom Meeting:

https://nortonrosefulbright.zoom.us/j/98613259968

At such meeting, the Board will consider and act on the following matters:

- 1. Board finding of existence of emergency or public necessity making the convening at one location of a quorum of the governmental body difficult or impossible and permitting a meeting by telephone pursuant to Section 551.125 of the Texas Open Meetings Act (variants of COVID 19);
- 2. Receive comments from the public (3 minutes maximum per person);
- 3. Approve minutes of meeting of January 20, 2022;
- 4. Approve Tax Assessor and Collector's Report and authorize payment of bills;
- 5. Approve Bookkeeper's Report, authorize payment of bills, review investment report and any necessary changes;
- 6. Approve Operations Report and authorize District maintenance and termination of delinquent accounts;
- 7. Approve Engineer's Report, authorize necessary capital projects, and authorize capacity commitments;
- 8. Consider FM 1960 Widening issues, including Quit Claim of Easements to TxDOT and Release of Utility Joint Use Agreement;
- 9. Discuss and take action in connection with District communications and website;
- 10. Approve Order Calling Directors Election;
- 11. Report on AWBD conference;
- 12. Other director and consultant reports;
- 13. Discuss meeting location and time and take appropriate action, and such other matters as may properly come before it.



If, during the course of the meeting covered by this Notice, the Board should determine that a closed or executive session of the Board should be held or is required in relation to any agenda item included in this Notice, then such closed or executive meeting or session, as authorized by the Texas Open Meetings Act, will be held by the Board at the date, hour, and place given in this Notice concerning any and all subjects for any and all purposes permitted by Sections 551.071-551.084 of the Texas Government Code and the Texas Open Meetings Act, including, but not limited to, Section 551.071 - for the purpose of a private consultation with the Board's attorney on any or all subjects or matters authorized by law.

Persons with disabilities who plan to attend this meeting and would like to request auxiliary aids or services are requested to contact the District's paralegal at (713) 651-5589 at least three business days prior to the meeting so that appropriate arrangements can be made.

DISTRITO DE LA UTILIDAD MUNICIPAL DEL CONDADO DE HARRIS NO. 132

AVISO

De acuerdo con el Capítulo 551 del Código de Gobierno de Texas, tome nota de que la Junta Directiva del Distrito de Servicios Públicos Municipales del Condado de Harris No. 132 se reunirá en sesión ordinaria, abierta al público, en Norton Rose Fulbright US LLP, 1301 McKinney, Suite 5100, Houston, Texas 77010, y por teleconferencia a las 3:00 p. m. el jueves, 17 de febrero de 2022. Los directores, consultores y el público en general pueden participar en la reunión asistiendo a la reunión en el lugar indicado o marcando el siguiente número: 1-346-248-7799, Identificación de la reunión: 986 1325 9968.

10. Adopta una orden para convocar una elección.

Hat sở HISCN HARRIS COUNTY 132

ĐỂ Ý

Theo Chương 551, Bộ luật Chính phủ Texas, hãy lưu ý rằng Hội đồng Quản trị của Khu Tiện ích Thành phố Quận Harris Số 132 sẽ họp phiên định kỳ, mở cửa cho công chúng, tại Norton Rose Fulbright US LLP, 1301 McKinney, Suite 5100, Houston, Texas 77010, và qua hội nghị từ xa lúc 3 giờ chiều vào thứ Năm, ngày 17 tháng 2 năm 2022. Các giám đốc, chuyên gia tư vấn và công chúng có thể tham gia cuộc họp bằng cách tham dự cuộc họp tại địa điểm được liệt kê hoặc quay số sau: 1-346-248-7799, Id cuộc họp: **986 1325 9968**.

10. Phê duyệt một lệnh gọi cho một cuộc bầu cử.

哈里斯縣政府實用地區132

注意

根据德克萨斯州政府法典第 551 章,请注意,哈里斯县市政公用事业区第 132 号董事会 将在 Norton Rose Fulbright US LLP, 1301 McKinney, Suite 5100 举行定期会议,向公众开放,德克萨斯州休斯顿 77010,下午 3:00 通过电话会议2022 年 2 月 17 日星期四。董事、顾问和公众可以通过在所列地点参加会议或拨打以下号码参加会议:1-346-248-7799,会议 ID:986 1325 9968。

10. 批准授權選舉的文件

CERTIFICATE OF POSTING NOTICE OF MEETING OF BOARD OF DIRECTORS

THE STATE OF TEXAS
COUNTY OF HARRIS
HARRIS COUNTY MUNICIPAL UTILITY DISTRICT NO. 132

000000

I hereby certify that on February 11 2022, I posted the Notice of Meeting of the Board of Directors of Harris County Municipal Utility District No. 132, a true copy of which is attached hereto, in a glass enclosed bulletin board located on the grounds of the District's water plant at 8502 Rebawood, Humble, Texas, within said political subdivision, as required by law.

EXECUTED this _// day of February, 2022.

Wen duttely

Maher, Jane

From: Russell Lambert <russ@texasnetwork.com>

Sent: Friday, February 11, 2022 11:50 AM

To: Maher, Jane

Cc: The Texas Network

Subject: RE: HCMUD No. 132 February Posting

Posted

https://www.hcmud132.com/meetings/index.html

From: Maher, Jane <jane.maher@nortonrosefulbright.com>

Sent: Thursday, February 10, 2022 3:46 PM **To:** Russell Lambert <russ@texasnetwork.com>

Cc: The Texas Network <support@texasnetwork.com>

Subject: HCMUD No. 132 February Posting

Hi Russ,

Please post the attached agenda to the website and return the COP at your earliest convenience.

Thanks,

Jane Maher | Senior Paralegal Norton Rose Fulbright US LLP 1301 McKinney, Suite 5100, Houston, Texas 77010-3095, United States Tel +1 713 651 5589 | Fax +1 713 651 5246 jane.maher@nortonrosefulbright.com

NORTON ROSE FULBRIGHT

Law around the world nortonrosefulbright.com

CONFIDENTIALITY NOTICE: This email, including any attachments, is confidential and may be privileged. If you are not the intended recipient please notify the sender immediately, and please delete it; you should not copy it or use it for any purpose or disclose its contents to any other person. Norton Rose Fulbright entities reserve the right to monitor all email communications through their networks.

Norton Rose Fulbright Australia, Norton Rose Fulbright LLP, Norton Rose Fulbright Canada LLP, Norton Rose Fulbright South Africa Inc and Norton Rose Fulbright US LLP are separate legal entities and all of them are members of Norton Rose Fulbright Verein, a Swiss verein. Norton Rose Fulbright Verein helps coordinate the activities of the members but does not itself provide legal services to clients. Details of each entity, with certain regulatory information, are available at nortonrosefulbright.com.

HARRIS COUNTY M.U.D. #132 TAX ASSESSOR/COLLECTOR'S REPORT

1/31/2022

Taxes Receivable: 8/31/2021 \$ 54,782.03 Reserve for Uncollectables (33,263.01) Adjustments <u>144.09</u> \$ <u>21,663.11</u> Original 2021 Tax Levy \$ 479,780.16 Adjustments 566,845.01 <u>87,064.85</u> Total Taxes Receivable \$ 588,508.12 Prior Years Taxes Collected \$ 3,320.29 2021 Taxes Collected (94.7%) _____537,103.25 540,423.54 Taxes Receivable at: 1/31/2022 \$ 48,084.58

bob leared interests

2021 Receivables:

Debt Service

Maintenance

11111 Katy Freeway, Suite 725 Phone: (713) 932-9011 Houston, Texas 77079-2197 Fax: (713) 932-1150

29,741.76

		Month of 1/2022	Fiscal to Date 6/01/2021 - 1/31/2022
Beginning Cash Balance	\$	245,891.15	66,315.73
Receipts:			
Current & Prior Years Taxes Penalty & Interest Additional Collection Penalty Stale Dated Checks		273,278.33 48.62 35.04	533,458.24 1,134.97 1,105.53 860.20
Overpayments NSF Fee Collected		489.58 30.00	2,746.17 30.00
Funds Pending Certification Refund - due to adjustments Rendition Penalty Refund Rendition Penalty	_	1,128.19 24.77 9.06	4.49- 10,013.39 87.82 9.06
TOTAL RECEIPTS	\$	275,043.59	549,440.89
Disbursements:			
Atty's Fees, Delq. collection CAD Quarterly Assessment Publications, Legal Notice Refund - due to adjustments Refund - due to overpayments Tax A/C Bond Premium Transfer to General Fund Stale Checks that Cleared Tax Assessor/Collector Fee Bank Charge Rendition Penalty CAD Portion Postage Additional Services - BLI Records Maintenance Copies Envelopes - May Del Stmts Check Cost Delinquent Report Assistance Positive Pay		136.73 72.20 1,919.37 220,000.00 35.20 2,233.10 88.40 497.04 30.00 128.63	1,101.95 3,114.00 850.90 10,048.55 1,932.18 400.00 280,000.00 35.20 17,951.25 450.97 7.24 2,687.76 325.00 90.00 330.15 51.60 100.80 310.00 200.00
TOTAL DISBURSEMENTS	(\$	225,165.67)	(319,987.55)
CASH BALANCE AT: 1/31/2022	\$_	295,769.07	295,769.07

Additional disbursements for the month January, 2022

Check@	Payee	Description	Amount
	Evans Duane	Stale Checks that Cleared	35.20
TOTAL DISBU	RSEMENTS		\$ 35.20
Cash Balanc	e at 1/31/2022		\$ 295,769.07

Disbursements for month of February, 2022

Check@	Payee	Description		Amount
	W/T to General Fund 2/16/22	Transfer to General Fund	\$	190,000.00
1019	PBFCM	Atty's Fees, Delq. collection		211.75
1020	WF Lake Houston LLC	Refund - due to adjustments		587.53
1021	Stone Living Trust	Refund - due to adjustments		33.20
1022	Westhoff Mary A	Refund - due to adjustments		178.00
1023	Oneill Steve & Deitra F	Refund - due to adjustments		33.20
1024	Thomas Terry & Beverly Sue	Refund - due to adjustments		33.20
1025	Soto Juan	Refund - due to adjustments		85.57
1026	Sowell Cheryl A	Refund - due to adjustments		68.40
1027	99 Cents Only Stores Texas Inc	Refund - due to adjustments		12.20
1028	Cold Stone Creamery	Refund - due to adjustments		99.81
1029	Appliance Warehouse of America	Refund - due to adjustments		3.42
1030	Gelco Fleet Trust	Refund - due to adjustments		2.72
1031	Mathews Holdings Southwest	Refund - due to overpayments		5.45
1032	OSN Texas LLC	Refund - due to overpayments		6.25
1033	Bob Leared	Tax Assessor/Collector Fee		3,084.96
TOTAL DIS	BURSEMENTS		\$	194,445.66
Remaining	Cash Balance		\$_	101,323.41

AllegianceBank

HISTORICAL COLLECTIONS DATA

Year	Collections Month Of 1/2022	Adjustments To Collections 1/2022	Total Tax Collections at 1/31/2022	Total Taxes Receivable at 1/31/2022	Collection Percentage
2021 2020 2019 2018 2017 2016 2015 2014 20113 2012 2010 2009 2008 2007 2000 2000 2000 2000 2000 2000	274,197.30 154.15 13.38 13.38 14.02 14.29	186.97- 758.67- 91.80- 42.99- 47.76-	537,103.25 565,526.66 559,363.61 531,287.90 566,403.68 567,747.06 577,145.44 596,220.43 592,701.33 698,937.26 987,519.33 1,454,093.59 1,522,906.66 1,474,164.14 1,439,191.03 1,280,418.91 1,774,756.21 2,007,456.15 1,898,821.26 1,765,848.46 1,702,889.94 1,606,559.30 1,508,261.67 1,418,394.68 1,439,047.38 1,404,559.60 1,351,231.35 1,272,691.77 1,190,627.58 1,118,809.31 1,064,724.10 1,010,235.99 1,038,281.57 1,084,794.90 1,157,367.54 1,084,794.90 1,157,367.54 1,158,289.16 970,629.19	29,741.76 3,005.88 2,775.20 1,230.15 909.81 635.05 491.64 337.11 328.81 281.88 566.48 862.60 812.42 794.53 619.95 618.59 688.28 164.64 786.24 170.52 176.40 191.10 199.19 202.86 211.83 219.32 223.73 214.91 212.39 211.68 199.63	94.753 99.471 99.506 99.769 99.840 99.888 99.915 99.943 99.945 99.946 99.947 99.946 99.957 99.952 99.959 99.959 99.988 99.988 99.988 99.988 99.988 99.988 99.983 99.983 99.983 99.981 100.000 100.000 100.000 100.000
	(Percentage o	of collections same	period last year	95.520)

HISTORICAL TAX DATA

Year	Taxable Value	SR/CR	Tax Rate	Adjustments	Reserve for Uncollectibles	Adjusted Levy
2021	682,945,799	05 / 05	.083000	87,064.85	10.60	566,845.01
2020 2019	646,071,943	17 / 17 29 / 29	.088000	76,209.53 71,349.56	10.62	568,532.54
2019	624,598,865 591,690,143	40 / 40	.090000	36,148.39	3.24	562,138.81
2016	601,734,508	51 / 51	.094300	21,537.64	122.08	532,518.05 567,313.49
2017	591,750,572	49 / 49	.096100	23,871.57	290.31	568,382.11
2015	564,425,627	73 / 73	.102400	50,423.60	334.65	577,637.08
2013	523,529,946	84 / 84	.114000	68,355.55	266.62	596,557.54
2013	474,682,503	63 / 63	.125000	44,328.86	324.17	593,030.14
2012	451,286,318	56 / 56	.155000	40,300.52	274.77	699,219.14
2011	449,659,888	78 / 78	.220000	131,465.45	1,166.21	988,085.81
2010	434,510,941	01/56	.335000	114,475.12	655.83	1,454,956.19
2009	454,980,097	01/51	.335000	132,656.05	464.49	1,523,719.08
2008	440,463,925	02/67	.335000	165,583.65	595.67	1,474,958.67
2007	411,626,399	01/10	.350000	137,381.75	882.02	1,439,810.98
2006	366,374,335	01/82	.350000	186,042.05	1,273.32	1,281,037.50
2005	386,345,294	01/73	.460000	149,733.52	1,744.16	1,775,444.49
2004	358,713,310	01/39	.560000	196,911.56	1,173.77	2,007,620.79
2003	339,570,610	04/35	.560000	257,924.17	1,987.94	1,899,607.50
2002	304,739,010	07/35	.580000	238,424.45	1,467.17	1,766,018.98
2001	284,211,440	16/39	.600000	137,823.36	2,202.30	1,703,066.34
2000	247,644,090	15 / 40	.650000	137,047.67	2,936.99	1,606,750.40
1999	223,008,520	11 / 34	.677500	157,458.98	2,457.95	1,508,460.86
1998	206,110,430	32 / 32	.690000	111,247.62	3,564.55	1,418,597.54
1997	199,883,920	00/00	.720520	68,339.32	944.39	1,439,259.21
1996	188,360,160	00/00	.746000	99,171.01	387.62	1,404,778.92
1995	177,642,980	00/00	.761000	66,551.99	408.58	1,351,455.08
1994	174,220,060	00/00	.731000	18,255.63	634.49	1,272,906.68
1993 1992	165,026,400 155,553,340	00 / 00 00 / 00	.722400 .720000	1,074.65 197.21	1,261.79 962.10	1,190,839.97 1,119,020.99
1992 1991	155,553,340	00 / 00	.679000	197.21	1,608.93	1,119,020.99
L991 L990	155,659,125	00 / 00	.650000	199.03	1,547.84	1,004,923.73
L989	159,958,894	16 / 16	.650000	498.61-	952.63	1,010,233.99
L988	155,029,730	18 / 18	.700000	620.55-	306.60	1,084,280.96
1987	155,113,920	00/00	.700000	953.33-	49.21	1,084,794.90
1986	165,338,220	00/00	.700000	755.55	17.21	1,157,367.54
L985	165,469,880	00/00	.700000			1,158,289.16
1984	138,661,313	00/00	.700000			970,629.19

TAX RATE COMPONENTS

Year	Debt Service Rate	Debt Service Levy	Maintenance Rate	Maintenance Levy
2021 2020			.083000	566,845.01 568,532.54
2019			.090000	562,138.81
2018			.090000	532,518.05
2017	.009100	54,746.04	.085200	512,567.45
2016	.009600	56,779.04	.086500	511,603.07
2015 2014	.015900	89,691.67	.086500	487,945.41
2014	.027500 .030000	143,906.44 142,327.23	.086500 .095000	452,651.10 450,702.91
2013	.060000	270,665.49	.095000	428,553.65
2011	.125000	561,412.37	.095000	426,673.44
2010	.240000	1,042,356.66	.095000	412,599.53
2009	.240000	1,091,619.62	.095000	432,099.46
2008	.240000	1,056,686.79	.095000	418,271.88
2007 2006	.250000 .250000	1,028,436.39 915,026.77	.100000 .100000	411,374.59 366,010.73
2005	.360000	1,389,478.30	.100000	385,966.19
2004	.400000	1,434,014.82	.160000	573,605.97
2003	.400000	1,356,862.47	.160000	542,745.03
2002	.400000	1,217,944.17	.180000	548,074.81
2001	.510000 .610000	1,447,606.39	.090000 .040000	255,459.95
2000 1999	.637500	1,507,873.39 1,419,400.43	.040000	98,877.01 89,060.43
1998	.650000	1,336,360.02	.040000	82,237.52
1997	.680000	1,358,319.30	.040520	80,939.91
1996	.710000	1,336,987.94	.036000	67,790.98
1995	.727000	1,291,074.63	.034000	60,380.45
1994	.697000	1,213,701.75	.034000	59,204.93
1993 1992	.690000 .690000	1,137,430.20 1,072,395.08	.032400	53,409.77 46,625.91
1991	.649000	1,017,872.63	.030000	47,051.10
1990	.620000	963,609.76	.030000	46,626.23
1989	.620000	990,360.93	.030000	47,920.64
1988	.670000	1,037,811.82	.030000	46,469.14
1987 1986	.670000 .670000	1,038,303.74	.030000	46,491.16
1985	.670000	1,107,766.12 1,108,648.25	.030000	49,601.42 49,640.91
1984	.670000	929,030.84	.030000	41,598.35

Notes:

\$ 1128.19 - REPORTED AS TAXES COLLECTED ON PREVIOUS REPORTS.
TRANSFERRED TO REFUND OF ADJUSTMENTS DUE TO CAD
C/R #84,73,29,17,5. MULTIPLE ACCOUNTS
2014 47.76 TAX 4.77 RENDITION REFUNDED
2015 42.99 TAX 4.29 RENDITION REFUNDED
2019 91.80
2020 758.67
2021 186.97

- \$ 474.78 ONLINE OVERPAYMENT REFUND NOT ISSUED.

 TAXPAYER CAN REQUEST A REVERSAL FROM THEIR BANK/CARD COMPANY.

 0100-000-0060 365.13 9900-206-4617 8.95

 9900-201-4978 45.95 9900-234-3869 54.75
- \$ 3.10 REFUND TO BE ISSUED UPON TAXPAYER REQUEST. 0411-001-0030 3.00 9900-210-7071 .10
- \$ 35.20 REPORTED AS A STALE DATED CHECK #1666 ON 12/21 CLEARED. 9900-053-0351

Tax Exemptions:	2021	2020	2019
Homestead	.200	.200	.200
Over 65	40,000	40,000	40,000
Disabled	100,000	100,000	100,000

Last Bond Premium Paid:

Payee	Date of Check	Amount
McDonald & Wessendorff	12/14/2021	400.00
01/24/2022 - 01/24/2023		

Adjustment Summary:	2021	
10/2021	/ CORR 002	56,070.28
11/2021	/ CORR 003	23,281.88
12/2021	/ CORR 004	7,155.43
1/2022	/ CORR 005	557.26
TOTAL		87,064.85

HARRIS COUNTY M.U.D. #132 Homestead Payment Plans

		Tax	Last Payment	Last Payment	Balance
Account	no.	<u>Year</u>	Amount	<u>Date</u>	<u>Due</u>
*Total	Count 0				
(I) - BLI	Contract	(A) -	- Delinquent	Attorney	Contract

Standard Payment Plans

		Last	Last	
	Tax	Payment	Payment	Balance
Account no.	<u>Year</u>	<u>Amount</u>	<u>Date</u>	<u>Due</u>

*Total Count 0

HC 132 Value Split History

			HC 132 Value 5	,,,,,,,,,,,,,,,,,,,,,,,,,,,,,,,,,,,,,,,			
Year	Residential Value	% Change Year to Year	Commercial Value	% Change Year to Year	Ratio of Commerical Value	Tax Rate/\$100	Commercial Levy
2021	\$ 303,907,314	9%	\$ 379,038,485	2%	56%	0.083	\$ 314,602
2020	\$ 278,642,240	2%	\$ 370,757,542	2%	57%	0.088	\$ 326,267
2019	\$ 272,048,076	10%	\$ 363,833,631	4%	57%	0.09	\$ 327,450
2018		-6%	\$ 349,444,877	2%	58%	0.09	\$ 314,500
2017	\$ 265,187,781	2%	\$ 342,841,206	1%	56%	0.0943	\$ 323,299
2016	\$ 261,128,930	5%	\$ 340,026,078	8%	57%	0.0961	\$ 326,765
2015	\$ 248,001,799	10%	\$315,364,908	3%	56%		\$ 322,934
2014		8%	\$ 304,980,186	12%	57%	0.114	 347,677
2013	\$ 208,577,882	3%	\$271,340,410	9%	57%	0.125	339,176
2012	\$ 202,763,745	-2%	\$ 249,977,485	3%	55%	0.155	\$ 387,465
2011	\$ 206,501,526	1%	\$ 243,600,352	6%	54%	0.22	\$ 535,921
2010	\$ 205,457,098	-2%	\$ 229,222,000	-8%	53%	0.335	767,894
2009	\$ 209,231,474	-2%	\$ 249,504,530	9%	54%	0.335	835,840
2008	\$ 212,991,890	2%	\$ 229,323,590	14%	52%	0.335	768,234
2007	\$ 208,690,659	8%	\$ 202,029,097	19%	49%	0.35	 707,102
2006	\$ 193,507,284	-14%	\$ 170,196,143	6%	47%	0.35	595,687
2005	\$ 225,334,560	3%		15%	42%	0.46	 740,455
2004	\$ 218,519,020	7%	\$ 140,204,630	4%	39%	0.56	 785,146
2003	\$ 204,626,210	5%	\$134,953,980	24%	40%	0.56	 755,742
2002	\$ 195,545,520	3%	\$ 109,198,490	16%	36%	0.58	\$ 633,351
2001	\$ 189,672,850	12%	\$ 94,543,590	20%	33%	0.6	\$ 567,262
2000	\$ 168,641,660	9%	\$ 79,007,430	15%	32%	0.65	\$ 513,548
1999	\$ 154,453,500	5%	\$ 68,560,020	16%	31%	0.6775	 464,494
1998	\$ 147,046,220		\$ 59,069,210		29%	0.69	\$ 407,578



Myrtle Cruz, Inc.

3401 Louisiana St, STE 400 .Houston, Tx 77002-9552 . (713)759-1368 . fax 759-1264 . email first_last@mcruz.com

Cash Report for Meeting of February 17th, 2022 GENERAL OPERATING FUND (1620P): BBVA BANK XXX3314 (: Previous cash balance, January 20th, 2022 28,859.68	HARRIS CO. MUD # 132									
Previous cash balance, January 20th, 2022 28,859.68 plus: 01/07 City of Houston SPA Oct	Cash Report for Meeting of February 17th, 2022									
Description 146,207.46 146,207.46 146,207.46 170,000.000 170,000.000 170,000.0	GENERAL OPERATING FUND (1620P) : BBVA BANK XXX3314 (:									
Total Deposits: 146,207.46 less: 02/17 trf to OR Central										
Total Deposits: 146,207.46 less: 02/17 trf to OR Central	plus: 01/07 City of Houston SPA Oct	146,207.46								
### Pervious cash balance 28,859.68 1 receipts 146,207.46 other disbursements 170,000.00 5,067.14 #### DEPOSIT INVESTMENTS: Austin Capital Bank; close 1/6/2021 due 1/6/2022 @ .30% 0.00 previous balance 240,000.00 money market savings 240,720.00 money market savings 240,720.00 money market savings 240,720.00 wallis State Bank; 3/8/21 due 3/8/22 @ .25% 240,000.00 241,564.66 Veritex Bank; 8/20/2021 due 8/20/2022 @ .30% 241,564.66 Veritex Bank; 8/20/2021 due 8/20/2022 @ .30% 244,673.62 Spirit of Texas; 8/22/21 due 8/22/2022 @ .25% 244,673.62 Spirit of Texas; 8/22/21 due 8/22/2022 @ .25% 244,673.62 Spirit of Texas; 8/22/21 due 8/22/2022 @ .25% 244,673.62 244	Total Deposits :	146,207.46								
### Pervious cash balance 28,859.68 1 receipts 146,207.46 other disbursements 170,000.00 5,067.14 #### DEPOSIT INVESTMENTS: Austin Capital Bank; close 1/6/2021 due 1/6/2022 @ .30% 0.00 previous balance 240,000.00 money market savings 240,720.00 money market savings 240,720.00 money market savings 240,720.00 wallis State Bank; 3/8/21 due 3/8/22 @ .25% 240,000.00 241,564.66 Veritex Bank; 8/20/2021 due 8/20/2022 @ .30% 241,564.66 Veritex Bank; 8/20/2021 due 8/20/2022 @ .30% 244,673.62 Spirit of Texas; 8/22/21 due 8/22/2022 @ .25% 244,673.62 Spirit of Texas; 8/22/21 due 8/22/2022 @ .25% 244,673.62 Spirit of Texas; 8/22/21 due 8/22/2022 @ .25% 244,673.62 244	less: 02/17 trf to OR Central	170,000.00								
Previous cash balance 1										
Austin Capital Bank; close 1/6/2021 due 1/6/2022 @ .30%	previous cash balance 28,859.68 1 receipts 146,207.46 other disbursements < 170,000.00 ending cash balance	} 5) >								
Wallis State Bank; 3/8/21 due 3/8/22 @ .25%	Austin Capital Bank: close 1/6/2021 due 1/6/2022 @ .30%	0.00								
DEMAND DEPOSIT INVESTMENTS: Logic (Texstar); xxxxxxx2001	Wallis State Bank; 3/8/21 due 3/8/22 @ .25%	244,673.62 244,587.16 240,000.00 240,841.11								
1/25 maint tax 220,000.00 close Austin Cap 240,720.00 PNC Bank; 4943365943	DEMAND DEPOSIT INVESTMENTS:	F F72 FF6 26								
previous investments deposits deposits interest ending investments GENERAL OPERATING FUNDS AVAILABLE February 17th, 2022 7,088,882.66 220,000.00 3,132.36 7,312,015.02	1/25 maint tax 220,000.00 close Austin Cap 240,720.00 PNC Bank; 4943365943									
GENERAL OPERATING FUNDS AVAILABLE February 17th, 2022 \$7,317,082.16	previous investments 7,088,882.60 deposits 220,000.00 interest 3,132.30	5) 5								
	GENERAL OPERATING FUNDS AVAILABLE February 17th, 2022	\$7,317,082.16								

HARRIS CO. MUD # 132

Cash Report for Meeting of February 17th, 2022 Page: 2

GENERAL OPERATING FUND (1620R) : CENTRAL BANK 6009166

Previous cash balance, January 20th, 2022	299,143.00
plus: 1150: water & sewer revenue. plus: 2161: customer meter deposits. plus: 4202: inspection fees. plus: 4300: reg wtr auth revenue. plus: 4330: penalties & interest-svc accts. plus: 12/31 interest. plus: plus: 01/05 insp. plus: plus: 02/01 Hc153 LS ck 10185. plus: plus: 02/17 trf frm PNC OP act. plus:	2,396.14 70,670.49
Total Deposits:	262 420 64
less: 01/03 dep ret. less: 01/18 dep ret. less: 01/21 dep ret. less: 01/21 dep ret. less: 01/21 dep ret. less: 01/31 serv chrg.	135.07 476.50 15.00 201.00 128.37 43.25 15.00
less checks completed at or after last meeting: 1048 West Harris County Regional Water Authority; 12/1-12/31 1082 Hudson Energy; holding	91,925.25 0.00 0.00 0.00
Beginning cash balance, February 17th, 2022	568,633.20
less checks to be presented at this meeting: 1085 Tim Stine; 01/20,01/18 Director fees/exp	277.05
1086 Don House; 01/20 Director fees/exp	138.52
1086 Don House; 01/20 Director fees/exp	138.52
1088 Gregg Mielke; 01/20 Director fees/exp	138.52
1089 Darrell Jamison; 01/20,AWBD Director fees/exp	1,212.06
1090 Norton Rose Fulbright; inv 9495336253 Jan legal	11,477.44
1091 Myrtle Cruz Inc; Jan bookkeeping/exp	2,307.24
1092 Inframark LLC; inv 73422 Jan 2022 Operations	14,504.52
1093 Inframark LLC; inv 1135860/1135859 TXDot/billing OP	90,678.67

HARRIS CO. MUD # 132

Cash Report for Meeting of				
	r&m sewer r&m water r&m water r&m water plant inspections laboratory expenses chemicals wp AMR meter repl 5/90/526/530/32/33/35 1220539 gen eng 1220290 ls2/3reha 1220285 wp1/2reha 1220526 FM1960wssBS 1220530 wtrlnrpl2 1220533 wtrlnrpl3 1220535 KingsDrng 1220532 Topo/drng 1220723 LS1 site		1/21	43,468.11
1095 Atascocita Joint 6201 6201	t Operations Board; I schedule B cost schedule C cost	-eb Sch B&C 21,374.63 17.383.12		
1096 Stuckey's LLC; 1 1097 D&M Tank LLC; Pa 1098 T.Gray Utility&F 1099 Chris Roberson; 6335 6335	inv 2974 r&mayEst 4 WP 1&2 rehab Rehab CoLLC; PayEst damage reimb repair & maint-gener repair & maint-gener	1,425.00 225.00		1,037.00 56,745.00 34,120.13 1,884.00
1100 Hudson Energy; ! 1101 CenterPoint Ener 1102 West Harris Cour	5 acts rgy; 5 loc nty Regional Water A	uthority;	bill	
01/03-01/31	revious cash balance 11 receipts 18 current checks other disbursements ending cash balance	< <	299,143.00 362,429.64 296,884.53 > 92,939.44 >	271,748.67
GENERAL OPERATING FUNDS	S AVAILABLE February	17th, 2022		\$271,748.67

Operating Budget for Fiscal Year Ending 5/31/2022 Comparison as of 02/17/2022 Recap of Revenues and Expenditures

February 17, 2022 report

January 2022

	Ja	nuary 2022		8 months				
	Cur	rent Period	T	Annual	Fiscal	Year-to-Date		
REVENUES	Actual	Budget	Variance	Budget	Actual	Budget	Variance	
REVEROES	Aotuai	Daaget	varianoo	Daagot	,,,,,,,,,,,,,,,,,,,,,,,,,,,,,,,,,,,,,,,			
Operating Revenue	553,158.12	526,500	26,658	4,836,300	3,320,384.64	3,235,000	85,385	
Water Revenue	53,726.84	50,000	3,727	700,000	438,165.19	505,000	(66,835)	
Sewer Revenue	52,733.09	55,000	(2,267)	660,000	429,876.27	440,000	(10,124)	
Surface Water Conversion	70,670.49	74,000	(3,330)	1,051,300	683,561.90	782,000	(98,438)	
Shared LS(#1)	4,264.46	6,500	(2,236)	78,000	74,334.23	52,000	22,334	
Penalty & Interest	5,555.78	6,000	(444)	72,000	50,445.66	48,000	2,446	
Maintenance Taxes	220,000.00	195,000	25,000	510,000	280,000.00	245,000	35,000	
Strategic Partnership Rev	146,207.46	140,000	6,207	1,765,000	1,363,756.49	1,163,000	200,756	
Miscellaneous	0.00	0	0	0	244.90	0	245	
Non-Operating Revenue	5,918.15	4,500	1,418	54,000	157,107.14	36,000	121,107	
Taps & Inspections	2,781.14	2,500	281	30,000	150,068.19	20,000	130,068	
Interest Income	3,137.01	2,000	1,137	24,000	7,038.95	16,000	(8,961)	
Miscellaneous	0.00	0	0	0	0.00	0	0	
TOTAL REVENUES	559,076.27	531,000	28,076	4,890,300	3,477,491.78	3,271,000	206,492	
	Cur	Fiscal Year-to-Date						
EVENDITUEE	i i	rent Period	Variance	Annual	Actual	Budget	Variance	
EXPENDITURES	Actual	Budget	Variance	Budget	Actual	buuget	Variance	
Operating	257,041.16	256,243	(798)	3,233,739	2,145,990.76	2,210,231	64,240	
District Management	1,904.67	1,260	(645)	55,183	56,967.53	46,867	(10,101)	
District Consultants	28,413.38	25,935	(2,478)	330,720	236,745.28	227,980	(8,765)	
District Operations	226,723.11	229,048	2,325	2,847,836	1,852,277.95	1,935,384	83,106	
Non-Operating	131,783.62	53,500	(78,284)	2,910,500	1,851,967.77	2,145,500	293,532	
TOTAL EXPENDITURES	388,824.78	309,743	(79,082)	6,144,239	3,997,958.53	4,355,731	357,772	
SURPLUS OR (DEFICIT)	170,251.49	221,257	(51,006)	(1,253,939)	(520,466.75)	(1,084,731)	564,264	
Net Operating Income	296,116.96	270,257	25,860	1,602,561	1,174,393.88	1,024,769	149,625	
Net Non-Operating Income	(125,865.47)	(49,000)	(76,865)	(2,856,500)	(1,694,860.63)	(2,109,500)	414,639	
		C	indicates an unfa	vorable variance				
Beginning Balance	7,416,885.34				8,099,504.63			
Net Surplus or (Deficit)	170,251.49				(520,466.75)			
Deposits Received	1,694.00				15,263.55			
Deposits Refunded	0.00				(5,470.60)			
Ending Balance	7,588,830.83			-	7,588,830.83			
Eliding balance	7,300,030.03	0.00			7,000,000.00			
Cash Report Balance	7,588,830.83							
Customer Deposits	204,700.54					271,748.67	OR	
Operating Reserve	2,000,000.00					7,317,082.16		
Capital Projects Reserve	4,000,000.00				•	7,588,830.83		
Debt Service Reserve	0.00					, ,		
Net Funds Available	1,384,130.29							

Operating Budget for Fiscal Year Ending 5/31/2022 Comparison as of 02/17/2022 Breakout of Expenditures

						8 months	
	Cu	rrent Period		Annual		Fiscal `	Year-to-Dat∈
	Actual	Budget	Variance	Budget	Actual	Budget	Variance
EXPENDITURES							
DISTRICT MANAGEMENT	1,904.67	1,260.00	(645)	55,183	56,967.53	46,867	(10,101)
Director Fees	1,350.00	1,500.00	150	13,350	9,450.00	9,300	(150)
Payroll Tax	-103.29	-240.00	(137)	503	906.53	(113)	(1,020)
Election Expense	0.00	0.00	0	3,000	0.00	0	0
Travel Expenses/Registration	657.96	0.00	(658)	650	4,412.00	0	(4,412)
Membership Dues	0.00	0.00	0	680	700.00	680	(20)
Insurance & Bonds	0.00	0.00	0	37,000	41,499.00	37,000	(4,499)
DISTRICT CONSULTANTS	28,413.38	25,935.00	(2,478)	330,720	236,745.28	227,980	(8,765)
Legal Fees	8,993.00	5,500.00	(3,493)	60,000	53,552.80	39,000	(14,553)
Auditing Fees	0.00	0.00	0	17,500	17,500.00	17,500	0
Engineering - General	6,405.36	7,000.00	595	92,000	56,836.81	64,000	7,163
Financial Advisor Fees	0.00	0.00	0	0	0.00	0	0
Accounting Fees	2,000.00	1,935.00	(65)	23,220	16,877.50	15,480	(1,398)
Operator	11,015.02	11,500.00	485	138,000	91,978.17	92,000.00	22
Operator Fees - General	11,015.02	11,500.00	485	138,000	91,978.17	92,000	22
Operator Fees - Special	0.00	0.00	0	0	0.00	0	0
DISTRICT OPERATIONS	226,723.11	229,048.00	2,325	2,847,836	1,852,277.95	1,935,384	83,106
Repairs and Maintenance	84,195.30	70,000.00	(14,195)	840,000	614,101.86	560,000	(54,102)
R&M - Water Plant	3,785.21	15,000.00	11,215	180,000	67,964.70	120,000	52,035
R&M - Water Distribution	30,213.94	25,000.00	(5,214)	300,000	351,794.22	200,000	(151,794)
R&M - Wastewater Collection	50,196.15	25,000.00	(25, 196)	300,000	194,342.94	200,000	5,657
R&M - Storm Water Collection	0.00	5,000.00	5,000	60,000	0.00	40,000	40,000
R&M - General	0.00	0.00	0	0	0.00	0	0
Atascocita Central Plant	38,757.75	38,698.00	(60)	396,886	208,673.07	242,084	33,411
Purchased Sewer Service "B"	21,374.63	21,360.00	(15)	256,330	170,997.04	170,880	(117)
Purchased Sewer Service "C"	17,383.12	17,338.00	(45)	208,056	138,544.08	138,704	160
Major Repairs / Adjustments	0.00	0.00	0	-67,500	-100,868.05	(67,500)	33,368
R&M - Shared Lift Stations **	0.00	2,500.00	2,500	30,000	40,599.18	20,000	(20,599)
Bulk Water Purchased	0.00	0.00	0	0	0.00	0	0
Laboratory Fees	441.10	500.00	59	6,000	5,082.46	4,000	(1,082)
Chemicals	4,620.95	3,000.00	(1,621)	36,000	33,923.94	24,000	(9,924)
Permits & Assessments	0.00	6,400.00	6,400	13,400	7,308.35	13,400	6,092
WHCRWA	91,925.25	87,500.00	(4,425)	1,274,500	777,940.50 67,680.72	905,000 78,900	127,060
Utilities Office Expense, Postage	0.00	9,700.00 4,000.00	9,700	118,300 51,000	32,795.50	34,000	11,219
District Communications	3,861.76 0.00	250.00	138 250	31,000	0.00	2,000	1,205 2,000
Drainage Channel Maint(Stuckey's)	1,037.00	6,500.00	5,463	78,000	51,478.37	52,000	522
Miscellaneous	1,884.00	0.00	(1,884)	70,000	12,694.00	02,000	(12,694)
	,				·		,
NON-OPERATING	131,783.62	53,500	(78,284)	2,910,500	1,851,968	2,145,500	466,515
Cost of Taps and Inspections	535.00	1,500.00	965	19,000	27,768.94	13,000	(14,769)
Major Projects	91,701.43	40,000.00	(51,701)	2,435,000	1,528,976.61	1,845,000	489,006
131-151 Interconnect	0.00	0.00	0	0	0.00	0	0
WP#2 HPT Addition	0.00	0.00	0	0	0.00 0.00	0	0
Waterline Replacement Ph. 1 Waterline Replacement Ph. 2	0.00 0.00	0.00	0	1,470,000	980,993.59	1,470,000	0
Waterline Replacement Ph. 3	0.00	0.00	0 0	550,000	0.00	1,470,000	489,006 0
Lift Station Nos. 2 & 3 Rehab	34,120.13	0.00	(34,120)	180,000	132,778.13	180,000	47,222
Water Plant Rehabilitation	56,745.00	40,000.00	(16,745)	120,000	204,930.00	80,000	(124,930)
FM 1960 Utility Relocation	0.00	0.00	(10,743)	120,000	209,070.79	00,000	(209,071)
Smart Meters	836.30	0.00	(836)	115,000	1,204.10	115,000	113,796
Weir & Slope Rebuild	0.00	0.00	(030)	110,000	1,201110	110,000	113,770
Engineering on Major Projects	39,547.19	12,000.00	(27,547)	456,500	295,222.22	287,500	(7,722)
WP#2 HPT Addition	0.00	0.00	0	0	0.00	0	0
Waterline Replacement Ph. 2	4,757.83	0.00	(4,758)	60,000	60,357.83	60,000	(358)
Waterline Replacement Ph. 3	6,360.00	6,000.00	(360)	127,000	51,920.46	87,000	35,080
Waterline Replacement Ph. 4	0.00	0.00	o	120,000	0.00	0	0
Lift Station Nos. 2 & 3 Rehab	3,816.14	0.00	(3,816)	7,500	15,431.14	7,500	(7,931)
Water Plant Rehabilitation	6,936.18	5,000.00	(1,936)	30,000	38,270.39	25,000	(13,270)
FM 1960 Utility Relocation	4,568.75	0.00	(4,569)	100,000	90,205.90	85,000	(5,206)
Legal-FM 1960 Utility Reloc	2,484.44	1,000.00	(1,484)	12,000	2,914.44	22,000	19,086
RRA/ERA AWIA S/B 0.00	0.00	0.00	0	0	0.00	1,000	1,000
Kings River Dr Drainage Impr	10,623.85	0.00	(10,624)	0	36,122.06	0	(36,122)
TOTAL EXPENDITURES	388,824.78	309,743.00	(79,082)	6,144,239	3,997,958.53	4,355,731	530,755

HARRIS COUNTY M.U.D. # 132 Total Actuals for year end 5/31/2022 Recap of Revenues and Expenditures

REVENUES	Actuals June	Actuals July	Actuals August	Actuals September	Actuals October	Actuals November	Actuals December	Actuals January	Actuals February	Actuals March	Actuals April	Forecast Mav	Total Actuals
Operating Revenue	376,678	387,134	351,616	464,634	392,289	370,462	424,414	553,158	0	0	. 0	´ 0	3,320,385
Water Revenue	32,113	57,632	40,321	79,758	57,866	44,873	71,875	53,727					438,165
Sewer Revenue	49,907	55,099	50,908	59,063	53.904	55,911	52,351	52,733					429,876
Surface Water Conversion	71,499	87.618	81,956	121,955	96,709	83,551	69,604	70,670					683,562
Shared Lift Station (#1)	6,307	21,905	6,086	0	17,862	10,161	7.749	4,264					74,334
Penalty & Interest	5,105	5,106	6,752	6.420	7.180	6.845	7,481	5,556					50,446
Maintenance Taxes	0,100	10,000	0,702	5,000	0	15,000	30,000	220,000					280,000
Strategic Partnership Rev	211,645	149,631	165,594	192,437	158,767	154,121	185,353	146,207					1,363,756
Miscellaneous	102	143	0	0	0	0	0	0					245
Non-Operating Revenue	2,820	4,256	2,883	4,969	70,961	3,012	62,287	5,918	0	0	0	0	157,107
Taps & Inspections	2,406	2,385	2,245	4,525	70,782	2,835	62,108	2,781	•	-			150,068
Interest Income	415	1,870.39	638	444	179	177	179	3,137					7,039
Miscellaneous	0	0	0	0	0	0	0	0					0
· · · · · · · · · · · · · · · · · · ·													
TOTAL REVENUES	379,498	391,390	354,499	469,603	463,250	373,474	486,702	559,076	0	0	0	0	3,477,492
TOTAL EXPENDITURES	511,453	533,946	281,860	907,512	576,142	333,585	464,635	388,825	0	0	0	0	3,997,959
101/th E/H EHDHOLLE	011,100	000,0.0	201,000	33.,3.=		,	,						
Beginning Balance	8.099.505	7.969,427	7,827,820	7,901,549	7,464,527	7,351,758	7,393,777	7,416,885	7,588,831	7,588,831	7,588,831	7,588,831	8,099,505
SURPLUS OR (DEFICIT)	(131,954)	(142,557)	72,639	(437,909)	(112,893)	39,889	22,067	170,251	0	0	0	0	(520,467)
Deposits Received	2,352	1,480	1,090	2,032	2,050	3,125	1,442	1,694	_				15,264
•	-475	-530	1,080	-1.145	-1,926	-995	-400	1,004					-5,471
Deposits Refunded								<u> </u>	7,588,831	7,588,831	7,588,831	7,588,831	7,588,831
Ending Cash Report Balance	7,969,427	7,827,820	7,901,549	7,464,527	7,351,758	7,393,777	7,416,885	7,588,831	7,500,031	7,300,031	7,300,031	7,500,051	7,500,051
Cook Bonort Bolongo	7,969,427	7,827,820	7,901,549	7,464,527	7,351,758	7,393,777	7,416,885	7,588,831	7.588,831	7,588,831	7,588,831	7,588,831	7,588,831
Cash Report Balance						204,701	204,701	204,701	7,000,000	1,000,001	7,000,001	1,000,001	1,637,604
Customer Deposits On File	204,701	204,701	204,701	204,701	204,701	•	•	•					16,000,000
Operating Reserve	2,000,000	2,000,000	2,000,000	2,000,000	2,000,000	2,000,000	2,000,000	2,000,000					
Capital Projects Reserve	4,000,000	4,000,000	4,000,000	4,000,000	4,000,000	4,000,000	4,000,000	4,000,000	_	_	_	^	32,000,000
Debt Service Reserve	0	0	0	0_	0	0_	0	0	0	0	0	0	0
Net Funds Available	1,764,727	1,623,120	1,696,849	1,259,826	1,147,057	1,189,077	1,212,185	1,384,130	7,588,831	7,588,831	7,588,831	7,588,831	-42,048,773

	Actuals	Actuals	Actuals	Actuals	Actuals	Actuals	Actuals	Actuals	Actuals	Actuals	Actuals	Forecast	Total
EXPENDITURES	June	July	August	September	October	November	December	January	February	March	April	May	Actuals
DISTRICT MANAGEMENT	4,506	3,115	970	1,118	42,892	831	1,631	1,905	0	0	0	00	56,968
Director Fees	2,100	1,500	1,050	900	750 (57)	900 (69)	900 321	1,350 (103)					9,450 907
Payroll Tax Election Expense	367 0	(115) 0	(80) 0	643 0	(57) 0	(69)	321	(103)					0
Travel Expenses/Registration	2,039	1,730	0	(425)	0	Ö	410	658					4,412
Membership Dues	0	0	ō	```0	700	0	0	0					700
Insurance & Bonds	0	0	0	0	41,499	0	0	0					41,499
DISTRICT CONSULTANTS	38,420	29,251	25,431	33,135	31,892	24,479	25,723	28,413	O	n	0	0	236,745
Legal Fees	3,573	7,447	5,191	7,423	6,540	7,791	6,594	8,993					53,553
Auditing Fees	14,000	0	0,.01	3,500	0	0	0	0					17,500
Engineering Fees	7,578	8,071	6,101	8,796	11,027	3,121	5,737	6,405					56,837
Financial Advisor Fees	0	0	0	0	0	0	0	0					0 16,878
Accounting Fees	1,935	1,968	1,935	1,935	2,650	2,390 11,177	2,065 11,327	2,000 11,015	0	0	0	0	91,978
Operator Fore Conord	11,335 11,335	11,765 11,765	1 2,205 12,205	11,480 11,480	11,675 11.675	11,177	11,327	11,015	· ·	v	Ü	·	91,978
Operator Fees - General Operator Fees - Special	11,335	11,765	12,205 N	0 11,400	11,073	11,177	0	0					0.,0.0
Operator i des a operati	Ü	•	•	•	•	·	-	_					
DISTRICT OPERATIONS	246,721	236,355	147,128	296,875	332,555	124,918	241,003	226,723	<u>0</u>	0	0	0	1,852,278 614,102
Repairs and Maintenance	24,979 4.492	92,927 9.920	61,450 4.416	161,978 16,599	51,868 12,143	55,217 9.028	81,488 7,580	84,195 3,785	U	U	U	U	67,965
R&M - Water Plant R&M - Water Distribution	4,492 15,671	9,920 59,704	29,913	105,957	22,506	27,947	59,883	30,214					351,794
R&M - Wastewater Collection	4,816	23,303	27,121	39,422	17,218	18,242	14,025	50,196					194,343
R&M - Storm Water Collection	4,010	20,000	0	0	0	0	0	0					. 0
R&M - General	ō	Ō	0	0	0	0	0	0					0
Atascocita Central Plant	38,552	37,992	38,282	(61,319)	38,532	39,319	38,557	38,758	0	0	0	0	208,673
Purchased Sewer Service "B"	21,375	21,375	21,375	21,375	21,375	21,375	21,375	21,375	,				170,997
Purchased Sewer Service "C"	17,178	16,617	16,907	18,174	17,158	17,944	17,183	17,383					138,544 -100,868
Major Repairs / Adjustments	0	0	0	(100,868)	0 0	0	0	0					40,599
Shared Lift Stations Operations	40,599 0	0	0	0	0	0	0	0					40,555
Bulk Water Purchased Laboratory Fees	536	678	606	0	441	1,546	835	441					5,082
Chemicals	3.008	4,580	2,952	7,066	2,478	5,467	3,752	4,621					33,924
Permits & Assessments	0,000	0	0	0	0	7,308	0	0					7,308
WHCRWA	107,692	93,156	20,300	145,435	226,213	0	93,219	91,925					777,941
Utilities	3,841	144	19,337	11,556	11,884	9,503	11,417	0					67,681
Office Expense, Postage	3,780	4,880	4,201	5,941	2,550	3,885	3,698	3,862					32,796 0
District Communications	0	0	0	0	0 2.499	0 074	0 8,037	0 1,037					51,478
Drainage Channel Maintenenace	23,734 0	1,999 0	0	11,498 14,721	(3,911)	2,674 0	6,03 <i>1</i> 0	1,884					12,694
Miscellaneous*	U	U	U	14,121	(3,311)	·	·	1,004					0
NON-OPERATING	221,805	265,226	108,331	576,385	168,804	183,356	196,277	131,784	0	0	0	0	2,147,190
Cost of Taps and Inspections	1,541	1,135	0	3,723	14,285	1,516	5,035	535	0	0	0	0	27,769 1,528,977
Major Projects	168,352	215,563	1,589 0	618,122 0	121,824 0	146,869 0	164,957 0	91,701 0	U	U	U	U	1,526,911
131-151 Interconnect WP#2 HPT Addition	0	0	0	0	0	0	0	0					0
Waterline Replacement Ph. 1	0	0	0	0	0	ő	ŏ	ő					0
Waterline Replacement Ph. 2	110.644	174,613	1,589	456,143	74,898	58,403	104,703	Ō					980,994
Waterline Replacement Ph. 3	0	0	. 0	0	0	0	0	0					0
Lift Station Nos. 2 & 3 Rehab	57,708	40,950	0	0	0	0	0	34,120					132,778
Water Plant Rehabilitation	0	0	0	0	45,135	53,505	49,545	56,745					204,930 209,071
FM 1960 Utility Relocation	0	0	0	161,979	1,423	34,961	10,709	0 836					1,204
Smart Meters	0	0	0	0	368 0	0	0	0					1,204
Weir & Slope Rebuild Engineering on Major Projects	0 51,912	0 48,527	106,742	(45,460)	32,695	34,972	26,286	39,547	0	0	0	0	590,444
WP#2 HPT Addition	0,312	10,027	0	(100+,04)	02,000	04,0,1	0	0	·	•	•	_	295,222
Waterline Replacement Ph. 2	12,100	8,100	8,100	9,600	8,100	4,800	4,800	4,758					60,358
Waterline Replacement Ph. 3	12,500	14,090	6,470	6,250	6,250	0	0	6,360					51,920
Waterline Replacement Ph. 4	0	0	0	0	0	0	0	0					0
Lift Station Nos. 2 & 3 Rehab	1,675	1,105	7,375	0	1,460	0	0	3,816					15,431
Water Plant Rehabilitation	0	4,364	2,355	0	9,126	9,906	5,583	6,936					38,270 90,206
FM 1960 Utility Relocation	25,637	18,000	82,442	(58,442)	6,000	8,250	3,750 0	4,569 2,484					2,914
Legal-FM 1960 Utility Reloc RRA/ERA AWIA	0	0 2,868	0	(2,868)	650 1,109	(220) (1,109)	0	2,484					2,314 N
KRAVERA AVVIA Kings River Dr Drainage Impr	0	2,000	0	(2,000)	1,109	13,346	12,152	10,624					36,122
TOTAL EXPENDITURES	511,453	533,946	281,860	907,512	576,142	333,585	464,635	388,825	0	0	0	0	3,997,959
	,	,•					•	•					

HC MUD 132 - City of Houston SPA Revenue

2013-2014	\$1,474,848.66
2014-2015	\$1,371,303.15
2015-2016	\$1,662,643.30
2016-2017	\$1,689,937.27
2017-2018	\$1,789,328.31

2018-2019				2019-2020			
Report date	Chck date	SPA date	<u>Amount</u>	Report date	Chck date	SPA date	<u>Amount</u>
7/19/2018	6/7/18	Mar 2018	177,157.32	7/18/2019	6/7/19	Mar 2019	152,017.84
8/16/2018	7/6/18	Apr 2018	132,507.43	8/15/2019	7/15/19	Apr 2019	139,490.52
9/20/2018	8/14/18	May 2018	144,374.99	9/19/2019	8/8/19	May 2019	138,741.56
10/18/2018	9/7/18	Jun 2018	158,981.06	10/17/2019	9/16/19	June 2019	161,104.01
11/15/2018	10/10/18	Jul 2018	132,991.92	11/21/2019	10/10/19	July 2019	136,418.68
12/13/2018	11/9/18	Aug 2018	132,986.54	12/19/2019	11/13/19	Aug 2019	133,792.89
1/17/2019	12/10/18	Sept 2018	147,739.96	1/16/2020	12/6/19	Sep 2019	155,461.86
2/21/2019	1/9/19	Oct 2018	145,314.89	2/20/2020	1/13/20	Oct 2019	137,557.60
3/21/2019	2/7/19	Nov 2018	129,390.52	3/19/2020	2/7/20	Nov 2019	149,539.09
4/18/2019	3/7/19	Dec 2018	196,350.53	4/16/2020	3/7/20	Dec 2019	205,115.59
5/16/2019	4/4/19	Jan 2019	113,547.83	5/21/2020	4/14/20	Jan 2020	125,736.55
6/20/2019	5/10/19	Feb 2019	132,871.83	6/18/2020	5/8/20	Feb 2020	113,811.76
	Total		\$1,744,214.82		Total		\$1,748,787.95

2020-2021				2021-2022			
Report date	Chck date	SPA date	<u>Amount</u>	Report date	Chck date	SPA date	<u>Amount</u>
7/16/2020	7/10/20	Mar 2020	147,691.11	7/15/2021	6/8/21	Mar 2021	211,645.44
8/20/2020	7/10/20	Apr 2020	122,005.57	8/19/2021	7/12/21	Apr 2021	149,631.07
9/17/2020	8/7/20	May 2020	148,029.99	9/16/2021	8/9/21	May 2021	165,594.24
10/15/2020	9/10/20	Jun 2020	169,937.67	10/21/2021	9/9/21	Jun 2021	192,436.73
11/19/2020	10/14/20	Jul 2020	138,251.12	11/18/2021	10/11/21	Jul 2021	158,767.15
12/17/2020	11/6/20	Aug 2020	138,697.72	12/16/2021	11/3/21	Aug 2021	154,121.05
1/21/2021	12/7/20	Sept 2020	164,238.83	1/20/2022	12/9/21	Sept 2021	185,353.35
2/18/2021	1/8/21	Oct 2020	141,481.17	2/17/2022	1/7/22	Oct 2021	146,207.46
3/18/2021	2/5/21	Nov 2020	147,791.40				
4/15/2021	3/5/21	Dec 2020	205,706.02				
5/20/2021	4/8/21	Jan 2021	130,554.68				
6/16/2021	5/7/21	Feb 2021	128,503.35				
	Total		\$1,782,888.63		Total		\$1,363,756.49

Total Collected \$14,627,708.58



Water District Bookkeeping

2/17/2022

Billing JANUARY 2022

HARRIS COUNTY MUNICIPAL UTILITY DISTRICT # 132

PRORATA SHARE OF COSTS FOR 8411 FM 1960 E LIFT STATION #1

Billing for invoices p	aid through cash reports for:	HC #132	HC #151	HC #153	Total	1
DECEMBER 2022						_
End of Fiscal Year 5	5/31/22	2,058	380	1,292	3,729	Connections
		55.18%	10.18%	34.64%	100.00%	
	<u>UTILITIES</u>	Management				CK#
	Hudson Energy @8411 FM1960E	0.00	0.00	0.00	0.00	
	Hudson Energy @8411 FM1960E	0.00	0.00	0.00	0.00	
	CenterPoint @8411 FM1960E 6989363-4	0.00	0.00	0.00	0.00	
	CenterPoint @8411 FM1960E 6989363-4	0.00	0.00	0.00	0.00	
	<u>OPERATIONS</u>					
12/1-12/31/21	Repairs and Maintenance LS1/ST	21,697.29	4,002.87	13,620.77	39,320.93	1093
JAN	Mowing LS1 Stuckeys inv	33.11	6.11	20.78	60.00	1096
	Mowing LS1 Stuckeys inv	0.00	0.00	0.00	0.00	
	CURRENT BALANCE DUE	21,730.40	4,008.98	13,641.55	39,380.93	:
	PRIOR BALANCE DUE		0.00	0.00		
	TOTAL BALANCE DUE		4,008.98	13,641.55		

Please make your check payable to: Harris County MUD #132 c/o Myrtle Cruz, Inc 3401 Louisiana Street Ste 400 Houston, TX 77002-9552

If you have any questions, please don't hesitate to call or email: Karrie Kay, bookkeeper for the district 713-759-1368 x125 kay@mcruz.com

HC MUD 132 TexStar Logic Rate Sheet

LOGIC.ORG						
Report date	<u>Rate</u>	Net.Asset.Value.	<u>Deposits</u>	<u>Withdrawals</u>	Account Balance	Market Balance
2016 AVG/Total	0.6951	1.000280	\$2,157,027.62	-\$377,981.89	\$1,779,045.73	\$1,779,492.27
2017 AVG/Total	1.1643	1.020593	\$1,544,156.21	\$0.00	\$3,323,201.94	\$3,908,750.12
2018 AVG/Total	2.0575	1.275583	\$2,303,394.52	\$0.00	\$5,626,596.46	\$7,314,575.40
2019 AVG/Total	2.3387	1.150061	\$1,149,687.06	\$1,546,381.64	\$8,322,665.16	\$8,323,214.46
2020 AVG/Total	0.7475	1.000779	\$569,625.62	-\$2,524,678.87	\$6,367,611.91	\$6,369,719.59
Current Year						
1/31/2021	0.1289	1.000160	\$705.63	\$0.00	\$6,368,317.54	\$6,369,336.47
2/28/2021	0.1007	1.000150	\$0.00	\$0.00	\$6,368,317.54	\$6,369,272.79
3/31/2021	0.0964	1.000145	\$491.79	\$0.00	\$6,368,809.33	\$6,369,732.81
4/30/2021	0.0113	1.00013	\$966.86	\$0.00	\$6,369,776.19	\$6,370,604.26
5/31/2021	0.0100	1.00011	\$0.00	-\$100,000.00	\$6,269,776.19	\$6,270,465.87
6/30/2021	0.0607	1.00040	\$409.09	-\$150,000.00	\$6,120,185.28	\$6,122,633.35
7/31/2021	0.0518	1.000055	\$305.63	-\$155,000.00	\$5,965,490.91	\$5,965,819.01
8/31/2021	0.0389	1.000054	\$272.83	\$0.00	\$5,965,763.74	\$5,966,085.89
9/30/2021	0.0364	1.000038	\$200.21	-\$500,000.00	\$5,465,963.95	\$5,466,171.66
10/31/2021	0.0359	0.999950	\$178.61	\$0.00	\$5,466,142.56	\$5,465,869.25
11/30/2021	0.0391	0.999858	\$176.66	\$15,000.00	\$5,481,319.22	\$5,480,540.87
12/31/2021	0.0737	0.999853	\$175.90	-\$370,000.00	\$5,111,495.12	\$5,110,743.73
1/31/2022	0.0875	0.999688	\$341.14	\$460,720.00	\$5,572,556.26	\$5,570,817.62

INVESTMENT REPORT, AUTHORIZATION AND REVIEW

Report for

Harris County MUD #132

Prepared for the reporting period ("Period") from

1/1/2022

to

1/31/2022

P11

AAAAIII									
Investment Pools	Rate	Beginni	ng Value for	Period	Gain (Loss) to	Deposits or	Endin	g Value for Pe	eriod
fund		Book	N.A.V.	Market	Market Value	(Withdrawals)	Book	N.A.V.	Market
OP Logic (TexStar)	0.0875%	5,111,495.12	0.99985	5,110,743.73	0.00	461,061.14	5,572,556.26	0.999688	5,570,817.62
	0.0875%	5.111.495.12		5,110,743.73	0.00	461,061.14	5,572,556.26		5,570,817.62

Certificates of Deposits		Purchase	Term in	Begin Value	Interest accrued	Deposits or	Ending Value	Date of	Date of
fund		Value	Days	for Period	this period	(Withdrawals)	for Period	Purchase	Maturity
OA Spirit of Texas	0.25%	244,587.16	365	244,808.29	51.93	0.00	244,860.23	8/22/2021	8/22/2022
OA Veritex Bank	0.30%	244,673.62	365	244,943.10	62.34	0.00	245,005.44	8/20/2021	8/20/2022
OA Wallis State Bank	0.25%	240,000.00	365	240,491.51	50.96	0.00	240,542.47	3/8/2021	3/8/2022
OA Texan Bank	0.45%	241,564.66	365	242,091.80	94.90	0.00	242,186.70	7/8/2021	7/8/2022
OA Lone Star Capital Bank	0.35%	240,000.00	365	240,011.51	73.92	0.00	240,085.43	12/27/2021	12/27/2022
OA Independent Bank	0.35%	240,000.00	365	240,828.49	12.62	(240,841.11)	0.00	1/6/2021	1/6/2022
OA Independent Bank	0.10%	240,841.11	365	0.00	19.74	240,841.11	240,860.85	1/6/2022	1/6/2023
OA Austin Capital Bank	0.30%	240,000.00	365	240,710.14	9.86	(240,720.00)	0.00	1/6/2021	1/6/2022
OA Allegiance Bank	0.45%	246,066.99	365	247,153.06	144.05	(247,297.10)	0.00	1/8/2021	1/8/2022
OA Allegiance Bank	0.45%	247,297.10	365	0.00	94.51	247,297.10	247,391.61	1/8/2022	1/8/2023
	0.3130%	2,425,030.64	365	1,941,037.89	614.83	(240,720.00)	1,700,932.72		230
	0.444407	7 500 505 70	005	7.054.704.00	044.00	000 044 44	7 070 400 00		55
total investments	0.1411%	7,536,525.76	365	7,051,781.62	614.83	220,341.14	7,273,488.98	wam:	55

Compliance Statement.

The investments (reported on above) for the Period are in compliance with the investment strategy expressed

in the District's Investment Policy and the Public Funds Investment Act.

Review.

This report and the District's Investment Policy are submitted to the Board for its review and to make any changes thereto as determined by the Board to be necessary and prudent for the management of District funds.

Signatures.

Myrtle Cruz, Inc. Vinvest.xls version 2.4

Investment Officer

(please sign & date)

Mary Jarmon - Recent PFIA Training Date: 10/20/21

Bookkeeper (Myrtle Cruz, Inc

Karrie Kay





Harris County MUD 132
Operations Report for the month of
January
2/17/2022

Allen Jenkins Senior Account Manager

Executive Summary

Previous Meeting Action Item Status

Item	Location	Description	Status
Replace BP # 2	WP # 2	Replace pump and motor	Pending

Current Items Requiring Board Approval

Request	Location	Description	Est. Cost

Compliance Summary

- Water Distribution -- Monthly Bacteriological Samples were taken throughout the district. All came back compliant (no coliform found; no E. coli found).
- Current Annual Avg. CL2 Res.1.98 Mg/l
- Wastewater Collection Two Sewer Stoppages

Operations Summary:

- Potable Water Production
- Total water Billed for the month 18,237,000
- Total water Pumped for the month 22,984,000
- Accountability 84.6%
- Potable Water Distribution
- Repaired 2 water line leaks
- Installed a new valve on water line behind Kroger

- Sanitary Sewer Collection
- Had two sewer stoppages in the district at 8710 FM 1960 and 8626 Timber View
- Repaired broken sewer main at 7802 FM 1960
- Builder Services / Inspection
- Customer Care
- Delinquent letters mailed 88 on 12/6
- Delinquent Tags Hung 35 on 12/20
- Disconnects for non-Payment 13 on 12/28
- There are no accounts for Consideration to write offs this month.
- There are no accounts for Consideration to send to Collections this month.

Harris County MUD 132 2002 West Grand Parkway North, Suite 100 Katy, Texas 77449 (281) 578-4200

HC132-1786087			
8/8/2018			
9/7/2018			

City of Houston 900 Bagby Street, 4th Floor

Houston, TX 77002

For work performed in Harris County MUD 132 for which your company is responsible.

Address: HC132 District Area \$1,762.30

Work Order No. HC132-1786087

Administrative Labor \$15.00

 Harris County MUD 132 2002 West Grand Parkway North, Suite 100 Katy, Texas 77449 (281) 578-4200

Invoice Number	HC132-1785842
Invoice Date	8/8/2018
Due Date	9/7/2018

City of Houston 900 Bagby Street, 4th Floor

Houston, TX 77002

For work performed in Harris County MUD 132 for which your company is responsible.

Address: HC132 District Area \$1,857.28

Work Order No. HC132-1785842

Administrative Labor \$15.00

TOTAL AMOUNT DUE.....

\$1,872.28

Harris County MUD 132 2002 West Grand Parkway North, Suite 100 Katy, Texas 77449 (281) 578-4200

9/12/2018
10/12/2018

City of Houston 900 Bagby Street, 4th Floor

Houston, TX 77002

For work performed in Harris County MUD 132 for which your company is responsible.

Address: HC132 District Area \$12,704.48

Work Order No. HC132-1813205

Administrative Labor \$15.00

TOTAL AMOUNT DUE...... \$12,719.48



OPERATIONS EXPENSES:			January 2022	8 MONTHS YTD
BASIC OPERATIONS			\$10,965.00	\$91,480.00
POSTAGE, MAILING, COPIES, ETC.			3,539.52	29,754.89
WATER TAPS NO.	0 RESIDENTIAL, 0	COMMERCIAL	0.00	18,196.99
SEWER TAPS NO.	0 RESIDENTIAL, 0	COMMERCIAL	0.00	0.00
WATER PLANT MAINTENANCE			8,506.16	101,978.63
WATER LINE MAINTENANCE			31,791.34	567,104.83
SEWER LINE MAINTENANCE/DRAIN	NAGE DITCH		9,960.49	46,548.19
TEMPORARY METER			0.00	0.00
BUILDER LOT INSPECTION			0.00	0.00
LIFT STATION MAINTENANCE			40,370.66	167,250.12
ADMINISTRATIVE			50.02	537.18
CREDIT MEMO			0.00	0.00
TOTAL AMOUNT INVOICED			\$105,183.19	\$1,022,850.83
MAINTENANCE COSTS FOR LIFT S	TATION NUMBER 1		\$39,320.93	\$144,383.76
BUILDER DAMAGES	CURRENT	30-60 DAYS	60-90 DAYS	OVER 90 DY
CITY OF HOUSTON	\$0.00	\$0.00	\$0.00	\$16,369.06
	\$0.00	\$0.00	\$0.00	\$0.00
	\$0.00	\$0.00	\$0.00	\$0.00
	\$0.00	\$0.00	\$0.00	\$0.00
	\$0.00	\$0.00	\$0.00	\$0.00
TAP ACTIVITES				
WATER TAP FEES	0 RESIDENTIAL,	0 COMMERCI	\$0.00	\$40,316.11
SEWER TAP FEES	0 RESIDENTIAL,		0.00	\$1,910.00
OTHER FEES/TEMP MTR	0 RESIDENTIAL,		385.00	\$86,718.79
ASSESSMENT FEES/BUILDER DEP	· ·	3 COMMITTEE OF	0.00	\$2,600.00
ENDING NUMBER OF WATER CONI		NTIAI	0.00	ψ2,000.00 1742
ENDING NUMBER OF WATER CONI				204
ENDING NUMBER OF SEWER CON		LITOITE		1851
WATER BILL RECEIVABLES				
30 DAY				\$16,948.01
60 DAY				3,156.66
90 DAY				2,128.84

WATER PLANT OPERATIONS:

	BEGINNING	ENDING	GALLONS	GALLONS
TOTAL WATER PUMPED	12/28/2021	1/26/2021	22,984,000	240,018,000
AMOUNT FLUSHED & WATER BREAK	KS & 151 Interconr	nect	1,215,750	12,023,225
AMOUNT BILLED			18,237,000	198,976,000
ESTIMATED INTERCONNECTION US	AGE THIS PERIO	D FROM 152	0	0
PERCENT BILLED VS. PUMPED (INC	LUDES INTERCOI	NN)	84.64%	87.91%
GALLONS COMMERCIAL, APARTME	NTS, IRRIGATION		8,039,000	82,948,000
GALLONS RESIDENTAIL			10,198,000	119,009,000

HARRIS COUNTY MUNICIPAL UTILITY DISTRICT NO. 132 MAJOR MAINTENANCE SUMMARY January 2022



LIFT STATION MAINTENANCE

1. Rebuilt and serviced the generator at Lift Station 1 and placed back in service on November 21, 2021.

Cost: \$33,643.72

2. Generator rental for Lift Station 1 from September 8 to October 5, 2021.

Cost: \$4,011.70



SEWER LINE MAINTENANCE

1. Jet the sewer main at 8710 FM 1960 and washed down parking lot after sewer stoppage on January 12, 2022 and on January 25, 2022.

Cost: \$3,128.33

2. Repaired the damaged sewer main at 7208 FM 1960 East on January 13, 2022.

Cost: \$3,697.22

3. Jet the sewer main at 8626 Timber View on January 28, 2022 to remove stoppage.

Cost: \$1,034.24



WATER LINE MAINTENANCE

1. Repaired the water leak at 7041 FM 1960 on October 27, 2021. Flushed the line and backfilled the area.

Cost: \$1,963.92

2. Cut and removed concrete and exposed the water main behind Kroger for valve installation on November 8, 2021. Placed a stack over the new valve, backfilled and cleaned the area.

Cost: \$17,056.33

3. Exposed, removed, and replaced the leaking service line at 8306 Bunker Bend on January 14, 2022. Backfilled and cleaned the area.

Cost: \$2,877.33

WATER PLANT MAINTENANCE

1. There are no major maintenance items to report this month.

ADMINISTRATIVE MAINTENANCE

1. There are no major maintenance items to report this month.

TX DOT Repairs

1. There are no major maintenance items to report this month.

HARRIS COUNTY MUNICIPAL UTILITY DISTRICT NO. 132 HISTORICAL MAJOR MAINTENANCE SUMMARY Jan-22

	WATER PLANT #1	
REPAIR DATE	DESCRIPTION	COST
Jan-15	INSTALLED SECURITY SYSTEM REPAIR LEAK ON PO4 PUMP	\$1,680.12 \$685.30
Mor 15	REPLACED BP3 OVERLOAD RELAY	\$685.31
Jun-15	REPLACED MERCOID SWITCH	\$975.8
Jul-15	REPLACED AIR LINE	\$600.49
Jun-15	INSTALLED WELL LOANER MOTOR	\$1,320.23
	REPAIRED WELL 1	\$53,468.6
	WASHED AND CLEANED HPT	\$1,007.20
	INSTALLED WIRELESS PHONE SERVICE WIRED IN BOOSTER PUMP 1	\$741.03 \$549.83
	INSTALLED ALTITUDE GAUGE	\$591.72
	REPLACED 12" CHECK VALVE	\$3,424.14
	INSTALL AUTO DIALER LOANER	\$942.3
Sep-16	CLEAN GST 1	\$15,892.50
	REPAIRED ATS ANNUAL WELL TEST	\$4,949.32 \$550.00
	REPAIRED AUTO DIALER	\$1,615.3
Jan-17	REPLACED SOIL AND SEED	\$1,354.62
Feb-17	REMOVED MANWAY	\$546.81
	CLEANED THE GST AND HPT	\$2,254.55
	REPAIRED BLEACH TANK DISPLAY	\$727.59
Apr-17	CONNECTED AIR COMPRESSOR TO HPT	\$1,504.7
	REMOVED MANWAY REPAIRED BLEACH LINE	\$559.50 \$667.10
	CLEANED THE GST	\$4,770.49
Oct-17	REINSTALLED MANWAY	\$769.9
	CLEANED GST AND HPT	\$6,234.4
Aug-17	REPLACED BP CONTACTS & WP2	\$6,923.5
	REMOVED MANWAY	\$671.69
	CLEANED THE GST	\$1,782.73
Sep-17	REPLACED WELL MOTOR REMOVED MANWAY	\$42,445.70
Dec-17	CLEANED GST 1, HPT 1 AND 3	\$559.8 \$3,054.3
Feb-18	CLEANED WELL CONTACT	\$908.2
	REPAIRED HOA BP3	\$624.8
Apr-18	REINSTALLED MANWAY	\$873.74
	REPLACED GASKET, REINSTALLED MANY	\$1,357.94
	REPLACED BATTERIES	\$585.43
May-18	REINSTALLED MANWAY REPLACED MANWAY GASKET	\$891.83 \$858.30
	REMOVED MANWAY GASKET	\$836.6
	CLEANED GST 2	\$5,101.70
	REINSTALLED MANWAY	\$582.6
	REPLACED AIR CONDITIONER	\$1,117,2
Aug-18	REPLACED AIR COMPRESSOR BELT	\$2,257.2
	REPLACED BP2 PACKING	\$647.6
	REPAIRED LEAKING AIR RELEASE VALVE	\$613.6
	REPLACED SOFT START REPLACED AIR RELEASE VALVE	\$10,621.0 \$579.3
	REPAIRED WELL MOTOR	\$29.801.2
	REPLACED HOA SWITCH	\$877.35
Jun-19	REPLACED BLEACH PUMP	\$2,400.0
	REPLACED AC PRESSURE SWITCH	\$1,031.9
	INSTALLED BACKUP BLEACH PUMP	\$2,400.0
	REPLACED SOIL FROM BLEACH LEAK	\$2,453.9
	ADJUST A/C BELT CALIBRATE PLC	\$732.3 \$2,878.7
	REPLACE A/C BELT	\$1,274.3
	WELL TESTING	\$1,210.0
Mar-20	REPLACED GENERATOR BATTERIES	\$1,147.0
May-20	REPLACED BP4MOTOR	\$17,385.5
	REPAIRED GENERATOR EXHAUST	\$3,755.3
	PURCHASED BLEACH PUMP ROLLER	\$1,949.24
	SEALED WELL BASE REPAIRED BULK HEAD	\$617.1 \$508.8
	BYPASSED CONTROLS AND ADJUSTED SOFT START	\$1,923.83
	REPAIR LANSCAPE/SPRINKLER	\$2,725.8
May-21	REPLACED HPT 3 PROBE ENCLOSURE	\$1,263.7
Sep-21	REPLACED A/C PRESSURE SWITCH	\$1,014.2
	REPLACED WELL TIMER	\$1,652.09
	REPLACED HPT1 AIR LINE	\$1,344.5
	REPLACED JACKET HEATER	\$1,918.1

REPAIR	WATER PLANT #2	
DATE	DESCRIPTION	COST
	INSTALLED SECURITY SYSTEM	\$1,321.6
	REPLACED HPT PRESSURE SWITCH	\$716.8
Feb-15	REPLACE VENT SCREEN ON GST 2 TIGHTENED WELL PHASE CONNECTIONS	\$523.3 \$566.7
	RESET SOFT START	\$1,287.4
Jun-15	REPLACED BOOSTER PUMP 2 BREAKER	\$5,977.9
	REPLACED WELL MOTOR	\$32,302.6
Sep-15	REMOVED MANWAY	\$538.6
	REPAIRED WELL METER	\$4,364.8
	CLEANED HPT	\$815.3
	REPAIRED BOOSTER PUMP MOTOR 1 REPLACED GENERATOR TRANSFER SWITCH	\$4,199.5 \$18,063.2
	REPLACED OVERLOAD BLOCK	\$1,003.2
	ANNUAL WELL TEST	\$550.0
Nov-16	PULLED BOOSTER PUMP MOTOR 3	\$517.2
	DEWIRED AND WIRED BP MOTOR 3	\$1,493.6
	REPAIRED BP MOTOR 3	\$5,696.2
Dec-16	REPLACED HPT PROBES	\$967.5
	PULLED BP2 MOTOR REINSTALLED BP MOTOR 1	\$1,196.5
	INVESTIGATED GENERATOR TRANSFER	\$3,631.5 \$559.1
	CHECKED IN WATER PLANT 1 AND 2	\$509.1
	REINSTALLED MANWAY	\$615.1
Nov-17	CLEANED AND REINSTALL MANWAY GST	\$1,103.2
	VACTORED AND CLEANED GST	\$3,995.0
Feb-18	INSTALL/REMOVE TEMP WIRING	\$577.6
	REPLACE CHEMICAL ROOM BREAKER	\$716.3
	INSTALLED LOANER BREAKER	\$1,742.5
	REPLACED BOLTS ON SECURITY LIGHT POLE	\$846.7
May-18	PUCHASED CONTROL TRANSFORMER	\$4,790.7
May-18	REPLACED BOOSTER PUMP 3 STARTER REPLACED SITE GLASS AND SUPPORTS	\$4,232.1 \$736.2
	REPLACED SITE GLASS AND SUPPORTS REPLACED BP MOTOR 1	\$5,992.5
	REPAIR BP2	\$5,041.6
Nov-18	REPLACED 12" GATE VALVE	\$3,749.1
Dec-18	INSTALLED LEVEL TRANSDUCER	\$1,146.4
	REINSTALLED MANWAY	\$1,063.4
	SET GST CONTROLS	\$612.6
Feb-19	REPLACED WELL MOTOR CONTACTS	\$1,637.4
	PURCHASED AIR RELEASE VALVE REINSTALLED GST 2 MANWAY	\$2,490.4 \$859.6
	GLEANED GST 2 MANWAT	\$4,950.0
	CLEANED AIR RELEASE VALVE	\$951.3
May-19	REPLACED TIMER	\$1.015.8
	REPLACED BLEACH PUMP	\$2,400.0
	REPLACED LEAKING BLEACH PIPE	\$617.1
	INSTALLED BACKUP BLEACH PUMP	\$2,400.0
	INSTALLED BACKUP BLEACH PUMP	\$2,400.0
	ADJUSTED MILTRONIICS	\$1,123.2
	REPAIR AIR RELEASE VALVE REPAIRED LIGHTS/SECURITY	\$543.1 \$840.0
Jan-20 Feb-20	REPAIRED LIGHTS/SECURITY REPAIRED AIR RELEASE VALVE	\$840.0
Mar-20	REPLACED BLEACH PUMP TUBE	\$873.5
	INSTALL SURGE PROTECTION	\$2,964.0
Mar-20	REPAIR LIGHTS	\$1,576.1
Mar-20	REPLACED GST LEVEL GAUGE	\$3,365.6
Apr-20	REPLACED GENERATOR BATTERIES	\$698.3
	REPLACED LED LIGHTS	\$1,452.9
Feb-21	INSTALL ISOLATION VALVE HPT	\$1,182.5 \$1,363.2
	INSTALL DRAIN LINE/REPAIR PACKING PRESSURE WASHED HPT 2	\$1,363.2 \$1.565.3
	REPLACED GATE VALVE BOLTS BP2	\$1,565.3 \$2,066.6
	REPLACED GATE VALVE BOLTS BP2	\$2,000.0
	PULLED BP2	\$1,441.3
Sep-21	PULLED BP2	\$1,441.3
	TOTAL	\$169,697.4

REPAIR	LIFT STATION #1	
DATE	DESCRIPTION	COST
Jan-15	INSTALLED SECURITY SYSTEM REPLACED GENERATOR BATTERIES	\$1,288.06 \$667.04
		\$667.04 \$610.57
Mar-15	RESET GENERATOR ANNUCIATOR RESET LIFT PLIMP 3	\$1,482,46
	MONITORED LIFT STATION	\$3.005.93
Feb-16	FABRICATED PANEL	\$830.67
Apr-16	INSTALLED BATTERY CHARGER	\$555.10
Apr-16	DERAGGED LIFT PUMPS	\$2,080.85
	REPLACED NATURAL GAS LINE MODIFIED CHECK VALVE	\$1,130.46 \$756.50
	REINSTALLED LP3	\$1,629.18
Jul-16	CLEANED LIFT STATION	\$28,429,56
	CLEANED LP 1	\$1,402.69
Aug-16	CLEANED BOTH LPS	\$2,012.46
Jun-16	PURCHASE LIFT PUMPS PULL AND CLEAN LIFT PUMPS	\$85,987.55 \$1,903.75
Aug-16	INSTALL LP 3	\$1,903.70
Sep-16	REPLACED BREAKERS AND OVERLOADS	\$6,292.44
Jul-17	PULL AND CLEAN LP 1 AND 2	\$918.11
Aug-17	CLEANED LIFT STATION AFTER HURRICANE	\$9.682.83
	REPLACED RELAYS	\$601.40
Sep-17	REPLACED VENT	\$2,133.56
Sep-17	REPLACED GENERATOR BATTERIES	\$1,091.78 \$1,112.30
	PULLED AND CLEANED LIFT PUMPS	\$1,112.30
Jun-18	PULLED AND CLEANED LIFT PUMPS PULLED AND CLEANED LIFT PUMPS	\$847.71
	PULLED AND CLEANED LIFT PUMPS REAPRIED GUIDE RAILS	\$955.02
Sep-18	PULL LP2	\$1,067.00 \$1,102.03
Oct-18	REPLACE DAMPENER	\$916.20
Oct-18	CLEANED LIFT STATION	\$5,459.65
Nov-18	REPLACED SURGE PROTECTION	\$1,088.46
Oct-18	INSTALLED CONTROL PANEL EXHAUST FAN REPAIRED RAILS	\$2,303.94 \$2,661.12
	INSTALLED SOFT START	\$2,001.12
Jan-19	REPAIRED LIFT PUMP 2	\$2,792.44 \$17,500.57
Jan-19	WIRED IN AND TESTED LP2	\$566.81 \$989.51
Jan-19	PULLED LP 1	\$989.51
	PURCHASED GUIDE RAIL BRACKET REPAIRED LP 1	\$825.00
	REPAIRED LP 1 REPAIRED MIXER PUMPS	\$18,168.47 \$1,531.69
	PULL LP 3	\$516.42
	CLEANED LIFT STATION DUE TO GREASE	\$25,808.13
	REPLACED GENERATOR BATTERIES	\$643.69
	REPLACED LP3 CONTACTS PULL LP 2	\$1,722.82
	WIRE IN AND TEST LP2	\$1,053.77 \$1,071.09
Oct-19	PICK UP/DELIVER MIXERS	\$536.03
Dec-19	REPAIRED LP2 CHECK VALVE	\$2,761.35
Dec-19	ADDITIONAL LS CLEANING	\$6,068.09
Mor-20	REPAIRED GUIDE RAIL REPLACE AUTO DIALER KEYPAD	\$5,824.50 \$1,622.73
Apr-20	PURCHASED/INSTALLED MIXERS	\$22,241.95
Apr-20	CLEANED LIFT PUMPS	\$1,176.33
Apr-20	REPAIRED 2" AIR RELEASE VALVE	\$509.15
May-20	DEWIRED LP 1 PULL AND CLEAN LP 1 AND 2	\$1,186.28 \$1,182.94
May-20	INSTALL SPARE LP	\$1,075.10
Jun-20	CLEANED CHECK VALVE 1	\$1,279.05
Aug-20	REPAIRED I P 1	\$24,109.38
Aug-20	INSTALLED RENTAL GENERATOR	\$10,441.80
Sep-20	REPLACED FLOATS REPLACED MISSING GENERATOR CARLES	\$1,184.21 \$1,703.30
	PULLED AND DELIVERED MIXERS TO SHOP	\$1,703.30
Dec-20	CLEANED LS	\$8,764.38
Jan-21	GENERATOR RENTAL	\$9,026.56
Jan-21	CLEANED LS	\$10,369.09
Feb-21	SET UP/TAKE DOWN GENERATOR	\$1,386.59
Mar-21	GENERATOR RENTAL CLEANED LS	\$15,552.90 \$17,577.94
May-21	CLEANED LS	\$9,294.96
Apr-21	ANNUAL ELECTRICAL PM GENERATOR RENTAL	\$1,059.43
May-21	GENERATOR RENTAL	\$8,023.40
Jun-21	GENERATOR RENTAL GENERATOR RENTAL	\$4,011.70 \$8,023.40
.hit-21	INSTALLED NEW VFD LP 3	\$8,023.40
Jul-21	DEWIRE AND PULL LP3	\$1,014.00
Jul-21	CLEANED LS	\$9,270.77
Aug-21	GENERATOR RENTAL	\$8,023.40
Aug-21	CLEANED AND REPAIRED GUIDE RAILS	\$2,750.00
Sep-21	GENERATOR RENTAL CLEANED LP1 CHECK VALVE	\$4,217.95 \$1,457.50
	REPLACED LIGHT BULBS	\$1,770.14
Sep-21	CLEANED LS	\$6,050.84
Oct-21	REPLACED CHECK VALVE 1	\$5,678.55
Nov-21	CLEANED LS	\$1,632.96
	GENERATOR RENTAL CHECK ATS AND WIRE UP GENERATOR	\$4,217.96 \$1,619.54
Oct-21		
Nov-21	GENERATOR RENTAL	\$2,367.19
Nov-21 Nov-21 Nov-21	GENERATOR RENTAL CLEANED CHECK VALVE 1	\$2,367.19 \$1,055.41
Nov-21 Nov-21 Nov-21 Nov-21	GENERATOR RENTAL	\$2,367.19

	LIFT STATION #2	
DATE DATE	DESCRIPTION	COST
	AGGED PUMPS	\$1,392.91
Mar-17 INST	TALLED NEW CABLE HOLDERS	\$1,073.97
	ANED LIFT STATION	\$859.60
	POWER/TRANSFER SWITCH GLITCH	\$1,463.09
	ANED ATS AFTER HURRICANE	\$582.88
Apr-18 PUL		\$715.18
Jun-18 REP		\$12,164.02
	ANED LIFT STATION	\$2,246.24
	LACED GENERATOR	\$37,950.00
	LACED LP2 IMPELLER	\$3,968.13
	LACED LP1 IMPELLER	\$3,982.48
	LACED LP 1 HANDLE	\$715.74
	ANED LIFT STATION	\$2,020.88
	L AND CLEAN LP1	\$563.98
	ATE DIALER	\$537.73
Oct-20 CLE	ANED LIFT STATION	\$1,573.39
TOT	AL	\$71.810.22

Feb-1s REPLACED CONTACTS ATS Nov-1s REPURED GAYE Ma-1s TO LLEAN DI INSPECT LPS SSO. 1 Ma-1s TO LLEAN DI CLEANED LPS SSO. 1 SSO.		TOTAL	\$71,810.22
REPAIR DATE DESCRIPTION Jam 16 INSTALLED SECURITY SYSTEM JAM 16 REPAIRED L9T No+15 REPAIRED NO INSPECT LPS No+17 REPAIRED NO INSPECT LPS No+17 REPAIRED POWER SUPPLY No+15 REPAIRED POWER SUPPLY No+15 REPAIRED POWER SUPPLY No+15 REPAIRED L9T STATION NO+15 REPAIRED HIS NO-15 REPAIRED NO+15 REPAIRED HIS STATION NO+27 CLEANED LIFT STATION NO+27 CLEANED LIFT STATION NO+28 CLEANED LIFT STATION NO+29 REPAIRED LIFT STATION NO+29 REPAIRED LIFT STATION NO+29 REPAIRED LIFT STATION NO+29 CLEANED LIFT S			
DATE DESCRIPTION COST		LIFT STATION #3	
Feb-1s REPLACED CONTACTS ATS Nov-1s REPURED GAYE Ma-1s TO LLEAN DI INSPECT LPS SSO. 1 Ma-1s TO LLEAN DI CLEANED LPS SSO. 1 SSO.		DESCRIPTION	COST
No-15 REPAIRED LPT Main-18 REPAIRED GATE OC-10 CLENNED LPT AUgh-17 PULLED AUF STATION AUgh-17 PULLED AUF STATION AUgh-17 PULLED AUF STATION AUgh-17 PULLED AUGH STATION SEP-17 REPLACED FOWER SUPPLY SEP-17 REPLACED FOWER SUPPLY SEP-17 REPLACED AUGH SET POINTS De-17 REPLACED AUGH SET POINTS April REPLACED AUGH SET POINTS April REPLACED AUGH SET POINTS April REPLACED AUGH SET POINTS SEP-18 REPLACED AUGH SET POINTS SEP-18 REPLACED AUGH SET POINTS SEP-18 REPLACED AUGH SET POINTS April REPLACED AUGH SET POINTS SEP-18 REPLACED SET AUGH SET POINTS April REPLACED SET AUGH SET POINTS April REPLACED SET AUGH SET POINTS SEP-18 REPLACED SET AUGH SET POINTS April REPLACED SET AUGH SET POINTS April REPLACED SET AUGH SET POINTS AUGH SET SET POINTS AUGH SET			\$1,311.01
Ma-16 REPAIRED GATE CO-16 CLEANED IT STATION MAP TO FULLED AND INSPECT LPS SSE-17 REPLACED POWER SUPPLY SSE-17 REPLACED POWER SUPPLY SSE-17 REPLACED POWER SUPPLY SSE-17 REPLACED POWER SUPPLY DO-17 REPLACED AND CLEANED LPS SSE-17 REPLACED AND CLEANED DO-17 REPLACED AND CLEANED SSE-17 REPLACED AND CLEANED SSE-17 REPLACED AND CLEANED SSE-17 REPLACED TISTATION SSE-17 REPLACED SIT STATION SSE-17 REPLACED FLOODED COUPMENT MB-17 CLEANED LPS TATION SS-20 REPLACED SIT STATION SS-20 REPLACED SIT STATIO			\$649.23
Oct-16 CLEANED LIS			
May-17 CLEANED LIFT STATION \$80.11 Aug-17 PULLED AND INSPECT IPS \$50.6 Aug-17 PULLED AND INSPECT IPS \$50.6 Aug-17 PULLED AND CLEANED LIPS \$50.6 Aug-17 PULLED AND CLEANED LIPS \$50.6 Sep-17 REPLACED MERCODIO SWITCH \$60.9 Sep-17 REPLACED BUT DOILER \$70.9 Aug-18 REPLACED JUT DOILER \$50.9 Aug-18 REPLACED SAT DOILER \$50.9 Aug-18 REPLACED ENERGY STATION \$1.93.27 Aug-18 REPLACED GENERATOR \$70.9 Aug-18 REPLACED GENERATOR \$70.9 Aug-18 REPLACED GENERATOR \$70.9 Aug-18 REPLACED GENERATOR \$70.9 Aug-18 REPLACED SAT STATION \$1.93.27 Aug-18 REPLACED JUT STATION \$1.93.25 Aug-18 REPLACED JUT STATION \$1.93.25 Aug-18 REPLACED JUT STATION \$1.93.25 Aug-18 CLEANED LIFT STATION \$1.20.5 \$1.20.5 \$1.20.5 \$1.20.5			\$534.60 \$875.36
Augi-T PULLED AND CLEANED LP3 \$80.3. Sep-17 REPLACED FOWER SUPPLY \$7.2.5. Sep-17 REPLACED ATTO STATE \$7.2.5. Sep-17 REPLACED ATTO STATE \$7.2.5. April REPLACED ATTO STATE \$7.2.2. Sep-18 REPLACED STATE STATEON \$1.3.2.7. Sep-18 REPLACED GENERATOR April REPLACED STATEON \$1.3.2.7. Sep-18 REPLACED STATEON \$1.3.2.7. Sep-18 REPLACED STATEON \$1.3.2.7. SEP-18 REPLACED STATEON \$1.3.2.7. SEP-18 REPLACED STATEON \$1.2.2.7. SEP-18 REPL	May-17	CLEANED LIFT STATION	\$803.15
Sep-17 REPLACED POWER SUPPLY Sp-17 REPLACED MERCOID SWITCH Sep-17 REPLACED MERCOID SWITCH Sep-17 REPLACED MERCOID SWITCH Sep-17 REPLACED AUTO DIALER Sep-18 REPLACED AUTO DIALER Sep-18 REPLACED STS Sep-18 REPLACED STS Sep-18 REPLACED STS Sep-18 REPLACED STS Sep-18 REPLACED GENERATOR Sep-18 REPLACED ELOPED EQUIPMENT Sep-18 REPLACED ELOPED EQUIPMENT Sep-18 REPLACED FLOODED EQUIPMENT Sep-18 REPLACED STATION SEp-18 REPLACED STATI			\$550.62
Sep-17 REPLACED MERCOID SWITCH Sepa.3 Sep-17 BY REPLACED MERCOID SWITCH Sep. 3 Sep-17 BY REPLACED ATS Sep. 3 April B REPLACED PLST STATION Sep. 3 Sep			
Dei-TI REPLACED AUTO DIALER Aprils REPLACED ATS Aprils REPLACED ATS May-18 BETURNED RENTAL SYPASS May-18 BETURNED RENTAL SYPASS PRIME Jan-18 WACTORED LIFT STATON Sep-18 REPLACED GENERATOR Jan-18 WACTORED FLOODED COUPMENT Jan-18 WACTORED THOODED COUPMENT May-19 CLEANED LIFT STATON SPE-20 REPLACED AND CELL STATON MAY-19 CLEANED LIFT STATON STATON MAY-19 CLEANED L	Sep-17	REPLACED MERCOID SWITCH	\$569.33
April REPLACED ATS April REPLACED ATS April REPLACED TYST UP BYPASS May-18 REPLACED TYSTAL SYPASS PLAND SEP-18 REPLACED GENERATOR Jan-18 REPLACED GENERATOR Jan-18 REPLACED JRI COLL SEP-18 REPLACED			\$709.56
Ap-16 DEWIRED LPS SET UP BYPASS May-18 RETURBER PRINTAL BYPASS PUMP JAM-19 VACTORED LIFT STATION 3 1352.7 JAM-19 REPLACED AIR CELL May-16 CLEANED LIFT STATION 5 0-20 CLEANED LIFT STATION 5 1-20.7 Nov-21 CLEANED LIFT STATION 5 1-20.5 STATE 5 1-20.5 STATION 5 1-			
Maj-19 MACDRED LIFT STATION Sep-18 REPLACED LIFT STATION Sep-18 REPLACED FIRST STATION Sep-18 REPLACED FIRST STATION Sep-18 REPLACED FIRST STATION Maj-18 CLEANED LIFT STATION Sep-28 REPLACED AIR CELL No22 CLEANED LIFT STATION SEp-28 REPLACED AIR CELL No22 CLEANED LIFT STATION SEP-28 REPLACED AIR CELL No22 CLEANED LIFT STATION SEP-28 REPLACED AIR CELL No23 CLEANED LIFT STATION SEP-28 REPLACED AIR CELL No24 CLEANED LIFT STATION SEP-28 REPLACED AIR CELL No25 CLEANED LIFT STATION SEP-28 REPLACED	Apr-18	DEWIRED LP2 SET UP BYPASS	\$656.50
Sep-18 REPLACED GENERATOR \$37,950.0	May-18	RETURNED RENTAL BYPASS PUMP	\$811.00
Jan-19 REPLACED PLOODED EQUIPMENT \$8,50,00. Apr-19 REPLACED JAIR CELL \$3,00. STA3.8 May-10 CENNED JAIR CELL			\$1,932.74
Ap-19 REPLACED AIR CELL \$73.38 May-19 CLEANED LIFT STATION \$1.423.4 Sep-20 REPLACED AIR STATION \$1.050.6 Nov-21 CLEANED LIFT STATION \$1.205.5	Sep-18	REPLACED GENERATOR	\$37,950.00
Maj-19 CLEANED LIFT STATION	Apr-19	REPLACED AIR CELL	\$733.86
Oct-20 CLEANED LIFT STATION \$1,220.6 Now21 CLEANED LIFT STATION \$1,205.5	May-19	CLEANED LIFT STATION	\$1,428.43
Nov-21 CLEANED LIFT STATION \$1,205.5			\$1,659.37
			\$1,220.64
TOTAL \$76,723.0	1		*.,=====
TOTAL \$76,723.0			
		TOTAL	\$76,723.08

REPAIR	WATER LINE REPAIRS			Jan-18 8010 REBAWOOD - C	\$3,666.96 \$605.33
DATE	ADDRESS	COST \$4,328.75		Jan-18 ATASCA OAKS HYDRANT Jan-18 20015 LEGEND OAKS - C Jan-18 8726 TIMBER VIEW - C Feb-18 1118 PINE GREEN - C	\$3,448.57 \$2,375.25 \$3,106.23
Jan-15 A Feb-15 V	527 PINES PLACE - C TASCOCITA TRACE;ATASCOCITA RD / LAKE HOUSTON;FM 1960	\$1,863.59 \$1,736.47		Feb-18 8603 SUMMIT PINES - C Mar-18 8338 ATASCOCITA LAKE WAY - C	\$2,019.63 \$4,431.94
Mar-15 8	0350 ALLEGRO SHORES - I 338 ATASCOCITA LAKE WAY - C 406 ATASCOCITA LAKE WAY - C	\$1,148.67 \$2,408.44 \$2,491.30		Mar-18 8731 PINES PLACE - C Apr-18 8214 SHOREGROVE - C Apr-18 20503 ATASCOCITA SHORES - C	\$3,431.57 \$8,804.99 \$6,436.23
Jun-15 K	1222 ATASCOCITA PLACE - I INE ECHO;PINE SHORES - C INGS RIVER;ATASCOCITA SHORES -	\$2,135.64 \$4,643.85 \$2,467.00		Apr-18 8019 REBAWOOD - C Apr-18 8331 LAUREL LEAF - C Apr-18 19918 EIGHTEENTH FAIRWAY - C	\$2,935.94 \$1,522.39 \$1,130.34
Jun-15 8	803 LAKE MIST - C 0422 PERRYOAK - C 203 MAGNOLIA GLEN - I	\$57,350.34 \$3,480.62 \$2.861.71		Apr-18 20419 SPOONWOOD - C Apr-18 7814 TWELFTH FAIRWAY - C May-18 8014 PINF CUP - C	\$3,145.69 \$4,227.35 \$3,541.21
Jun-15 2	0315 ARROW COVE - C INF ECHO: PINF SHORES - I	\$3,915.68 \$3,967.68		May-18 19520 PINEHURST TRAIL - C May-18 ATASCA OAKS:FM 1960-C	\$6,334.31 \$3,150.28
Jul-15 C Jul-15 1	0339 ATASCOCITA SHORES - C LEANED AND OPERATED VALVES 9611 PINE CLUSTER - C	\$6,434.08 \$10,293.06 \$1,263.90		May-18 20502 RIVERSIDE PINES - I Jun-18 20007 PINEHURST BEND - I Jun-18 8211 LAKE SHORE VILLA - I	\$1,923.14 \$2,164.48 \$1,868.61
Sep-15 7 Aug-15 8 Aug-15 1	903 DEATON - C 003 HURST FOREST - C 9711 HURSTWOOD - C	\$2,727.43 \$993.98 \$993.98		Jun-18 8710 FM 1980 Jun-18 8710 FM 1980 Jun-18 20283 ATASCOCITA SHORES - I Jun-18 8735 PINES PLACE - I Jun-18 8734 PINES PLACE - C Jun-18 8736 FM 1980 E	\$4,686.21 \$1,517.70 \$1,389.46
Oct-15 2 Oct-15 2 Oct-15 8	0510 SUNNY SHORES - C 0206 ATASCOCITA LAKE 0334 BUNKER BEND - C	\$3,199.05 \$1,366.75 \$7,911.10			\$2,538.19 \$778.31 \$3,458.34
Oct-15 7 Aug-15 8 Oct-15 2	802 HURST FOREST - C 315 SHORE GROVE - C 0543 ATASCOCITA SHORES - C	\$1,788.86 \$514.21 \$3.394.63		Jul-18 8739 PINES PLACE - C Aug-18 8731 PINES PLACE - C Aug-18 20228 SUNNY SHORES - C	\$7,779.47 \$2,620.43 \$4,672.74
Oct-15 8	723 PINES PLACE - C 0506 ATASCOCITA SHORES - C	\$3,747.85 \$3,661.83 \$11,368.97		Aug-18 20607 ATASCOCITA SHORES - C	\$1,502.12 \$2,125.90 \$12,704.48
Sep-15 7 Oct-15 7	0310 SPOONWOOD - C 065 FM 1960 - I 710 HURST FOREST - C	\$1,182.14 \$4,325.73 \$1,691.54		Aug-18 ATASCOCITA SHORES Aug-18 8306 BUNKER BEND - C Aug-18 20015 LEGEN DAKS - C Sept. 18 2023 ACADMIL CO. COVE. C	\$2,266.60 \$2,579.92 \$4,867.77
Oct-15 1 Oct-15 8	906 SHOREVIEW - I 9607 AUTUMN CREEK - C 331 LAUREL LEAF - C	\$2,661.06 \$3,068.52 \$5,227.53		Aug-18 8306 BUNKER BEND - C Aug-18 20015 LEGEN OAKS - C Sep-18 20327 ACAPULCO COVE - C Sep-18 8222 AMBER COVE - C Sep-18 8615 SUMMIT PINES - C	\$4,297.22 \$756.73
Oct-15 6 Oct-15 2	9523 AUTUMN CREEK - C 300 FM 1960 0319 ATASCOCITA SHORES	\$5,442.06 \$9.045.70		Oct-18 8519 REBAWOOD - C Oct-18 20330 ATASCOCITA SHORES - I Oct-18 20320 ATSCOCITA SHORES - C	\$4,589.81 \$5,149.74 \$5,654.12
Oct-15 1 Oct-15 7 Oct-15 8	9606 HURSTWOOD - C 807 BEAVER LAKE - C 930 SHOREVIEW - C 218 AMBER COVE - C	\$2,863.62 \$6,303.04 \$1,034.92 \$1,171.50		Sep-18 8203 AMBER COVE - C Jan-19 20323 ALLEGRO SHORES - C Jan-19 8954 SHIREVIEW - C Jan-19 20526 PERRYOAK - C	\$3,281.84 \$1,426.55 \$3,133.26
Oct-15 8	218 AMBER COVE - C D22 TWELFTH FAIRWAY - C 9703 SWEET FOREST - C D407 SUNNY SHORES - C	\$1,171.50 \$12,269.95 \$1,919.39		Jan-19 20014 FITHGEENTH FAIRWAY - C	\$4,308.30 \$4,679.65 \$2,197.77
Nov-15 2 Nov-15 1 Nov-15 2	0407 SUNNY SHORES - C 9515 GAMBLE OAK - C 0006 LEGEND OAK - C 0339 ALLEGRO SHORES - C	\$2,556.33 \$1,568.42 \$4,049.35		Jan-19 20515 RIVERSIDE PINES - C Dec-18 18918 TOWN CENTER - C Feb-19 8523 ATSCOCITA LAKE - I Feb-19 6909 ATASCOCITA RD - I Mar-19 8510 PINES PLACE - C	\$8,337.57 \$2,681.76
		\$4,935.76 \$1,902.17		Mar-19 19511 SHOREVIEW - I	\$4,981.66 \$2,932.66 \$2,347.55
Nov-15 2	D115 MAGNOLIA BEND - C 218 AMBER COVE - I 0014 EIGHTEENTH FAIRWAY - I	\$1,644.72 \$1,903.00 \$6,256.40		Mar-19 18915 ATASCA OAKS - C Mar-19 7806 BEAVER LAKE - C Mar-19 8247 MAGNOLIA GLEN - I	\$767.27 \$3,399.42 \$1,271.55
Jan-16 1	D115 ATASCOCITA SHORES - I D07 SEVENTEENTH GREEN - C D511 SWEETGUM FOREST - C	\$4,903.00 \$2,936.31 \$2,225.98		MBI-19 8247 MAGNICULA GLEN-1 Apri-19 8343 ATASCOCITA LAKE WAY-1 Apri-19 NINGS PARKWAY-FM 1980 MBI-19 8303 ACAPILLOC OCW -1 - C MBI-19 8346 ATASCOCITA LAKE WAY-C MBI-19 8346 ATASCOCITA LAKE WAY-C JUN-19 1771 FINE CUP-C J	\$5,779.41 \$4,448.37 \$2,789.52
Feb-16 8	502 PINE SHORES - I 0015 PINEHURST BEND - I 230 MAGNOLIA GLEN - C	\$2,102.09 \$556.01 \$1,959.73		may-19 8346 ATASCOCITA LAKE WAY - C May-19 DISTRICT AREA - METER TESTING Jun-19 7711 PINE CUP -C	\$4,363.14 \$12,111.00 \$3,314.00
Feb-16 2 Feb-16 8 Nov-15 2	0510 RIVERSIDE PINES - C 003 HURST FOREST - C 0010 EIGHTEENTH FAIRWAY - I	\$6,046.17 \$4,834.19 \$3,280.48			\$8,023.69 \$2,741.94 \$676.47
Jan-16 8 Mar-16 2	014 PINE CUP - I 0315A SUNNY SHORES - C	\$2,097.78 \$3,048.30 \$2,444.82		Jun-19 6603 ATASCOCITA ROAD - I Jun-19 8307 LAUREL LEAF - I Jul-19 7525 FM 1960 - I Jul-19 8419 PINE SHORES - C	\$1,401.13 \$2,899.79 \$2,832.29
Apr-16 8	300 FM 1960 EAST - C 9619 GAMBLE OAK - C 202 SHOREGROVE - C	\$3,442.58 \$1,601.23 \$940.57		IUL19 KINGS PARKWAY EV., C	\$5,084.61 \$2,641.50 \$3,212.52
May-16 A	9726 SWEET FOREST - I 322 SHOREGROVE - I TASCA OAKS FV - C	\$716.40 \$2,986.82 \$3,146.90		Aug-19 8502 FM 1960 - C Aug-19 8300 FM 1960 - C Aug-19 8742 TIMBER VIEW - C	\$1,322.76 \$10,641.36
May-16 2 May-16 2 May-16 2	0323 ATASCOCITA SHORES - C 0003 PINEHURST PLACE - C 1222 ATASCOCITA PINES - C	\$8,421.19 \$1,603.25		Aug-19 8514 PINES PLACE - C Aug-19 20111 EIGHTEENTH FAIRWAY - I Aug-19 8300 FM 1960 - I	\$4,298.80 \$1,941.12 \$3,996.45
Jun-16 8	202 ARROW COVE - C D15 SEVENTEENTH GREEN - C D623 AUTUMN CREEK - C 722 SUMMIT PINES - I	\$5,925.15 \$2,039.37 \$7,138.91		Sep-19 8603 PINES PLACE - C Oct-19 19703 SWEETGUM FOREST - I Oct-19 20403 WOODSONG - I Oct-19 8026 TWEFLTH FAIRWAY - C	\$5,173.78 \$1,468.25 \$1,072.41
		\$664.23 \$1,042.55 \$2,037.52		Oct-19 8026 TWEFLTH FAIRWAY - C Oct-19 20700 ATASCOCITA SHORES - I Oct-19 SUNNY SHORES - C Oct-19 20230 ATASCOCITA LAKE - C	\$4,164.82 \$1,115.54 \$2,476.59
May-16 7 Jul-16 1 Aug-16 2	9511 NEHOC - I 807 CHERRY PLACE CT - I 815 LAKE MIST COURT - I 9507 AUTUMN CREEK - C 9347 ACAPULCO COVE - C 707 PINE CUP - I 906 SHOPEVIEW - I	\$6,193.83 \$2,703.02 \$3,782.50		Oct-19 19619 PINE CLUSTER - C	\$1,947.71 \$3,702.60 \$2,893.00
		\$1,962.85 \$2,270.74		Oct-19 PINE ECHO - C Oct-19 PINES PLACE - C Nov-19 7011 FM 1960 - C Dec-19 20266 IVY POINT - C	\$27,052.51 \$8.828.37
Oct-16 1	319 SHOREVIEW - I 523 PINES PLACE - C 5919 AUTUMN CREEK - I	\$1,115.74 \$3,078.73 \$1,015.41		Dec-19 20266 IVY POINT - C Dec-19 20123 SUNN Y SHORES - C Dec-19 19514 SANDY SHORE - C	\$3,246.32 \$4,088.15 \$3,340.57
Oct-16 2 Oct-16 8	115 PINE GREEN - C D103 MAGNOLIA BEND - C 322 SHOREGROVE - I	\$1,997.90 \$3,567.03 \$2,416.66 \$2,382.16		Dec-19 20914 ATASCOCITA POINT - C Jan-20 8423 ATSCOCITA LAKE WAY - C Jan-20 20415 WOODSONG - I	\$4,932.70 \$3,494.87 \$2,375.39 \$3.834.88
Nov-16 8 Nov-16 2 Oct-16 6	322 SHOREGROVE - I 122 TWELFTH FAIRWAY - C 1018 PINEHURST PLACE - C 12726 ATASCOCITA ROAD - C 1010 TWELFTH FAIRWAY - C 19918 SWEETGUM FOREST - C	\$969.47 \$3,655.78		Jan-20 04/25 ATS/CUCTIFA EARE WAYT - C Jan-20 8318 BUNKER BEND - C Jan-20 8372 PINES PLACE - C Jan-20 7503 KINGS RIVER - C Jan-20 7503 KINGS RIVER - C Jan-20 7702 PINEHURST SHADOW - C Mar-20 8247 MAGNOLIA GLEN - I	\$5,074.19 \$3,475.19
Nov-16 8 Nov-16 1 Nov-16 2	D10 TWELFTH FAIRWAY - C 9918 SWEETGUM FOREST - C 0015 MAGNOLIA BEND - I	\$3,400.30 \$2,748.21 \$1,653.26		Jan-20 7702 PINEHURST SHADOW - C Mar-20 8247 MAGNOLIA GLEN - i Feb-20 20514 PERRYOAK - I Feb-20 8015 SEVENTEENTH GREEN - C	\$5,211.67 \$1,407.81 \$1,228.68
Nov-16 6 Nov-16 8 Dec-16 7	0015 MAGNOLIA BEND - I 628 FM 1960 EAST - C 111 PINE GREEN - C 910 SEVENTEENTH GREEN - C 0331 ACAPULCO COVE - C	\$3,515.75 \$2,094.02 \$4,720.61 \$4,653.77		Feb-20 8015 SEVENTEENTH GREEN - C Feb-20 19503 ATASCOCITA SHORES - I Mar-20 19907 PINEHURST TRAIL - I Mar-20 20220 ATASCOCITA SHORES - C	\$1,228.68 \$8,899.16 \$3,740.17 \$4,387.88 \$2,887.00
Dec-16 2	0342 ALLEGRO SHORES - C 514 PINFHURST TRAIL - C	\$4,723.76 \$2,468.99		Mar-20 20220 ATASCOCITA SHORES - C Mar-20 8503 PINES PLACE - c Feb-20 20226 ATASCOCITS SHORES - C Apr-20 20507 FOREST STREAM - I	\$3,289.96 \$1.131.41
Dec-16 7 Feb-17 2	406 ATASCOCITA LAKE WAY - C 501 FM 1960 EAST - C 0006 LUCIA - I	\$2,094.11 \$23,597.73 \$2.046.02		Apr-20 19623 HURSTWOOD - I Apr-20 8114 PINE GREEN - c	\$1,533.44 \$1,207.69 \$3,466.05
Ion 17 2	0266 IVY POINT - C 102 TWELFTH FAIRWAY - C 319 LAUREL LEAF - C	\$2,705.39 \$735.54 \$4,390.59		Apr-20 8502 PINES PLACE - I May-20 7811 TAMARRON COURT - C May-20 19510 SWEETGLIM FOREST - C	\$1,961.91 \$8,874.93 \$3,317.36
Mar-17 2 Mar-17 8	0010 FAWN HOLLOW - C 739 PINES PLACE - C 9926 EIGHTEENTH FAIRWAY - I	\$2,341.45 \$6,007.08 \$2,120.55		May-20 20410 PERRYOAK - I May-20 8707 PINES PLACE - I May-20 20119 ATASCOCITA SHORES - I	\$1,679.26 \$2,152.24 \$3,768.72
Apr-17 1	9510 SUNCOVE -C B19 PINES PLACE - C D335 ACAPULCO COVE - I	\$2,603.08 \$2,353.85 \$2,286.13		May-18 1 NOBLE RUN - I May-20 8407 PINE SHORES - C May-20 20080 SUNNY SHORES - C	\$513.87 \$1,706.43 \$3,083.68
May-17 8 May-17 7	323 LAUREL LEAF - C B15 MAGNOLIA COVE CT 750 FM 1960 E	\$3,258.79 \$2,803.37 \$913.13		Jun-20 7821 FM 1960 E - C Jul-20 20246 ATASCOCITA LAKE - C Aug-20 19710 SWEET FOREST - I	\$1,207.69 \$3,052.98 \$3,219.16
Jun-17 8 Jun-17 2	BIT PINE SHORES DR BIT PINE SHORES DR BIT PINE SHORES DR BIT SHORES PLACE DR - C	\$768.65 \$2,153.64 \$3,545.23		Jul-20 20406 DAWN MIST - I Aug-20 21102 ATASCOCITA PINES - C Aug-20 20510 RIVERSIDE PINES - C	\$1,600.83 \$3,048.76 \$2,261.27
Jun-17 7	735 PINES PLACE DR - C 411 FM 1960 E D323 SUNNY SHORES - I EPAIRED 7 COMMERCIAL METERS	\$1,692.04 \$1,118.25		Aug-20 8007 TWELFTH FAIRWAY - C Aug-20 19298 W LAKE HOUSTON - I	\$3,812.63 \$3,330.52
Jul-17 R May-17 N	EPAIRED 5 COMMERCIAL METERS IATERIALS FOR 16 VALVES	\$2,794.00 \$577.50 \$17,811.55		Aug-20 20510 PERRYOAK - C Sep-20 20338 ATASCOCITA SHORES - C Sep-20 FM 1960	\$6,813.24 \$9,314.38 \$5,203.91
Jul-17 7 Aug-17 8	ISTALLED INTERCONNECT VALVE 915 DEATON - I 018 PINE CUP DR	\$11,438.22 \$999.10 \$955.98		Sep-20 20518 FOREST STREAM - C Sep-20 8338 BUNKER BEND - I Oct-20 19818 SWEETGUM FOREST - C	\$9,852.50 \$2,255.06 \$4,106.41
Aug-17 2 Sep-17 8 Sep-17 8	0310 Arrow Cove Dr 323 REBAWOOD - C 026 SEVENTEENTH GREEN - I	\$1,036.75 \$10,216.71 \$2,266.92		Oct-20 8003 SEVENTEENTH GREEN - C Oct-20 8002 TWELFTH FAIRWAY - I Oct-20 8300 FM 1980 - C	\$4,457.91 \$2,493.66 \$2,290.03
Sep-17 7 Oct-17 8 Oct-17 8	807 CHERRY PLACE CT - C 930 SHORE VIEW - C 723 PINES PLACE - C	\$9,872.10 \$1,493.69 \$2,539.85		Oct-20 FM 1960 Nov-20 8311 ATASCOCITA LAKE - I Dec-20 20319 SPOONDWOOD - I	\$18,984.35 \$3,494.13 \$2,915.18
Oct-17 8 Oct-17 2	030 TWELFTH FAIRWAY - C 0422 WOODSONG - C 9611 PINE ECHO - C	\$3,143.95 \$1,668.37 \$7,316.28		Jan-21 20110 ATASCOCITA LAKE - I Feb-21 18918 TOWN CENTER - C Feb-21 8722 TIMBER VIEW - C	\$2,994.38 \$1,893.55 \$4,492.50
Oct-17 2 Jul-17 8	0510 PERRYOAK - C 300 FM 1960 METER 610 TIMBER VIEW - C	\$1,507.52 \$9,362.10 \$2,079.00		Feb-21 8019 SEVENTEENTH GREEN - C Feb-21 7806 MAGNOLIA COVE - I Mar-21 7625 FM 1960 E - C	\$5,775.22 \$1,442.50 \$14,305.99
Oct-17 8 Nov-17 2	410 BUNKER BEND - C 0430 PERRYOAK-C	\$2,578.62 \$8,210.09 \$2,139.33		Mar-21 8411 FM 1960 - C Mar-21 7710 I AGO VISTA - I	\$1,155.64 \$3,425.63
Dec-17 A Dec-17 A Dec-17 R	INGS PARKWAY - HYDRANT - TASCA OAKS - HYDRANT TASCA OAKSIKINGS PARKWAY - HYDRA 423 REBAWOOD - C D419 ATASCOCITA SHORES	\$2,139.33 \$748.31 \$3,731.55 \$4,573.32 \$2,359.29		Mar-21 8215 AMBER COVE - C Mar-21 19240 W LAKE HOUSTON Apr-21 7214 FM 1960 Apr-21 FM 1960	\$4,616.04 \$2,836.16 \$6,558.36 \$15,726.20
Dec-17 2	0419 ATASCOCITA SHORES	\$2,359.29		Apr:21 7214 FM 1960 Apr:21 FM 1960 May:21 19211 W LAKE HOUSTON May:21 7501 FM 1960 May:21 77417 FM 1960 May:21 7417 FM 1960 May:21 7417 FM 1960	\$15,726,20 \$10,233,38 \$4,346,71 \$1,704.52 \$24,526,57
				May-21 7811 LAKE MIST - C May-21 7417 FM 1960 Jun-21 FM 1960 Jul-21 20307 SUNNY SHORES - I Jul-21 7126 FM 1960	\$24,526.57 \$1,112.55 \$1,237.82 \$2,598.11 \$2,840.99
				Jul-21 20307 SUNNY SHORES - I Jul-21 7126 FM 1960 Jun-21 FM 1960 - 2585563 Jul-21 8602 FM 1960 Jul-21 7711 LAGO VISTA - C	\$2,598.11 \$2,840.99 \$1,266.71 \$1,193.96 \$3,852.26
				Jul-21 6300 KINGS PARKWAY Jun-21 FM 1960 - BURGER KING	\$1,430.00 \$4,963.47
				Jun-21 FM 1960 - PANDA EXPRESS Jun-21 FM 1960 - MCDONALDS	\$2,648.97 \$3,291.97 \$21,794.23
				Jul-21 FM 1980 - 2594541 Aug-21 20214 ATASCOCITA LAKE - I Aug-21 6924 FM 1980 C Aug-21 6721 FM 1980 - C Jul-21 6300 FM 1980 - C	\$21,794.23 \$3,337.85 \$5,161.89 \$3,075.58
				Aug-21 8727 FM 1960 -C	\$1,148.58 \$1.867.67
				Sep-21 7130 FM 1960 - C Oct-21 19300 W LAKE HOUSTON - C Sep-21 19911 SWEETGUM FORET - C	\$1,019.78 \$5,678.55 \$4,143.90
				Sep-21 8123 17TH GREEN - I Oct-21 7927 FM 1960 EAST - C Nov-21 7811 FM 1960 EAST - C	\$1,870.59 \$4,477.16 \$5,720.81
				Nov-21 8114 REBAWOOD - I Nov-21 8110 REBAWOOD - C Oct-21 7041 FM 1980 F - C	\$1,692.97 \$1,055.27 \$1,963.92
				Nov-21 KROGER - INSTALL VALVE Jan-22 8306 BUNKER BEND - I	\$17,056.33 \$2,877.33
	OTAL	\$384,808.40	ı	GRAND TOTAL	\$1,550,842.35

HARRIS COUNTY MUNICIPAL UTILITY DISTRICT NO. 132 HISTORICAL MAJOR MAINTENANCE SUMMARY Expenses \$2000 and Over Jan-22

WATER PLANT #1						
REPAIR						
DATE	DESCRIPTION	COST				
Jun-15 REPLA	CED MERCOID SWITCH	\$975.87				
Jul-15 REPLA	CED AIR LINE	\$600.49				
Jun-15 INSTAL	LED WELL LOANER MOTOR	\$1,320,23				
Nov-15 REPAIR	RED WELL 1	\$53,468.64				
Jun-16 REPLA	CED 12" CHECK VALVE	\$3,424.14				
Sep-16 CLEAN	GST 1	\$15,892.56				
Sep-16 REPAIR	RED ATS	\$4,949.32				
Aug-17 CLEAN	ED THE GST	\$4,770.49				
Sep-17 CLEAN	ED GST AND HPT	\$6,234.49				
Aug-17 REPLA	CED BP CONTACTS & WP2	\$6,923.54				
Sep-17 REPLA	CED WELL MOTOR	\$42,445.70				
Dec-17 CLEAN	ED GST 1, HPT 1 AND 3	\$3,054.39				
Jun-18 CLEAN	ED GST 2	\$5,101.70				
	CED AIR COMPRESSOR BELT	\$2,257.20				
Dec-18 REPLA	CED SOFT START	\$10,621.02				
Jan-19 REPAIR	RED WELL MOTOR	\$29,801.20				
Jan-19 REPAIR	RED WELL MOTOR	\$29,801.20				
Jun-19 REPLA	CED BLEACH PUMP	\$2,400.00				
Jul-19 INSTAL	LED BACKUP BLEACH PUMP	\$2,400.00				
Aug-19 REPLA	CED SOIL FROM BLEACH LEAK	\$2,453.95				
Oct-19 CALIBR	ATE PLC	\$2,878.74				
May-20 REPAIR	R BP 4	\$17,385.50				
May-20 REPAIR	R GENERATOR EXHAUST	\$3,755.30				
Jan-21 GENER	ATOR RENTAL	\$9,026.56				
TOTAL		\$261.942.23				

	WATER DLANT #2	
REPAIR	WATER PLANT #2	
DATE	DESCRIPTION	COST
Jun-15 F	REPLACED BOOSTER PUMP 2 BREAKEF	\$5.977.91
	REPLACED WELL MOTOR	\$32,302,60
	REPAIRED WELL METER	\$4,364.80
Feb-16 F	REPAIRED BOOSTER PUMP MOTOR 1	\$4,199,53
Nov-15 F	REPLACED GENERATOR TRANSFER SWITC	\$18,063.27
Dec-16 F	REPAIRED BP MOTOR 3	\$5,696.21
Feb-17 F	REINSTALLED BP MOTOR 1	\$3,631.57
	/ACTORED AND CLEANED GST	\$3,995.07
	PUCHASED CONTROL TRANSFORMER	
	REPLACED BOOSTER PUMP 3 STARTEF	
	REPLACED BP MOTOR 1	\$5,992.59
	REPAIR BP2	\$5,041.69
	REPLACED 12" GATE VALVE	\$3,749.19
	PURCHASED AIR RELEASE VALVE	\$2,490.40
	GLEANED GST 2	\$4,950.00
	REPLACED BLEACH PUMP	\$2,400.00
	NSTALLED BACKUP BLEACH PUMP	
	REPAIR AIR RELEASE VALVE	\$3,462.13
	NSTALL SURGE PROTECTION	\$2,964.07
	REPLACED GST LEVEL GAUGE	\$3,365.61
Sep-21 F	REPLACED GATE VALVE BOLTS BP2	\$2,066.60
1	TOTAL	\$117,739.78

	LIFT STATION #1	
REPAIR		
DATE	DESCRIPTION	COST
Apr-16	DERAGGED LIFT PUMPS	\$2,080.85
Jul-16	CLEANED LIFT STATION	\$28,429.56
	PURCHASE LIFT PUMPS	\$85,987.55
	REPLACED BREAKERS AND OVERLOADS	\$6,292.44
	CLEANED LIFT STATION AFTER HURRICANE	\$9,682.83
	REPLACED VENT	\$2,133.56
	CLEANED LIFT STATION	\$5,459.65
Oct-18	INSTALLED CONTROL PANEL EXHAUST FAN	\$2,303.94
Nov-18	REPAIRED RAILS	\$2,661.12
Nov-18	INSTALLED SOFT START	\$2,792.44
Jan-19	REPAIRED LIFT PUMP 2	\$17.500.57
Apr-19	REPAIRED LP 1	\$18,168.47
May-19	CLEANED GREASE FROM LIFT STATION	\$25,808.13
Aug-19	REMOVE RAGS FROM LP3	\$1,278.65
Aug-19	CLEANED GREASE FROM LIFT STATION	\$13,191.49
Aug-19	REPLACED LP3 CONTACTS	\$1,722.82
Dec-19	REPAIRED LP2 CHECK VALVE	\$2,761.35
	ADDITIONAL LS CLEANING	\$6,068.09
	PURCHASED/INSTALLED MIXERS	\$22,241.95
	REPAIRED LP 1	\$24,109.38
	INSTALLED RENTAL GENERATOR	\$10,441.80
	CLEANED LS	\$8,764.38
	CLEANED LS	\$10,369.09
	GENERATOR RENTAL	\$15,552.90
	GENERATOR RENTAL	\$8,023.40
	GENERATOR RENTAL	\$3,285.34
	GENERATOR RENTAL	\$8,023.40
	INSTALLED NEW VFD LP 3	\$5,473.63
	CLEANED LS GENERATOR RENTAL	\$9,270.77 \$8,023.40
	CLEANED AND REPAIRED GUIDE RAILS	\$8,023.40 \$2,750.00
	GENERATOR RENTAL	\$2,750.00 \$4,217.95
	CLEANED LS	\$6,050.84
	REPLACED CHECK VALVE 1	\$5,678.55
	GENERATOR RENTAL	\$4,217.96
	GENERATOR RENTAL	\$2,367.19
	REBUILT GENERATOR	\$33,643,72
	GENERATOR RENTAL	\$4,011.70
	TOTAL	\$337,111.75

	LIFT STATION #2	
REPAIR DATE	DESCRIPTION	COST
Apr-18 REP	LACED ATS	\$5,081.63
Jun-18 REP	\$12,164.02	
Jun-18 CLE	\$2,246.24	
Sep-18 REP	LACED GENERATOR	\$37,950.00
May-19 CLE	\$2,020.88	
TOT	AL	\$57,441.89

REPAIR DATE DESCRIPTION COST Nov-15 REPAIRED LP1 \$5,38 Apr-18 REPLACED ATS \$5,08 Sep-18 REPLACED GENERATOR \$37,98 Jan-19 REPLACED FLOODED EQUIPMENT \$8,50	57.65 31.63
Nov-15 REPAIRED LP1 \$5,38 Apr-18 REPLACED ATS \$5,08 Sep-18 REPLACED GENERATOR \$37,98	57.65 31.63
Apr-18 REPLACED ATS \$5,08 Sep-18 REPLACED GENERATOR \$37,98	31.63
Sep-18 REPLACED GENERATOR \$37,95	
	50 00
Jan-19 REPLACED FLOODED EQUIPMENT \$8,50	
	00.00
TOTAL \$56.8t	20.28

	WATER LINE REPAIRS		
REPAIR DATE	ADDRESS	COST	
Jun-15 Jun-15 Jun-15 Jun-15	8627 PINES PLACE - C 21222 ATASCOCITA PLACE - I PINE ECHO; PINE SHORES - C KINGS RIVER; ATASCOCITA SHORES - I 7803 LAKE MIST - C 20422 PERRYOAK - C	\$4,328.75 \$2,135.64 \$4,643.85 \$2,467.00 \$57,350.34 \$3,480.62	
Jun-15 Jun-15 Jun-15 Jul-15 Jul-15	8203 MAGNOLIA GLEN - I 20315 ARROW COVE - C PINE ECHO;PINE SHORES - I 20339 ATASCOCITÁ SHORES - C CLEANED AND OPERATED VALVES	\$2,861.71 \$3,915.68 \$3,967.68 \$6,434.08 \$10,293.06	
Sep-15 Oct-15 Oct-15 Oct-15 Oct-15	8406 ATASCOCITA LAKE WAY - C 7903 DEATON - C 7710 HURST FOREST - C 20510 SUNNY SHORES - C 20206 ATASCOCITA LAKE 8334 BUNKER BEND - C	\$2,491.30 \$2,727.43 \$4,325.73 \$3,199.05 \$1,366.75 \$7,911.10	
Oct-15 Oct-15 Sep-15 Oct-15 Oct-15	20543 ATASCOCITA SHORES - C 8723 PINES PLACE - C 20506 ATASCOCITA SHORES - C 20310 SPOONWOOD - C 8331 LAUREL LEAF - C 6300 FM 1960 EAST	\$3,394.63 \$3,747.85 \$3,661.83 \$11,368.97 \$3,068.52 \$5,442.06	
Oct-15 Nov-15 Oct-15 Oct-15 Nov-15	20319 ATASCOCITA SHORES 8022 TWELFTH FAIRWAY - C 20407 SUNNY SHORES - C 19523 AUTUMN CREEK - C 19607 AUTUMN CREEK - C 20006 LEGEND OAK - C	\$9,045.70 \$12,269.95 \$2,556.33 \$5,227.53 \$2,661.06 \$4,049.35	
Nov-15 Dec-15 Jan-16 Nov-15 Feb-16	20339 ALLEGRO SHORES - C 20014 EIGHTEENTH FAIRWAY - I 20115 ATASCOCITA SHORES - I 8007 SEVENTEENTH GREEN - I 8002 PINE SHORES - I 20510 RIVERSIDE PINES - C	\$4,935.76 \$6,256.40 \$4,903.00 \$2,083.81 \$2,102.09 \$6,046.17	
Nov-15 Jan-16 Jan-16 Dec-15 Jan-16	8003 HURST FOREST - C 20010 EIGHTEENTH FAIRWAY - I 19511 SWEETGUM FOREST - C 8014 PINE CUP - I 8300 FM 1960 EAST - C 8007 SEVENTEENTH GREEN - C	\$4,834.19 \$3,280.48 \$2,225.98 \$2,097.78 \$2,444.82 \$2,936.31	
Mar-16 May-16 May-16 Mar-16 Jun-16	19619 GAMBLE OAK - C 20315A SUNNY SHORES - C ATASCA OAKS FV - C 20323 ATASCOCITA SHORES - C 20032 PINEHURST PLACE - C 8202 ARROW COVE - C	\$3,442.58 \$3,048.30 \$2,986.82 \$3,146.90 \$8,421.19 \$5,925.15	
May-16 Jul-16 Jul-16 Jul-16 Oct-16	7807 CHERRY PLACE CT - I 7815 LAKE MIST COURT - I 8015 SEVENTEENTH GREEN - C 19823 AUTUMN CREEK - C 199672 AUTUMN CREEK - C 20347 ACAPULCO COVE - C 823 2NIES DI ACE C	\$2,037.52 \$6,193.83 \$2,039.37 \$7,138.91 \$2,703.02 \$3,782.50	
Oct-16 Oct-16 Nov-16 Nov-16 Nov-16	8623 PINES PLACE - C 20103 MAGNOLIA BEND - C 6725 ATASCOCITA ROAD - C 8010 TWELFTH FAIRWAY - C 8111 PINE GREEN - C 19918 SWEETGUM FOREST - C 6626 FM 1960 EAST - C	\$3,078.73 \$3,567.03 \$3,655.78 \$3,400.30 \$2,094.02 \$2,748.21 \$3,515.75	
Dec-16 Dec-16 Dec-16 Dec-16 Feb-17	0020 PW 1900 CAST - C 7910 SEVENTEENTH GREEN - C 20341 ACAPULCO COVE - C 20342 ALLEGRO SHORES - C 7501 FM 1960 EAST - C 20006 LUCIA - I 8319 LAUREL LEAF - C	\$3,515.75 \$4,720.61 \$4,653.77 \$4,723.76 \$23,597.73 \$2,046.02 \$4,390.59	
Jan-17 Mar-17 Mar-17 Apr-17 May-17	20266 IVY POINT - C 20010 FAWN HOLLOW - C 8739 PINES PLACE - C 19510 SUNCOVE - C 20335 ACAPULCO COVE - I 8323 LAUREL LEAF - C	\$2,705.39 \$2,341.45 \$6,007.08 \$2,603.08 \$2,286.13 \$3,258.79	
May-17 Jun-17 Jun-17 Jul-17 May-17 Jul-17	7815 Magnolia Cove Ct 8735 PINES PLACE DR - C 20411 Spoonwood Dr REPAIRED 7 COMMERCIAL METERS MATERIALS FOR 16 VALVES INSTALLED INTERCONNECT VALVE	\$2,803.37 \$3,545.23 \$2,153.64 \$2,794.00 \$17,811.55 \$11,438.22	
May-17 May-17 Jun-17 Sep-17 Sep-17	19611 PINE ECHO DR INSTALLED 16-INCH VALVE 7351 FM 1960 INSTALLED 16-INCH INSTA-VALVE 72151 FM 1960 INSTALLED 2' IRR SHORT TAP AND METER 8323 REBAWOOD - C 8026 SEVENTEENTH GREEN - I 7807 CHERRY PLACE CT - C	\$3,661.53 \$8,627.16 \$37,291.88 \$3,000.00 \$10,216.71 \$2,266.92	
May-17 Oct-17 Jul-17 Oct-17 Oct-17 Oct-17 Nov-17 Dec-17	8619 PINES PLACE - C 19611 PINE ECHO - C 8300 FM 1960 METER 8610 TIMBER VIEW - C 8410 BUNKER BEND - C 8030 TWELFTH FAIRWAY - C 20430 PERRYOAK-C 8423 REBAWOOD - C	\$9,872.10 \$2,353.85 \$7,316.28 \$9,362.10 \$2,079.00 \$2,578.62 \$3,143.95 \$8,210.09 \$4,573.32	
Oct-17	8723 PINES PLACE - C 20419 ATASCOCITA SHORES	\$2,539.85 \$2,359.29	
		A- 06	
	TOTAL	\$530,799.31	

	•• ••• ••
Jan-18 8010 REBAWOOD - C	\$3,666.96
Jan-18 20015 LEGEND OAKS - C	\$1,313.40
Feb-18 8118 PINE GREEN - C	\$3,106.23 \$2,019.63
Feb-18 8603 SUMMIT PINES - C Jan-18 8726 TIMBER VIEW - C	\$2,375.25
Mar-18 8338 ATASCOCITA LAKE WAY - C	\$4,431.94
Apr-18 8214 SHOREGROVE - C	\$8,804.99
Apr-18 8019 REBAWOOD - C	\$2,935.94
Apr-18 20419 SPOONWOOD - C	\$3,145.69
Apr-18 7814 TWELFTH FAIRWAY - C	\$4,227.35
May-18 8014 PINE CUP - C	\$3,541.21
May-18 19520 PINEHURST TRAIL - C	\$6,334.31
May-18 ATASCA OAKS;FM 1960-C	\$3,150.28
Mar-18 8731 PINES PLACE - C	\$3,431.57
Jun-18 20007 PINEHURST BEND - I	\$2,164.48
Jun-18 8710 FM 1960	\$4,686.21
Apr-18 20503 ATASCOCITA SHORES - C	\$6,436.23
Aug-18 20019 SWEETGUM FOREST - I	\$3,458.34
Jul-18 8739 PINES PLACE - C	\$7,779.47
Aug-18 20228 SUNNY SHORES - C	\$4,672.74
Aug-18 7806 PINE GREEN - C	\$2,125.90
Aug-18 ATASCOCITA SHORES	\$12,704.48
Aug-18 8306 BUNKER BEND - C	\$2,266.60
Aug-18 20015 LEGEN OAKS - C	\$2,579.92
Sep-18 8222 AMBER COVE - C	\$4,297.22
Sep-18 20327 ACAPULCO COVE - C	\$4,867.77
Sep-18 8203 AMBER COVE - C	\$3,181.84
Oct-18 8519 REBAWOOD - C	\$4,589.81
Oct-18 20330 ATASCOCITA SHORES - I	\$5,149.74
Oct-18 20320 ATSCOCITA SHORES - C	\$5,654.12
Jan-19 8954 SHIREVIEW - C	\$3,133.26
Jan-19 20526 PERRYOAK - C	\$4,308.30
Jan-19 20014 EITHGEENTH FAIRWAY - C	\$4,679.65
Dec-18 18918 TOWN CENTER - C	\$8,337.57
Mar-19 19511 SHOREVIEW - I	\$2,347.55
Mar-19 7806 BEAVER LAKE - C Jan-19 20515 RIVERSIDE PINES - C	\$3,399.42
Mar-19 8510 PINES PLACE - C	\$2,197.77 \$2,932.66
Apr-19 8343 ATASCOCITA LAKE WAY - I	\$5,779.41
Apr-19 KINGS PARKWAY;FM 1960	\$4,448.37
May-19 8303 ACAPULCO COVE - I May-19 8346 ATASCOCITA LAKE WAY - C	\$2,789.52
May-19 DISTRICT AREA - METER TESTING	\$4,363.14 \$12,111.00
Jun-19 7711 PINE CUP -C	\$3,314.00
Jun-19 8019 SEVENTEENTH GREEN - C	\$8,023.69
Jun-19 20007 EIGHTEENTH FAIRWAY - I	\$2,741.94
Jun-19 8307 LAUREL LEAF - I	\$2,899.79
Jul-19 7525 FM 1960 - I	\$2,832.29
Jul-19 8419 PINE SHORES - C	\$5,084.61
Jul-19 KINGS PARKWAY FV - C	\$2,641.50
Aug-19 8742 TIMBER VIEW - C	\$10,641.36
Sep-19 8603 PINES PLACE - C	\$5,173.78
Aug-19 8514 PINES PLACE - C	\$4,298.80
Oct-19 8026 TWEFLTH FAIRWAY - C	\$4,164.82
Oct-19 SUNNY SHORES - C	\$2,476.59
Oct-19 PINE ECHO - C	\$2,893.00
Oct-19 PINES PLACE - C	\$27,052.51
Nov-19 7011 FM 1960 - C	\$8,828.37
Dec-19 19514 SANDY SHORE - C	\$3,340.57
Dec-19 20914 ATASCOCITA POINT - C	\$4,932.70
Dec-19 20123 SUNN Y SHORES - C	\$4,088.15
Jan-20 8423 ATSCOCITA LAKE WAY - C	\$3,494.87
Jan-20 20415 WOODSONG - I	\$2,375.39
Jan-20 8727 PINES PLACE - I	\$4,031.01
Jan-20 7503 KINGS RIVER - C	\$3,475.19
Jan-20 7702 PINEHURST SHADOW - C	\$5,211.67
Feb-20 8015 SEVENTEENTH GREEN - C	\$8,899.16
Feb-20 19503 ATASCOCITA SHORES - I	\$3,740.17
Jan-20 8318 BUNKER BEND - C	\$3,834.88
Dec-19 20266 IVY POINT - C	\$3,246.32
Jan-20 8727 PINES PLACE - C	\$5,074.19
Mar-20 20220 ATASCOCITA SHORES - C	\$2,887.00
Mar-20 8503 PINES PLACE - c	\$3,289.96
Apr-20 8114 PINE GREEN - c	\$3,466.05
May-20 7811 TAMARRON COURT - C	\$8,874.93
May-20 19510 SWEETGUM FOREST - C	\$3,317.36
May-20 8707 PINES PLACE - I	\$2,152.24
May-20 20119 ATASCOCITA SHORES - I	\$3,768.72
May-20 20080 SUNNY SHORES - C	\$3,083.68
Jul-20 20246 ATASCOCITA LAKE - C	\$3,052.98
Aug-20 19710 SWEET FOREST - I	\$3,219.16
Aug-20 21102 ATASCOCITA PINES - C	\$3,048.76
Aug-20 20510 RIVERSIDE PINES - C	\$2,261.27
Aug-20 8007 TWELFTH FAIRWAY - C	\$3,812.63
Aug-20 19298 W LAKE HOUSTON - I	\$3,330.52
Aug-20 20510 PERRYOAK - C	\$6,813.24
Sep-20 20338 ATASCOCITA SHORES - C	\$9,314.38
Sep-20 FM 1960	\$5,203.91
Sep-20 20518 FOREST STREAM - C Sep-20 8338 BUNKER BEND - I	\$9,852.50
Oct-20 19818 SWEETGUM FOREST - C	\$2,255.06 \$4,106.41
Oct-20 8003 SEVENTEENTH GREEN - C	\$4,457.91
Oct-20 8002 TWELFTH FAIRWAY - I	\$2,493.66
Oct-20 8300 FM 1960 - C Oct-20 FM 1960	\$2,290.03
Nov-20 8311 ATASCOCITA LAKE - I	\$18,984.35 \$3,494.13
Dec-20 20319 SPOONWOOD - I	\$2,915.18
Jan-21 20110 ATASCOCITA LAKE - I	\$2,994.38
Feb-21 8722 TIMBER VIEW - C Mar-21 7625 FM 1960 E - I	\$4,492.50
Mar-21 7710 LAGO VISTA - I	\$3,101.73 \$3,425.63
Mar-21 8215 AMBER COVE - C Mar-21 19240 W LAKE HOUSTON Apr-21 7214 FM 1960	\$4,616.04 \$2,836.16
Apr-21 7214 FM 1960	\$6,558.36
Apr-21 FM 1960	\$15,726.20
Feb-21 8019 SEVENTEENTH GREEN - C	\$5,775.22
May-21 19211 W LAKE HOUSTON	\$10,233.38
May-21 7501 FM 1960	\$4,346.71
Júl-21 7711 LAGO VISTA - C	\$3,852.26
Aug-21 20214 ATASCOCITA LAKE - I	\$3,337.85
Aug-21 6924 FM 1960 C	\$5,161.89
Aug-21 6721 FM 1960 - C	\$3,075.58
May-21 7811 LAKE MIST - C	\$24,526.57
Oct-21 19300 W LAKE HOUSTON - C Sep-21 19911 SWEETGUM FORET - C Oct-21 7927 FM 1960 EAST - C	\$5,678.55 \$4,143.90
Oct-21 7927 FM 1960 EAST - C Nov-21 7811 FM 1960 EAST - C	\$4,477.16
Nov-21 KROGER - INSTALL VALVE	\$5,720.81 \$17,056.33
Jan-22 8306 BUNKER BEND - I	\$2,877.33
TOTAL	\$1 125 200 42
TOTAL	\$1,135,298.43

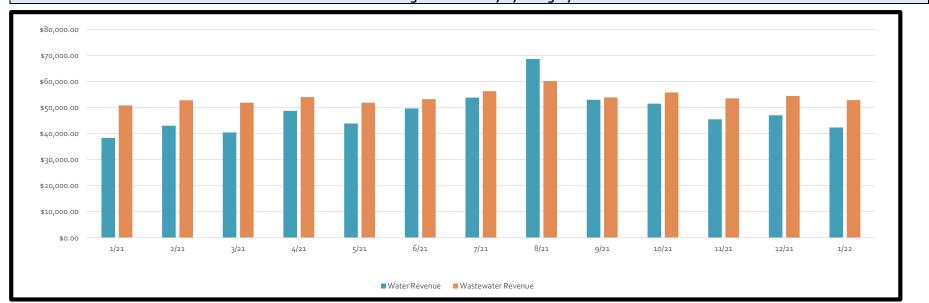
	SEWER LINE REPAIRS	
REPAIR		
DATE	ADDRESS	COST
Apr-15 19703 FA	IRWAY ISLAND - C	\$2,860.00
Jun-15 20019 SV	/EETGUM FOREST - C	\$4,083.24
Jun-15 7803 LAK	E MIST - C	\$3,085.06
Oct-15 GOLF CO	URSE STORM LINE	\$9,459.68
Nov-15 20314 AL	LEGRO SHORES - C	\$5,720.33
Nov-15 20511 PE	RRYOAK - C	\$3,025.0
Oct-15 8307 REE	BAWOOD - C	\$8,307.75
Nov-15 8218 AME	BER COVE - I	\$2,731.4
Dec-15 20014 EIG	GHTEENTH FAIRWAY - C	\$37,580.5
Nov-15 20014 EIG	GHTEENTH FAIRWAY - C	\$3,200.8
Jun-16 LIFT STA	TION 1	\$2,453.9
Jun-16 PURCHA	SED 18" CHECK VALVE	\$14,522.39
Jun-16 8307 REE	BAWOOD - I	\$3,090.5
Jul-16 7907 PIN	E GREEN - I	\$2,223,10
Jul-16 GIS Surve	ev	\$5,780.0
Aug-16 GIS Surve	ev	\$7,760.0
Sep-16 GIS Surve	ev	\$2,760.0
Jan-17 8314 BUN		\$3,502.4
Jan-17 20303 SF		\$2,626,8
	IRWAY ISLAND - C	\$4,876.6
Mar-17 20303 SF		\$2,531.2
Feb-17 8314 BUN		\$2,750.0
	ASCOCITA SHORES - C	\$2,750.0
May-17 20303 SF		\$2,026.20
	NGS RIVER POINT	\$6.100.0
	NGS RIVER POINT	\$4.535.5
Dec-17 8318 BUN		\$38,222.12
May-18 8731 PIN		\$9.578.1
Aug-18 8743 PIN		\$5,679.0
Jan-19 SUNNY S		\$7,579.12
M 40 04040 KI	IOO DIVED DOINT	\$8.863.25
Jun-19 SUNNY S	HORES;COUNTRY CLUB	\$59,876.30
Jun-19 COUNTR	Y CLUB	\$6,291.90
Aug-18 TWELET	H FAIRWAY;FAIRWAY ISLAND	\$4.988.50
	AREA - TV STORM LINES	\$3,834,36
	ES PLACE - SEWER MAIN	\$68,934.42
Nov-19 7927 FM		\$4,380.77
Oct-20 8338 BUN		\$2,735.15
Dec-20 8006 FM		\$3,698.90
Jan-21 8415 PIN		\$4,245.43
Jan-21 20402 PE		\$4,371.3
Mar-21 8730 TIM		\$3,310.67
Mar-21 7625 FM		\$14,305.99
TOTAL	.000 2 0	\$386.932.10



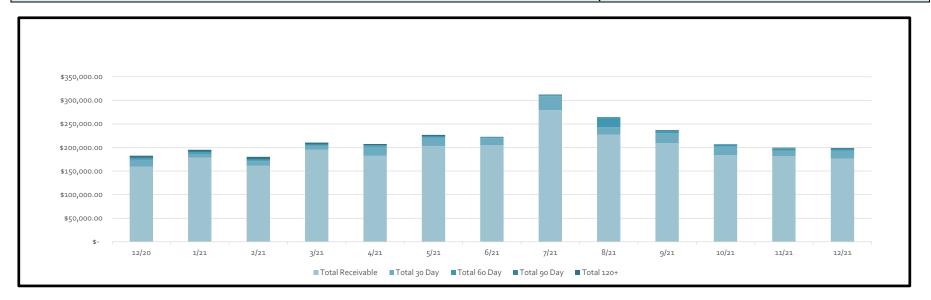
Billing Summary

Description	Jan-21	Jan-22
Number of Accounts Billed	1927	1932
Avg Water Use for Accounts Billed in gallon	9,307	10,160
Total Billed	\$ 151,796	\$ 171,416
Total Aged Receivables	\$ 7 , 276	\$ 5,182
Total Receivables	\$ 159,072	\$ 176,598

12 Billing Month History by Category



12 Month Accounts Receivable and Collections Report



Date	Total Receivable	Total 30 Day	Total 6o Day	Total 90 Day	Total 120+
12/20	\$ 159,072.11	\$ 14,742.33	\$ 2,917.17	\$ 2,216.63	\$ 3,496.98
1/21	\$ 178,362.15	\$ 7,863.54	\$ 3,628.70	\$ 1,448.96	\$ 3,886.01
2/21	\$ 161,052.36	\$ 9,511.84	\$ 2,541.39	\$ 2,078.68	\$ 5,178.28
3/21	\$ 195,018.61	\$ 8,321.57	\$ 1,640.85	\$ 1,751.48	\$ 3,551.58
4/21	\$ 182,130.84	\$ 19,828.14	\$ 1,834.91	\$ 671.60	\$ 2,966.88
5/21	\$ 203,480.29	\$ 17,338.39	\$ 2,454.91	\$ 1,234.54	\$ 2,261.96
6/21	\$ 204,555.19	\$ 15,069.71	\$ 1,673.91	\$ 634.49	\$ 803.40
7/21	\$ 279,055.98	\$ 29,947.72	\$ 1,240.82	\$ 703.37	\$ 1,293.96
8/21	\$ 227,040.36	\$ 16,192.74	\$ 19,280.12	\$ 531.45	\$ 1,401.04
9/21	\$ 209,399.57	\$ 21,150.49	\$ 3,748.33	\$ 1,637.04	\$ 945.19
10/21	\$ 183,740.97	\$ 18,647.17	\$ 3,159.68	\$ 565.85	\$ 815.29
11/21	\$ 181,941.06	\$ 11,037.50	\$ 4,643.37	\$ 812.90	\$ 1,256.31
12/21	\$ 176,598.20	\$ 16,948.01	\$ 3,156.66	\$ 1,108.38	\$ 1,020.46

Board Consideration to Write Off	\$0.00	
Board Consideration Collections	\$0.00	
Delinquent Letters Mailed	88	1/10/2022
Delinquent Tags Hung	35	1/25/2022
Disconnects for Non Payment	13	1/31/2022



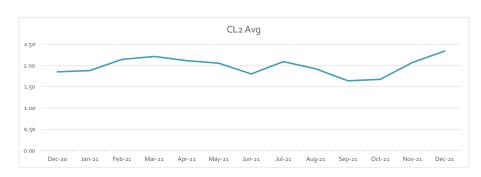
Water Production and Quality

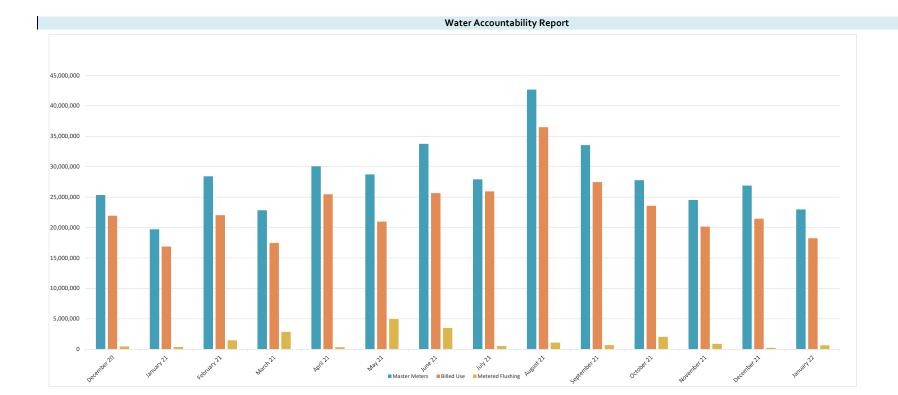
Water Quality Report - Disinfection Monitoring

Current Annual Avg

1.98

Date	CL2 Avg
Dec-20	1.85
Jan-21	1.88
Feb-21	2.14
Mar-21	2.21
Apr-21	2.11
May-21	2.05
Jun-21	1.80
Jul-21	2.09
Aug-21	1.92
Sep-21	1.64
Oct-21	1.67
Nov-21	2.07
Dec-21	2.34





Water Accountabilit	y Report Historical
---------------------	---------------------

Water Accountability Report Historical										
Month	Read Date	Number of Connections	Calendar Month Pumped	Master Meters	Billed Use	Metered Flushing	Gal.s Loss (-)	Accounted For %	Non Metered Water	
Dec-20	12/29/20	1945	23,429,000	25,328,000	21,950,000	472,500	2,905,500	89%		
Jan-21	1/27/21	1945	20,074,000	19,717,000	16,864,000	358,500	2,494,500	87%		
Feb-21	2/26/21	1945	28,426,000	28,424,000	22,027,000	1,460,500	4,936,500	83%		
Mar-21	3/26/21	1946	27,324,000	22,842,000	17,485,000	2,857,500	2,499,500	89%		*Sold 1,041,000 gallons to HC151 during freeze
Apr-21	4/28/21	1947	29,032,000	30,081,000	25,480,000	324,600	4,276,400	86%		* 1,600,000 Kroger leak /water received from HC151 - 1,041,000
May-21	5/28/21	1947	31,582,000	28,727,000	20,964,000	4,975,275	2,787,725	90%		
Jun-21	6/29/21	1947	32,241,000	33,746,000	25,649,000	3,491,500	4,605,500	86%		temp
Jul-21	7/28/21	1947	31,582,000	27,910,000	25,946,000	531,200	1,432,800	95%		*2,000,000 for water break at 7811 Lake Mist + 1,000,000 flushed by contrac
Aug-21	8/30/21	1947	42,426,000	42,668,000	36,488,000	1,105,500	5,074,500	88%		
Sep-21	9/29/21	1945	34,140,000	33,531,000	27,458,000	688,225	5,384,775	84%		
Oct-21	10/27/21	1945	31,172,000	27,776,000	23,591,000	2,040,800	2,144,200	92%		
Nov-21	11/24/21	1946	26,790,000	24,519,000	20,170,000	893,000	3,456,000	86%		*Begin Metered Flushing
Dec-21	12/27/21	1946	26,732,000	26,884,000	21,437,000	239,250	3,389,750	87%	1,818,000	
Jan-22	1/26/22	1946	23,944,000	22,984,000	18,237,000	656,000	3,531,250	85%	559750	

11 Feb 2022 10:15:43AM CST

Go Green! Think before you print.

DISTRICT: HARRIS COUNTY MUD 132

INVOICE NO. 1135860 - DETAIL

Work Type / Sub	Date	WO	Address	Task Details	Equipment	Labor	Materials/Other	Sales Tax	Total Costs	B/C
Category	Complete	Number			Costs	Costs	Service Costs	Total		
Administrative										
Administrative Services										
	1/6/2022	2757017	HC132 District Area	Miscellaneous Compliance Duties Performed for a District; Prepare and submit the 2021 QTR4 DLQOR	\$0.00	\$19.70	\$0.00	\$0.00	\$19.70	N
	1/18/2022	2761547	HC132 District Area	Deliver or Post Notices in a District Area; Post Notices	\$4.00	\$24.83	\$1.49	\$0.00	\$30.32	N
				Administrative Services Total	\$4.00	\$44.53	\$1.49	\$0.00	\$50.02	
				AD Total	\$4.00	\$44.53	\$1.49	\$0.00	\$50.02	
Maintenance, Lift										
LS1										
General Maintenance & Repairs										
	1/6/2022	2753297	8411 Fm 1960 Rd E	Investigate a Problem at a Lift Station; pump vibration	\$20.00	\$82.75	\$0.00	\$0.00	\$102.75	N
	1/8/2022	2754458	8411 Fm 1960 Rd E	Investigate a Problem at a Lift Station; Autodialer call out for high level	\$48.00	\$297.91	\$0.00	\$0.00	\$345.91	N
	1/9/2022	2754532	8411 Fm 1960 Rd E	Investigate a Problem at a Lift Station; HI LEVEL ALARM	\$36.00	\$223.43	\$0.00	\$0.00	\$259.43	N
	1/18/2022	2762172	8411 Fm 1960 Rd E	Meet and/or Assist Consultants or Contractors at a Lift Station; meet survey crew	\$8.00	\$33.10	\$0.00	\$0.00	\$41.10	N
	1/19/2022	2763481	8411 Fm 1960 Rd E	Investigate a Problem at a Lift Station; pumps vibrating	\$16.00	\$66.20	\$0.00	\$0.00	\$82.20	N
	1/24/2022	2767015	8411 Fm 1960 Rd E	Investigate a Problem at a Lift Station; Investigate air locked pumps	\$12.00	\$104.50	\$0.00	\$0.00	\$116.50	N
	1/26/2022	2769045	8411 Fm 1960 Rd E	Investigate a Problem at a Lift Station; backwash pumps	\$8.00	\$46.44	\$0.00	\$0.00	\$54.44	N
	1/27/2022	2770527	8411 Fm 1960 Rd E	General Repair or Maintenance of an Asset at a Lift Station; kill weed growth	\$12.00	\$49.65	\$0.00	\$0.00	\$61.65	N
				General Maintenance & Repairs Total	\$160.00	\$903.98	\$0.00	\$0.00	\$1,063.98	
Maintenance										
	11/19/2021	2316981	8411 Fm 1960 Rd E	General Repair of a Lift Station Asset; Check generator smoking - natural gas-	\$0.00	\$0.00	\$33,643.72	\$0.00	\$33,643.72	N
	1/31/2022	2679341	8411 Fm 1960 Rd E	General Repair of a Lift Station Asset; Worldwide Generator	\$0.00	\$0.00	\$4,011.70	\$0.00	\$4,011.70	N
	1/4/2022	2755085	8411 Fm 1960 Rd E	Cellular Communications Monthly Service Fee; Sched#: 4673 SchedType: ELEC DateSched: 01/03/22	\$0.00	\$0.00	\$200.00	\$0.00	\$200.00	N
	1/28/2022	2771688	8411 Fm 1960 Rd E	General Repair of a Sewer Treatment Plant Asset; Set generator to exercise every Wednesday at 1200p	\$64.00	\$174.60	\$0.00	\$0.00	\$238.60	N

11 Feb 2022 10:15:43AM CST

Go Green! Think before you print.

DISTRICT: HARRIS COUNTY MUD 132

INVOICE NO. 1135860 - DETAIL

INVOICE DATE: 2/7/2022

Work Type / Sub Date WO Address Task Details Equipment Labor Materials/Other Sales Tax **Total Costs** B/C **Service Costs** Category Complete Number Costs Costs Total **Maintenance Total** \$64.00 \$174.60 \$37,855.42 \$0.00 \$38,094.02 Predictive Maintenance 1/12/2022 2747884 8411 Fm 1960 One Month Generator Load Test \$48.00 \$113.23 \$1.70 \$0.00 \$162.93 N Rd E PM (Mechanical) must verify work type; Sched#: 7308 SchedType: ELEC DateSched: 01/03/22 **Predictive Maintenance Total** \$48.00 \$113.23 \$1.70 \$0.00 \$162.93 LS1 Total \$272.00 \$1,191,81 \$37.857.12 \$0.00 \$39,320,93 LS2 General Maintenance & Repairs 1/13/2022 2759726 7603 Kings Meet and/or Assist Consultants or \$28.00 \$115.85 \$0.00 \$0.00 \$143.85 River Pt Contractors at a Lift Station; meet contractor 1/15/2022 2760426 7603 Kings Meet and/or Assist Consultants or \$20.00 \$82.75 \$0.00 \$0.00 \$102.75 River Pt Contractors at a Lift Station; Meet contractor 1/18/2022 2761036 7603 Kings Meet and/or Assist Consultants or \$28.00 \$173.78 \$0.00 \$0.00 \$201.78 Ν River Pt Contractors at a Lift Station; assist contractor 1/19/2022 2763249 7603 Kings Meet and/or Assist Consultants or \$16.00 \$66.20 \$0.00 \$0.00 \$82.20 Ν River Pt Contractors at a Lift Station; asst contractor in pumping down lift station wet well \$92.00 \$438.58 \$0.00 \$530.58 **General Maintenance & Repairs** \$0.00 Total Maintenance 1/11/2022 2757515 \$55.00 \$125.28 \$12.23 \$0.00 \$192.51 7603 Kings General Repair of a Lift Station Ν River Pt Asset; Investigate stuck check valve Maintenance Total \$55.00 \$125.28 \$12.23 \$0.00 \$192.51 Predictive Maintenance \$113.23 1/10/2022 2747885 7603 Kings One Month Generator Load Test \$48.00 \$2.09 \$0.00 \$163.32 River Pt PM (Mechanical) must verify work type; Sched#: 7309 SchedType: ELEC DateSched: 01/03/22 \$113.23 \$48.00 \$2.09 \$0.00 \$163.32 **Predictive Maintenance Total** \$677.09 \$886.41 LS2 Total \$195.00 \$14.32 \$0.00 LS3 Predictive Maintenance 1/10/2022 2747886 21310 One Month Generator Load Test \$48.00 \$113.23 \$2.09 \$0.00 \$163.32 Atascocita PM (Mechanical) must verify work type; Sched#: 7310 SchedType: Point Dr ELEC DateSched: 01/03/22 \$113.23 **Predictive Maintenance Total** \$48.00 \$2.09 \$0.00 \$163.32 LS3 Total \$48.00 \$113.23 \$2.09 \$0.00 \$163.32

INFRAMARK, LLC 11 Feb 2022 10:15:43AM CST

Go Green! Think before you print.

DISTRICT: HARRIS COUNTY MUD 132

INVOICE NO. 1135860 - DETAIL

Work Type / Sub Category	Date Complete	WO Number	Address	Task Details	Equipment Costs	Labor Costs	Materials/Other Service Costs	Sales Tax Total	Total Costs	B/C
- Canagery				LS Total	\$515.00	\$1,982.13	\$37,873.53		\$40,370.66	
Maintenance, Sewer										
Construction Maintenance										
Wainterlance	1/13/2022	2758746	7208 Fm 1960 E	Repair, Replace, Adjust, Recondition a Sewer System Asset; In front of the store on Atascocita rd where we need marked Emergency Cross street 1960 Repair sewer main	\$1,404.00	\$1,670.80	\$622.42	\$0.00	\$3,697.22	N
				Construction Maintenance Total	\$1,404.00	\$1,670.80	\$622.42	\$0.00	\$3,697.22	
General Maintenance & Repairs										
	1/6/2022	2751854	8626 Timber View Dr	Investigate a Sewer System Problem; investigate sewer back up.	\$16.00	\$70.19	\$2.06	\$0.00	\$88.25	N
	1/18/2022	2756676	8710 FM 1960 E	Investigate a Sewer System Problem; sewage backup in senior living home pls investigate LODGE AT WESTLAKE carol 281-713-5000	\$104.00	\$475.24	\$3.62	\$0.00	\$582.86	N
	1/20/2022	2764340	HC132 District Area	Investigate a Sewer System Problem; Investigate man whole per Allen at sunny shores drive and country club	\$12.00	\$45.83	\$0.00	\$0.00	\$57.83	N
	1/26/2022	2766331	HC132 District Area	Cleaning of a Sewer System; monthly dpart	\$32.00	\$94.17	\$0.00	\$0.00	\$126.17	N
	1/24/2022	2766511	8710 FM 1960 E	Investigate a Sewer System Problem; sewer back up	\$44.00	\$129.48	\$0.00	\$0.00	\$173.48	N
	1/25/2022	2767516	19515 Gamble Oak Dr	Investigate a Sewer System Problem; Sewer backup - Customer would like for us to check with cameras due to plumber stating there was a break in our line - Please contact customer when on your way	\$48.00	\$140.82	\$0.00	\$0.00	\$188.82	N
	1/28/2022	2769086	19515 Gamble Oak Dr	Meet and/or Assist Consultants or Contractors at a Sewer System; Meet with customer and plumber	\$88.00	\$336.11	\$0.00	\$0.00	\$424.11	N
	1/28/2022	2771556	8626 Timber View Dr	Investigate a Sewer System Problem; customer repoting back up still in home she has plumber out at home now	\$76.00	\$248.19	\$0.00	\$0.00	\$324.19	N
				General Maintenance & Repairs Total	\$420.00	\$1,540.04	\$5.67	\$0.00	\$1,965.71	
Grease Trap Inspections										
-,	1/24/2022	2764844	8514 FM 1960 E Dom	Grease Trap Installation & Inspections - Commercial;	\$0.00	\$0.00	\$135.00	\$0.00	\$135.00	N

11 Feb 2022 10:15:43AM CST

Go Green! Think before you print.

INVOICE NO. 1135860 - DETAIL

DISTRICT: HARRIS COUNTY MUD 132

Work Type / Sub Category	Date Complete	WO Number	Address	Task Details	Equipment Costs	Labor Costs	Materials/Other Service Costs	Sales Tax Total	Total Costs	B/C
outogory -	Johnproto	ramboi		Grease Trap Inspections Total	\$0.00	\$0.00	\$135.00		\$135.00	
Other										
Maintenance										
	1/12/2022	2757507	8710 FM 1960	Sewer System Main Line Cleaning;	\$1,484.00	\$551.81	\$21.31	\$0.00	\$2,057.12	N
	1/25/2022	2766625	E 8710 FM 1960	Jet S/S line due to back up. Sewer System Main Line Cleaning;	\$784.00	\$262.95	\$24.26	\$0.00	\$1,071.21	N
	1/25/2022	2700023	E	Jet S/S line due to back up.	φ <i>1</i> 04.00	φ202.93	Ψ24.20	φ0.00	φ1,071.21	14
	1/28/2022	2771635	8626 Timber	Sewer System Main Line Cleaning;	\$816.00	\$204.63	\$13.61	\$0.00	\$1,034.24	N
			View Dr	Jet S/S line to clear blockage.		*	^		41.122.52	
				Other Maintenance Total	\$3,084.00	1 1		\$0.00	\$4,162.56	
				MS Total	\$4,908.00	\$4,230.22	\$822.27	\$0.00	\$9,960.49	
Maintenance, Water										
Construction										
Maintenance	10/27/2021	2602042	HC132 District	Danair Danlage Adjust	\$004.05	\$999.19	\$43.47	ድር ዕር	\$1,963.92	N
	10/27/2021	2692942	Area	Repair, Replace, Adjust, Recondition a Water System Asset;	\$921.25	\$999.19	\$43.47	\$0.00	\$1,963.92	IN
			71104	7041 fm 1960						
				front easement						
				town center						
				repairing water meter connection						
	11/9/2021	2704697	HC132 District	Repair, Replace, Adjust,	\$1,758.75	\$1,907.55	\$13,390.03	\$0.00	\$17,056.33	N
	11/9/2021	2104091	Area	Recondition a Water System Asset;	φ1,736.73	φ1,907.55	\$13,390.03	φυ.υυ	\$17,050.55	IN
				Provide excavation equipment for						
				Texas Hot Taps to make insertion						
				valve behind kroger's						
	1/14/2022	2758113	8306 Bunker	Repair a Water System Service	\$1,602.25	\$1,189.94	\$85.14	\$0.00	\$2,877.33	N
	1/14/2022	2730113	Bend Dr	Line; Tap line leak	ψ1,002.23	ψ1,103.34	ψ05.14	ψ0.00	Ψ2,011.33	14
				Front easement						
				None emergency						
				Cross street magnolia glen	2227.22		^-		^	
	1/19/2022	2762794	20246 Atascocita	Repair, Replace, Adjust, Recondition a Water System Asset;	\$335.00	\$431.16	\$7.43	\$0.00	\$773.58	N
			Lake Dr	front left easement						
				EMERNGENCY UCC						
				dig up main						
				Cross street Atascocita lake way						
					<u> </u>		***		***	
				Construction Maintenance Total	\$4,617.25	\$4,527.84	\$13,526.06	\$0.00	\$22,671.16	
CSI Inspections										
·	1/24/2022	2764843	8514 FM 1960	Customer Service Inspection -	\$0.00	\$0.00	\$300.00	\$0.00	\$300.00	N
			E Dom	Fixture - Commercial; Scheduled:	45.55	*****	********	70.00	***************************************	
				Monday 01/24 - Morning						
				CSI Inspections Total	\$0.00	\$0.00	\$300.00	\$0.00	\$300.00	
General										
Maintenance &										
	1/10/2022	2751342	20619 Sunny	Investigate Water System Leak;	\$16.00	\$61.11	\$2.97	\$0.00	\$80.08	N

11 Feb 2022 10:15:43AM CST

Go Green! Think before you print.

DISTRICT: HARRIS COUNTY MUD 132

INVOICE NO. 1135860 - DETAIL

Work Type / Sub Category	Date Complete	WO Number	Address	Task Details	Equipment Costs	Labor Costs	Materials/Other Service Costs	Sales Tax Total	Total Costs	B/C
Category	1/6/2022	2751893	20631 Sunny Shores Dr	Remove Water Meter (Vacant with Usage / Illegal Usage); pull meter for illegal usage per beacon meter: 200665945 Miu: 120663226	\$0.00	\$0.00	\$50.00		\$50.00	N
	1/6/2022	2752254	20410 Perryoak Dr	Customer Move Out - Read Meter, Disconnect or Turn Off Service;	\$0.00	\$0.00	\$25.00	\$0.00	\$25.00	N
	1/6/2022	2752312	20410 Perryoak Dr	Customer Move In - Read Meter, Reconnect or Turn On Service;	\$0.00	\$0.00	\$25.00	\$0.00	\$25.00	N
	1/6/2022	2752444	21110 Atascocita Place Dr	Remove Water Meter (Vacant with Usage / Illegal Usage); illegal usage mtr # 200665899	\$0.00	\$0.00	\$50.00	\$0.00	\$50.00	N
	1/6/2022	2752447	20303 Atascocita Shores Dr	Check for Illegal Usage, If Water is On (Must create a separate "New" Linked WO to remove water meter); check for illegal usage	\$4.00	\$11.70	\$0.00	\$0.00	\$15.70	N
	1/6/2022	2752545	HC132 District Area	Meet and/or Assist Consultants or Contractors at a Water System; Meet with contractors on town center	\$44.00	\$153.73	\$0.00	\$0.00	\$197.73	N
	1/6/2022	2753067	8607 Pines Place Dr	Customer Move In - Read Meter, Reconnect or Turn On Service;	\$0.00	\$0.00	\$25.00	\$0.00	\$25.00	N
	1/7/2022	2753279	20631 Sunny Shores Dr	Turn On Water Service After Disconnect for Non Payment; RECONNECT	\$0.00	\$0.00	\$25.00	\$0.00	\$25.00	N
	1/7/2022	2753280	20631 Sunny Shores Dr	Reinstall Water Meter; reinstall meter	\$0.00	\$0.00	\$50.00	\$0.00	\$50.00	N
	1/14/2022	2753887	20515 Riverside Pines Dr	Investigate Water System Leak; customer reporting leak at meter	\$8.00	\$23.40	\$0.00	\$0.00	\$31.40	N
	1/10/2022	2754152	20303 Atascocita Shores Dr	Turn On Water Service After Disconnect for Non Payment;	\$0.00	\$0.00	\$25.00	\$0.00	\$25.00	N
	1/14/2022	2754154	6700 Fm 1960 E	Meet and/or Assist Consultants or Contractors at a Water System; meeting with contractors to turn off main	\$108.00	\$348.07	\$0.00	\$0.00	\$456.07	N
	1/10/2022	2754374	21110 Atascocita Place Dr	Reinstall Water Meter; reinstall meter	\$0.00	\$0.00	\$50.00	\$0.00	\$50.00	N
	1/10/2022	2754375	21110 Atascocita Place Dr	Turn On Water Service After Disconnect for Non Payment; reconnect	\$0.00	\$0.00	\$25.00	\$0.00	\$25.00	N
	1/10/2022	2755328	8306 Bunker Bend Dr	Investigate Water System Leak; Investigate leak	\$16.00	\$61.11	\$4.46	\$0.00	\$81.57	N
	1/10/2022	2755600	HC132 District Area	Meet and/or Assist Consultants or Contractors at a Water System; Meet with contractors at 1960	\$12.00	\$45.83	\$0.00	\$0.00	\$57.83	N
	1/11/2022	2755764	7811 Fm 1960 E	Investigate a Water System Problem; VERIFY METER AND ENDPOINT NUMBER. TAKE PICTURES OF METER AND ENDPOINT NUMBER FOR RECORDS	\$8.00	\$30.56	\$2.97	\$0.00	\$41.53	N

11 Feb 2022 10:15:43AM CST

Go Green! Think before you print.

DISTRICT: HARRIS COUNTY MUD 132

INVOICE NO. 1135860 - DETAIL

	_				_					
Work Type / Sub Category	Date Complete	WO Number	Address	Task Details	Equipment Costs	Labor Costs	Materials/Other Service Costs	Sales Tax Total	Total Costs	B/C
	1/11/2022	2755766	7625 Fm 1960 E	Investigate a Water System Problem; VERIFY METER AND ENDPOINT NUMBER. TAKE PICTURES OF METER AND ENDPOINT NUMBER FOR RECORDS	\$4.00	\$15.28	\$2.97	\$0.00	\$22.25	N
	1/11/2022	2755768	7909 FM 1960 E	Investigate a Water System Problem; VERIFY METER AND ENDPOINT NUMBER. TAKE PICTURES OF METER AND ENDPOINT NUMBER FOR RECORDS	\$4.00	\$15.28	\$0.00	\$0.00	\$19.28	N
	1/11/2022	2756448	20402 Sunny Shores Dr	Investigate a Water System Problem; CUSTOMER CALLED IN ABOUT SUNKEN METER FULL OF MUD ELIZABETH 832-419-8536	\$16.00	\$61.11	\$0.65	\$0.00	\$77.76	N
	1/12/2022	2757543	21318 Atascocita Place Dr	No Water Call, Investigate Problem;	\$12.00	\$45.83	\$0.65	\$0.00	\$58.48	N
	1/12/2022	2757788	20263 Sunny Shores Dr	Investigate Water System Leak; Investigate leak	\$16.00	\$61.11	\$4.46	\$0.00	\$81.57	N
	1/13/2022	2758047	8306 Bunker Bend Dr	Investigate Water System Leak; CS email reports customer called yesterday regarding the leak in the middle of yard & meter area. Customer checked eye on water and it did not show leak from her house. Bubbling up.	\$20.00	\$76.39	\$0.65	\$0.00	\$97.04	N
	1/13/2022	2758462	8314 Rebawood Dr	Customer Move Out - Read Meter, Disconnect or Turn Off Service;	\$0.00	\$0.00	\$25.00	\$0.00	\$25.00	N
	1/13/2022	2758517	8314 Rebawood Dr	Customer Move In - Read Meter, Reconnect or Turn On Service;	\$0.00	\$0.00	\$25.00	\$0.00	\$25.00	N
	1/13/2022	2758777	HC132 District Area	Meet and/or Assist Consultants or Contractors at a Water System; Meet with accurate on 1960	\$24.00	\$91.66	\$0.00	\$0.00	\$115.66	N
	1/13/2022	2758933	6700 Fm 1960 E	Relocate, Repair, Replace or Recondition Water System Asset; Replace meter tail	\$36.00	\$112.04	\$7.72	\$0.00	\$155.76	N
	1/13/2022	2758934	6700 Fm 1960 E	Repair, Replace or Adjust a Water Meter Box Assembly; Replace meter box	\$12.00	\$34.92	\$22.77	\$0.00	\$69.69	N
	1/16/2022	2760755	21318 Atascocita Point Dr	Turn Off Water Service-Customer Requested for Repair; need water off to repair leak in home	\$0.00	\$0.00	\$25.00	\$0.00	\$25.00	N
	1/17/2022	2761035	18922 Atasca Oaks Dr	Turn Off Water Service-Customer Requested for Repair; - need main valve off to repair leak	\$0.00	\$0.00	\$25.00	\$0.00	\$25.00	N
	1/18/2022	2761076	7806 Beaver Lake Ct	Investigate Water System Leak; WATER FLOWING FROM THE METER - NO WATER COMING INTO THE HOUSE	\$32.00	\$139.68	\$0.65	\$0.00	\$172.33	N

11 Feb 2022 10:15:43AM CST

Go Green! Think before you print.

DISTRICT: HARRIS COUNTY MUD 132

INVOICE NO. 1135860 - DETAIL

Manta Tana / Cula	Doto	WO	Address	Took Details	Facility and the	Laban	Matariala/Other	Colon Tour	Total Coata	D/C
Work Type / Sub Category	Date Complete	WO Number	Address	Task Details	Equipment Costs	Labor Costs	Materials/Other Service Costs	Sales Tax Total	Total Costs	B/C
	1/18/2022	2761428	7715 12th Fairway Ln	Customer Move Out - Read Meter, Disconnect or Turn Off Service;	\$0.00	\$0.00	\$25.00	\$0.00	\$25.00	N
	1/18/2022	2761873	HC132 District Area	Meet and/or Assist Consultants or Contractors at a Water System; Meeting with contractors	\$16.00	\$61.11	\$0.00	\$0.00	\$77.11	N
	1/18/2022	2761916	20015 Sweetgum Forest Dr	Investigate Water System Leak; cs email req- leak at meter, customer yadira 713 248 8645	\$24.00	\$70.63	\$1.72	\$0.00	\$96.35	N
	1/18/2022	2762052	7806 Beaver Lake Ct	Investigate Water System Leak; we came out yesterday for a leak and advised on customer side. customer stating eye on water app reports leak- 55 gal and plumber is there stating it's a tap line leak. Please investigate.	\$48.00	\$155.28	\$0.00	\$0.00	\$203.28	N
	1/19/2022	2763096	7355 Fm 1960 E	No Water Call, Investigate Problem; CCI NO WATER	\$12.00	\$35.31	\$0.65	\$0.00	\$47.96	N
	1/19/2022	2763285	19240 W Lake Houston Pkwy	Investigate Water System Leak; Investigate leak	\$16.00	\$61.11	\$0.41	\$0.00	\$77.52	N
	1/20/2022	2764020	HC132 District Area	Meet and/or Assist Consultants or Contractors at a Water System; Hang notices and got with tech	\$44.00	\$154.02	\$9.24	\$0.00	\$207.26	N
	1/20/2022	2764316	8913 Fm 1960 E	Locate a Water System Asset; locate meter	\$28.00	\$81.48	\$4.46	\$0.00	\$113.94	N
	1/20/2022	2764508	7405 Fm 1960 E	Investigate Water System Leak; Got a email about a leak at the HEB	\$16.00	\$47.08	\$0.65	\$0.00	\$63.73	N
	1/21/2022	2764660	7355 Fm 1960 E	Investigate a Water System Problem; Please locate meters #'s 210828934, #210326161, and 70084144 @ Lowe's	\$12.00	\$35.31	\$1.49	\$0.00	\$48.80	N
	1/21/2022	2765288	HC132 District Area	Investigate a Water System Problem; customer reporting low water pressure 8211 SHoregrove Tamarron dr 20263 Atascociata Shores	\$32.00	\$94.17	\$0.00	\$0.00	\$126.17	N
	1/24/2022	2766228	8406 Bunker Bend Dr	Customer Move In - Read Meter, Reconnect or Turn On Service;	\$0.00	\$0.00	\$25.00	\$0.00	\$25.00	N
	1/24/2022	2766346	HC132 District Area	Meet and/or Assist Consultants or Contractors at a Water System; Met with contractor	\$32.00	\$122.22	\$0.00	\$0.00	\$154.22	N
	1/27/2022	2766465	8323 Laurel Leaf Ln	Investigate Water System Leak; leak at meter box	\$8.00	\$23.54	\$0.00	\$0.00	\$31.54	N
	1/24/2022	2766969	HC132 District Area	Meet and/or Assist Consultants or Contractors at a Water System; Meet with Contractor to cut out of water	\$148.00	\$523.19	\$0.00	\$0.00	\$671.19	N
	1/24/2022	2767042	8010 W Club Point Dr	No Water Call, Investigate Problem; Pam 281-852-2416	\$4.00	\$17.66	\$0.00	\$0.00	\$21.66	
	1/25/2022	2767405	8522 Pines Place Dr	Customer Move Out - Read Meter, Disconnect or Turn Off Service;	\$0.00	\$0.00	\$25.00	\$0.00	\$25.00	N

11 Feb 2022 10:15:43AM CST

Go Green! Think before you print.

DISTRICT: HARRIS COUNTY MUD 132

INVOICE NO. 1135860 - DETAIL

Work Type / Sub Category	Date Complete	WO Number	Address	Task Details	Equipment Costs	Labor Costs	Materials/Other Service Costs	Sales Tax Total	Total Costs	B/C
Category	1/25/2022	2767406	19707 Sweet Forest Ln	Customer Move Out - Read Meter, Disconnect or Turn Off Service;	\$0.00	\$0.00	\$25.00	\$0.00	\$25.00	N
	1/25/2022	2767512	19931 18th Fairway Dr	Customer Move In - Read Meter, Reconnect or Turn On Service;	\$0.00	\$0.00	\$25.00	\$0.00	\$25.00	N
	1/28/2022	2767674	19931 18th Fairway Dr	Replace Water Meter (damaged, stuck, broken dial, lid,etc.); replacing missing mtr	\$4.00	\$11.70	\$1.98	\$0.00	\$17.68	N
	1/25/2022	2767908	HC132 District Area	Meet and/or Assist Consultants or Contractors at a Water System; Meet with contractor	\$96.00	\$303.54	\$0.00	\$0.00	\$399.54	N
	1/26/2022	2768149	HC132 District Area	Meet and/or Assist Consultants or Contractors at a Water System; Meet with contractors	\$8.00	\$30.56	\$0.00	\$0.00	\$38.56	Ν
	1/27/2022	2768544	20723 Atascocita Shores Dr	Investigate Poor Water Quality of a Water System; cloudy water	\$20.00	\$88.28	\$0.65	\$0.00	\$108.93	N
	1/26/2022	2768669	19922 18th Fairway Dr	Customer Move Out - Read Meter, Disconnect or Turn Off Service;	\$0.00	\$0.00	\$25.00	\$0.00	\$25.00	N
	1/26/2022	2768823	20723 Atascocita Shores Dr	Investigate Poor Water Quality of a Water System; investigate cloudy water.	\$24.00	\$70.63	\$0.00	\$0.00	\$94.63	N
	1/26/2022	2769060	HC132 District Area	Hang Tags in District Area (Delinquent, NSF, customer service notice, boil water notices (active & resend), VWU); hang red bill tags	\$28.00	\$82.40	\$8.09	\$0.00	\$118.49	N
	1/26/2022	2769328	7021 Atascocita Rd	Investigate a Water System Problem; customer reporting a whole from a repair we did some time ago he states it's a daycare and liability to him please investigate	\$16.00	\$47.08	\$2.97	\$0.00	\$66.05	N
	1/26/2022	2769715	20719 Tamarron Dr	Investigate Poor Water Quality of a Water System; investigate brown yellow water.	\$16.00	\$58.85	\$0.00	\$0.00	\$74.85	N
	1/27/2022	2769837	8226 Lake Shore Villa Dr	Investigate Water System Leak; customer reports leak at meter. pls inv	\$8.00	\$23.54	\$1.72	\$0.00	\$33.26	N
	1/27/2022	2769882	20303 Atascocita Shores Dr	Customer Move Out - Read Meter, Disconnect or Turn Off Service;	\$0.00	\$0.00	\$25.00	\$0.00	\$25.00	N
	1/27/2022	2770459	HC132 District Area	Investigate Water System Leak; 20235 sunny shores Leak on customer side	\$8.00	\$23.54	\$0.23	\$0.00	\$31.77	N
	1/27/2022	2770621	8323 Laurel Leaf Ln	Repair, Replace or Adjust a Water Meter Box Assembly; Readjust meter box to Access curb stop	\$12.00	\$35.31	\$2.97	\$0.00	\$50.28	N
	1/27/2022	2770731	6700 Fm 1960 E Sonic	Read Meter Only - Misread, High, Low, Reverse - From Billing Department; Get read for both meters	\$4.00	\$11.77	\$0.00	\$0.00	\$15.77	N

11 Feb 2022 10:15:43AM CST

Go Green! Think before you print.

DISTRICT: HARRIS COUNTY MUD 132

INVOICE NO. 1135860 - DETAIL

Work Type / Sub	Date	WO	Address	Task Details	Equipment	Labor	Materials/Other	Sales Tax	Total Costs	B/C
Category	Complete	Number			Costs	Costs	Service Costs	Total		
	1/30/2022	2771614	HC132 District Area	Meet and/or Assist Consultants or Contractors at a Water System; Meet with contractors	\$32.00	\$122.22	\$0.00	\$0.00	\$154.22	N
				General Maintenance & Repairs Total	\$1,108.00	\$3,780.34	\$713.09	\$0.00	\$5,601.43	
Lab Fees or Laboratory Sampling				, , , ,						
· · ·	1/3/2022	2726656	HC132 District Area	Purchase Laboratory Services for Water System Asset;	\$0.00	\$0.00	\$441.10	\$0.00	\$441.10	N
				Lab Fees or Laboratory Sampling Total	\$0.00	\$0.00	\$441.10	\$0.00	\$441.10	
Subcontract Services										
	12/29/2021	2646175	HC132 District Area	Purchase Subcontracted Services for Water System; Dec	\$0.00	\$0.00	\$1,941.36	\$0.00	\$1,941.36	N
				Subcontract Services Total	\$0.00	\$0.00	\$1,941.36	\$0.00	\$1,941.36	
				MW Total	\$5,725.25	\$8,308.19	\$16,921.61	\$0.00	\$30,955.04	
Maintenance, Water										
WP1										
Chemicals										
	12/27/2021	2725060	8502 Rebawood Dr	Purchase Chemicals for Water Plant;	\$0.00	\$0.00	\$2,256.16	\$0.00	\$2,256.16	N
				Chemicals Total	\$0.00	\$0.00	\$2,256.16	\$0.00	\$2,256.16	
General Maintenance & Repairs										
	1/18/2022	2762194	8502 Rebawood Dr	Investigate a Problem at a Water Plant; : leak at booster pump	\$12.00	\$49.65	\$0.00	\$0.00	\$61.65	N
	1/24/2022	2766776	8502 Rebawood Dr	General Repairs of an Asset at a Water Plant; Adjust pressures at facility	\$8.00	\$46.44	\$0.00	\$0.00	\$54.44	N
	1/28/2022	2771653	8502 Rebawood Dr	General Repairs of an Asset at a Water Plant; Install locks on GST roof hatches	\$4.00	\$23.22	\$37.11	\$0.00	\$64.33	N
	1/28/2022	2772074	8502 Rebawood Dr	Investigate a Problem at a Water Plant; calibrate oil dripper	\$12.00	\$49.65	\$0.00	\$0.00	\$61.65	N
				General Maintenance & Repairs Total	\$36.00	\$168.96	\$37.11	\$0.00	\$242.07	
Inspections										
	1/20/2022	2762820	8502 Rebawood Dr	Backflow Prevention Inspection - Commercial; FEBCO 765 1" - SERIAL HG77860 - OUTSIDE GATE ON LEFT - IRRIGATION	\$0.00	\$0.00	\$100.00	\$0.00	\$100.00	N
				Inspections Total	\$0.00	\$0.00	\$100.00	\$0.00	\$100.00	
Maintenance										
	12/22/2021	2740617	8502 Rebawood Dr	General Repair of a Water Plant Asset; Charge material	\$0.00	\$0.00	\$470.18	\$0.00	\$470.18	N

DISTRICT: HARRIS COUNTY MUD 132

INVOICE NO. 1135860 - DETAIL

INVOICE DATE: 2/7/2022

Work Type / Cub	Date	WO	Address	Task Details	Equipment	Lobox	Motoriala/Other	Calco Tay	Total Coata	B/C
Work Type / Sub Category	Complete	WO Number	Address	lask Details	Equipment Costs	Labor Costs	Materials/Other Service Costs	Sales Tax Total	Total Costs	B/C
	1/3/2022	2748097	8502 Rebawood Dr	General Repair of a Water Plant Asset; Task: check HPT#2 light socket not working	\$160.00	\$703.49	\$15.31		\$878.80	N
	1/4/2022	2755086	8502 Rebawood Dr	Cellular Communications Monthly Service Fee; Sched#: 4676 SchedType: ELEC DateSched: 01/03/22	\$0.00	\$0.00	\$375.00	\$0.00	\$375.00	N
				Maintenance Total	\$160.00	\$703.49	\$860.50	\$0.00	\$1,723.99	
Predictive Maintenance										
	1/11/2022	2747887	8502 Rebawood Dr	One Month Generator Load Test PM (Mechanical) must verify work type; Sched#: 7311 SchedType: ELEC DateSched: 01/03/22	\$64.00	\$150.97	\$2.09	\$0.00	\$217.06	Z
				Predictive Maintenance Total	\$64.00	\$150.97	\$2.09	\$0.00	\$217.06	
Preventative Maintenance										
	1/28/2022	2759267	8502 Rebawood Dr	1Y Water Storage Unit Inspection; HC132-WP1. Near Well # 1 on north side of plant Sched#: 7958 SchedType: DateSched: 01/26/22	\$8.00	\$46.44	\$1.49	\$0.00	\$55.93	N
	1/28/2022	2759268	8502 Rebawood Dr	1Y Water Storage Unit Inspection; HC132-WP1. New Tank - Sched#: 7959 SchedType: DateSched: 01/26/22	\$8.00	\$46.44	\$1.49	\$0.00	\$55.93	N
	1/27/2022	2759269	8502 Rebawood Dr	1Y Water Storage Unit Inspection; HC132-WP1. Near Control Building on south end of plant Sched#: 7960 SchedType: DateSched: 01/26/22	\$4.00	\$23.22	\$1.49	\$0.00	\$28.71	N
	1/28/2022	2759270	8502 Rebawood Dr	1Y Water Storage Unit Inspection; HC132-WP1. Near Control Building on south end of plant Sched#: 7961 SchedType: DateSched: 01/26/22	\$4.00	\$23.22	\$1.49	\$0.00	\$28.71	N
	1/28/2022	2759271	8502 Rebawood Dr	1Y Water Storage Unit Inspection; HC132-WP1. Near GST2 at south end of plant. Tank was original HPT Sched#: 7962 SchedType: DateSched: 01/26/22	\$4.00	\$23.22	\$1.49	\$0.00	\$28.71	N
				Preventative Maintenance Total	\$28.00	\$162.54	\$7.43	\$0.00	\$197.97	
Subcontract Services										
	12/23/2021	2742498	8502 Rebawood Dr	Purchase Subcontracted Services for Water Plant;	\$0.00	\$0.00	\$440.00	\$0.00	\$440.00	N
				Subcontract Services Total	\$0.00	\$0.00	\$440.00	\$0.00	\$440.00	
				WP1 Total	\$288.00	\$1,185.96	\$3,703.28	\$0.00	\$5,177.24	
WP2										
Chemicals										

11 Feb 2022 10:15:43AM CST

11 Feb 2022 10:15:43AM CST

Go Green! Think before you print.

INVOICE NO. 1135860 - DETAIL

DISTRICT: HARRIS COUNTY MUD 132

Work Type / Sub	Date	WO	Address	Task Details	Equipment	Labor	Materials/Other	Sales Tax	Total Costs	B/C
Category	Complete	Number			Costs	Costs	Service Costs	Total		
	12/22/2021	2725063	19441 W Lake Houston Pkwy	Purchase Chemicals for Water Plant;	\$0.00	\$0.00	\$2,364.79	\$0.00	\$2,364.79	Z
				Chemicals Total	\$0.00	\$0.00	\$2,364.79	\$0.00	\$2,364.79	
General Maintenance & Repairs										
	1/5/2022	2752106	19441 W Lake Houston Pkwy	Investigate a Problem at a Water Plant; no run time on booster pump	\$20.00	\$107.58	\$0.00	\$0.00	\$127.58	N
	1/12/2022	2757470	19441 W Lake Houston Pkwy	Investigate a Problem at a Water Plant; no run time on booster pump	\$12.00	\$49.65	\$0.00	\$0.00	\$61.65	N
	1/23/2022	2765036	19441 W Lake Houston Pkwy	General Repairs of an Asset at a Water Plant; manually operate air compressor	\$8.00	\$33.10	\$0.00	\$0.00	\$41.10	N
	1/24/2022	2766774	19441 W Lake Houston Pkwy	General Repairs of an Asset at a Water Plant; Adjust pressures at facility	\$8.00	\$46.44	\$0.00	\$0.00	\$54.44	N
	1/25/2022	2768181	19441 W Lake Houston Pkwy	Investigate a Problem at a Water Plant; BP fail	\$8.00	\$46.44	\$0.00	\$0.00	\$54.44	N
				General Maintenance & Repairs Total	\$56.00	\$283.21	\$0.00	\$0.00	\$339.21	
Maintenance										
	1/14/2022	2757536	19441 W Lake Houston Pkwy	General Repair of a Water Plant Asset; check BP#3 tripping out	\$64.00	\$174.60	\$0.00	\$0.00	\$238.60	N
				Maintenance Total	\$64.00	\$174.60	\$0.00	\$0.00	\$238.60	
Predictive Maintenance										
	1/11/2022	2747888	19441 W Lake Houston Pkwy	One Month Generator Load Test PM (Mechanical) must verify work type; Sched#: 7312 SchedType: ELEC DateSched: 01/03/22	\$64.00	\$150.97	\$2.09	\$0.00	\$217.06	N
				Predictive Maintenance Total	\$64.00	\$150.97	\$2.09	\$0.00	\$217.06	
Preventative Maintenance										
	1/27/2022	2759265	19441 W Lake Houston Pkwy	1Y Water Storage Unit Inspection; HC132-WP2 - Sched#: 7954 SchedType: DateSched: 01/26/22	\$8.00	\$46.44	\$1.49	\$0.00	\$55.93	N
	1/27/2022	2759272	19441 W Lake Houston Pkwy	1Y Water Storage Unit Inspection; HC132-WP2 - Sched#: 7963 SchedType: DateSched: 01/26/22	\$8.00	\$46.44	\$1.49	\$0.00	\$55.93	N
	1/27/2022	2759297	19441 W Lake Houston Pkwy	1Y Water Storage Unit Inspection; Sched#: 7957 SchedType: DateSched: 01/26/22	\$4.00	\$23.22	\$1.49	\$0.00	\$28.71	N
	1/28/2022	2771891	19441 W Lake Houston Pkwy	1Y Water Storage Unit Inspection; HC132-WP2 - Sched#: 7963 SchedType: DateSched: 01/26/22	\$4.00	\$23.22	\$1.49	\$0.00	\$28.71	N
				Preventative Maintenance Total	\$24.00	\$139.32	\$5.94	\$0.00	\$169.26	
				WP2 Total	\$208.00	\$748.10	\$2,372.82	\$0.00	\$3,328.92	
				WP Total	\$496.00	\$1,934.06	\$6,076.10	\$0.00	\$8,506.16	

INFRAMARK, LLC 11 Feb 2022 10:15:43AM CST

Go Green! Think before you print.

DISTRICT: HARRIS COUNTY MUD 132

INVOICE NO. 1135860 - DETAIL

Work Type / Sub	Date	WO	Address	Task Details	Equipment	Labor	Materials/Other	Sales Tax	Total Costs	B/C
Category	Complete	Number			Costs	Costs	Service Costs	Total		
				Invoice Total	\$11,648.25	\$16,499.13	\$61,694.99	\$0.00	\$89,842.37	

INFRAMARK, LLC

DISTRICT: HARRIS COUNTY MUD 132

11 Feb 2022 10:15:43AM CST

Go Green! Think before you print.

INVOICE NO. 1135859 - DETAIL

Work Type / Sub Category	Date Complete	WO Number	Address	Task Details	Equipment Costs	Labor Costs	Materials/Other Service Costs	Sales Tax Total	Total Costs	B/C
Maintenance, Water										
Meter										
B l	1/19/2022	2184618	7625 Fm 1960 E Irr 1	Automatic Meter (AMR) Replacement Program; AMR meter replacement. 1" meter	\$0.00	\$0.00	\$93.70	\$0.00	\$93.70	N
	1/14/2022	2186867	6610 Fm 1960 E	Automatic Meter (AMR) Replacement Program; AMR meter replacement, 1" meter.	\$0.00	\$0.00	\$93.70	\$0.00	\$93.70	N
	1/13/2022	2186868	6700 Fm 1960 E	Automatic Meter (AMR) Replacement Program; AMR meter replacement, 1" meter.	\$0.00	\$0.00	\$93.70	\$0.00	\$93.70	N
	1/13/2022	2186869	6700 Fm 1960 E	Automatic Meter (AMR) Replacement Program; AMR meter replacement, 1" meter. diffrent meter irr	\$0.00	\$0.00	\$93.70	\$0.00	\$93.70	N
	1/19/2022	2186870	6803 Fm 1960 E Irr 1	Automatic Meter (AMR) Replacement Program; AMR meter replacement, 1" meter.	\$0.00	\$0.00	\$93.70	\$0.00	\$93.70	N
	1/19/2022	2186871	6925 Fm 1960 E Irr 1	Automatic Meter (AMR) Replacement Program; AMR meter replacement, 1" meter.	\$0.00	\$0.00	\$93.70	\$0.00	\$93.70	N
	1/19/2022	2186883	7315 Fm 1960 E	Automatic Meter (AMR) Replacement Program; AMR meter replacement, 1" meter.	\$0.00	\$0.00	\$93.70	\$0.00	\$93.70	N
	1/13/2022	2186906	7525 Fm 1960 E	Automatic Meter (AMR) Replacement Program; AMR meter replacement, 1" meter.	\$0.00	\$0.00	\$93.70	\$0.00	\$93.70	N
	1/19/2022	2227715	8010 Fm 1960 E	Automatic Meter (AMR) Replacement Program; AMR meter replacement, 5/8" meter	\$0.00	\$0.00	\$86.70	\$0.00	\$86.70	N
				Meter Replacement Program Total	\$0.00	\$0.00	\$836.30	\$0.00	\$836.30	
				MW Total	\$0.00	\$0.00	\$836.30	\$0.00	\$836.30	
				Invoice Total	\$0.00	\$0.00	\$836.30	\$0.00	\$836.30	

HC 132 Pymts for 1/1/21 - 1/31/21

					HC 132 Pymts	for 1/1/21 - 1/31/21				
Web - CC	132	C Instapay	IVR - CC	Web - Eck 82	Instapay - Eck	Bank ACH	IVR - Eck	Uscan 388	Ureceivables 388	Wall
225	132	33	49	02	4	442				
					HC 132 Pymts	for 2/1/21 - 2/28/2:	Total Pa	yments	1800	
Web - CC	CC ACH	C Instapa	IVR - CC	Web - Eck	Instapay - Eck	Bank ACH	IVR - Eck	Uscan 365	Ureceivables 367	Wall
211	140	33	44		HC 132 Pymts	for 3/1/21 - 3/31/21	Total Pa		1760	
Web - CC	CC ACH	C Instapay	IVR - CC 35	Web - Eck	Instapay - Eck	Bank ACH	IVR - Eck 48	Uscan 421	Ureceivables 380	Wall
					HC 132 Pymts	for 4/1/21 - 4/30/21	Total Pa	yments	1843	
Web - CC	CC ACH	C Instapa	IVR - CC	Web - Eck	Instapay - Eck	Bank ACH	IVR - Eck	Uscan	Ureceivables	Wall
217	138	30	36	87	4	449	47	396	373	6
					HC 132 Pymts	for 5/1/21 - 5/31/21	Total Pa	yments	1783	
Web - CC		C Instapa	IVR - CC		Instapay - Eck		IVR - Eck	Uscan	Ureceivables	Wall
226	140	34	39	89	8	456	55	377	371	9
					HC 132 Pymts	for 6/1/21 - 6/30/21	Total Pa	yments	1804	
Web - CC		C Instapa	IVR - CC		Instapay - Eck		IVR - Eck	Uscan	Ureceivables	Wall
235	149	30	46	85	7	450	50	381	353	5
				HC 13	2 Pymts for 7/	1/21 - 7/31/21	Total Pa	yments	1791	
Web - CC	CC ACH	CC Instapay	IVR - CC	Web - Eck 89	Instapay - Eck	Bank ACH 453	IVR - Eck 49	Uscan 396	Ureceivables 365	
232	159	31	41		2 Pymts for 8/:		Total Pa		1821	
Web - CC	CC ACH	C Instapa	IVR - CC	Web - Eck	Instapay - Eck	Bank ACH	IVR - Eck	Uscan	Ureceivables	Ī
226	155	28	43	85	10	460	50	393	367	
				HC 13	2 Pymts for 9/:	1/21 - 9/30/21	Total Pa	yments	1817	
Web - CC		C Instapa	IVR - CC		Instapay - Eck	Bank ACH	IVR - Eck	Uscan	Ureceivables	
246	163	48	47	99	8	462	49	374	358	l
				HC 132	Pymts for 10/	1/21 - 10/31/21	Total Pa	yments	1854	
Web - CC		C Instapa	IVR - CC		Instapay - Eck		IVR - Eck	Uscan	Ureceivables	Ī
226	156	24	41	86 HC 132	Pymts for 11/:	457 1/21 - 11/30/21	62 Total Pa	373 yments	358 1790	
Web - CC	CC ACH	C Instapa	IVR - CC	Web - Eck	Instapay - Eck	Bank ACH	IVR - Eck	Uscan	Ureceivables	
238	160	39	29	95	7	455	44	382	363	Ì
				HC 132	Pymts for 12/	1/21 - 12/31/21	Total Pa	yments	1812	
Web - CC		C Instapay	IVR - CC	Web - Eck	Instapay - Eck	Bank ACH 469	IVR - Eck	Uscan 383	Ureceivables	
236	157	33	38		7 2 Pymts for 1/:		45 Total Pa		352 1797	ļ
Web - CC	CC ACH	C Instapa	IVR - CC		Instapay - Eck	Bank ACH	IVR - Eck	Uscan	Ureceivables	
245	157	45	36	80	5 5	476	53	344	354	
CC ACH = CC Instapay = VR - CC = Veb - Eck = nstapay Eck	Customer Customer Customer Customer Customer Customer	set up for r used the sca made a crec made a pay used the sca s set up for r	lit card paym ment by che an code on bi	ft with their II to make a nent by phor ck online II to make a ft with their	payment with ne payment with bank account		Total Pa	yments	1795	
Jscan = Jreceivables	Customer Customer	mailed in p	ayment to Po ayment thro	D Box on rer ugh their ba	nit stub nk and it is a w	vire transfer ayment with check	x, cashiers ch	eck or mon	ey order	

11 Feb 2022 09:48:39AM CST

Sched#	District	Asset ID	Asset Description	Asset Address	Activity Code		Interval	Last Comp	Next Sched
	HC132	HC132-LS1	Station # 1	8411 Fm 1960 Rd E	L	Annual Generator Electrical Load Test for a	12-M	3/25/2020	3/1/2022
	HC132	HC132-LS1	Station # 1	8411 Fm 1960 Rd E		Annual Submersible Pump PM (Mechanical) must verify work type	Mechanical) work type		3/1/2022
	HC132	HC132-LS1	Harris County MUD # 132 - Lift Station # 1	Rd E		Cellular Communications Monthly Service Fee	1-M	2/4/2022	3/1/2022
	HC132	HC132-LS1	Station # 1	8411 Fm 1960 Rd E		Six Month Mechanical Lubrication PM (Mechanical)	6-M	5/26/2021	3/1/2022
	HC132	HC132-LS1	Harris County MUD # 132 - Lift Station # 1	8411 Fm 1960 Rd E	PM1YMCHL	Annual Mechanical Lubrication PM (Mechanical)	12-M	5/26/2021	3/1/2022
	HC132	HC132-LS1	Harris County MUD # 132 - Lift Station # 1	Rd E		Load Test PM (Mechanical) must verify	1-M	1/12/2022	3/1/2022
	HC132	HC132-LS2	Harris County MUD # 132 - Lift Station # 2	Pt	L	Annual Generator Electrical Load Test for a	12-M	3/30/2021	3/1/2022
	HC132	HC132-LS2	Station # 2	7603 Kings River Pt		One Month Generator Load Test PM (Mechanical) must verify	1-M	1/10/2022	3/1/2022
	HC132	HC132-LS2	Harris County MUD # 132 - Lift Station # 2	Pt	PM1YMCHL	Annual Mechanical Lubrication PM (Mechanical)	12-M	3/24/2021	3/1/2022
<u>5353</u>	HC132	HC132-LS2	Harris County MUD # 132 - Lift Station # 2	7603 Kings River Pt	PM6MMECHL	Six Month Mechanical Lubrication PM (Mechanical)	6-M	9/10/2021	3/1/2022
	HC132	HC132-LS2	Harris County MUD # 132 - Lift Station # 2	Pt		Annual Submersible Pump PM (Mechanical) must verify work type	12-M	3/15/2021	3/1/2022
	HC132	HC132-LS3	Station # 3	Point Dr		Six Month Mechanical Lubrication PM (Mechanical)	6-M	9/9/2021	3/1/2022
<u>3647</u>	HC132	HC132-LS3	Harris County MUD # 132 - Lift Station # 3	Point Dr	L	Annual Generator Electrical Load Test for a	12-M	3/30/2021	3/1/2022
	HC132	HC132-LS3	Harris County MUD # 132 - Lift Station # 3	21310 Atascocita Point Dr		Annual Mechanical Lubrication PM (Mechanical)	12-M	3/24/2021	3/1/2022
	HC132	HC132-LS3	Station # 3	21310 Atascocita Point Dr		One Month Generator Load Test PM (Mechanical) must verify work type	1-M	1/10/2022	3/1/2022
3118	HC132	HC132-LS3	Harris County MUD # 132 - Lift Station # 3	21310 Atascocita Point Dr		Annual Submersible Pump PM (Mechanical) must verify work type	12-M	3/15/2021	3/1/2022

11 Feb 2022 09:48:39AM CST

Sched#	District	Asset ID	Asset Description	Asset Address	Activity Code	Activity Description	Interval	Last Comp	Next Sched
	HC132	HC132-WP1	Harris County MUD # 132 - Water Plant # 1	8502 Rebawood Dr	PM1YMCHL	Annual Mechanical Lubrication PM (Mechanical)	12-M	3/23/2021	3/1/2022
	HC132	HC132-WP1	Harris County MUD # 132 - Water Plant # 1	8502 Rebawood Dr		Cellular Communications Monthly Service Fee	1-M	2/4/2022	3/1/2022
<u>3649</u>	HC132	HC132-WP1	Harris County MUD # 132 - Water Plant # 1	8502 Rebawood Dr	PM1YGNLDE L	Annual Generator Electrical Load Test for a Generator	12-M	3/29/2021	3/1/2022
<u>7311</u>	HC132	HC132-WP1	Harris County MUD # 132 - Water Plant # 1	8502 Rebawood Dr	PM1MGENLD	One Month Generator Load Test PM (Mechanical) must verify work type	1-M	1/11/2022	3/1/2022
	HC132	HC132-WP1	Harris County MUD # 132 - Water Plant # 1	8502 Rebawood Dr	PM6MMECHL	Six Month Mechanical Lubrication PM (Mechanical)	6-M	9/14/2021	3/1/2022
	HC132	HC132-WP2			1-M	1/11/2022	3/1/2022		
<u>3651</u>	HC132	HC132-WP2	Harris County MUD # 132 - Water Plant # 2	19441 W Lake Houston Pkwy	PM1YGNLDE L	Annual Generator Electrical Load Test for a Generator	12-M	3/26/2021	3/1/2022
	HC132	HC132-WP2		19441 W Lake Houston Pkwy	PM1YMCHL	Annual Mechanical Lubrication PM (Mechanical)	12-M	3/23/2021	3/1/2022
	HC132	HC132-WP2	Harris County MUD # 132 - Water Plant # 2	19441 W Lake Houston Pkwy		Six Month Mechanical Lubrication PM (Mechanical)	6-M	9/21/2021	3/1/2022
	HC132	HC132-WP1	Harris County MUD # 132 - Water Plant # 1	8502 Rebawood Dr	PM3MMCHL	Three Month Mechanical Lubrication PM (Mechanical)	3-M	12/15/2021	3/1/2022
	HC132	HC132-WP2	Harris County MUD # 132 - Water Plant # 2	19441 W Lake Houston Pkwy	PM3MMCHL	Three Month Mechanical Lubrication PM (Mechanical)		12/15/2021	3/1/2022
	HC132	HC132-LS1	Harris County MUD # 132 - Lift Station # 1	Rd E	PM1YESCN	Annual Electrical System & MCC PM (Electrical)	12-M	4/15/2021	4/1/2022
	HC132	HC132-LS1	Harris County MUD # 132 - Lift Station # 1	Rd E		Six Month Check Valve PM (Mechanical) must verify work type	2-M 8/16/2021		4/1/2022
	HC132	HC132-LS2	Harris County MUD # 132 - Lift Station # 2	Pt	PM1YESCN	Annual Electrical System & MCC PM (Electrical)	12-M	4/2/2021	4/1/2022
	HC132	HC132-LS2	Harris County MUD # 132 - Lift Station # 2	Pt		Lift Station Cleanup	6-M	11/2/2021	4/1/2022
7059	HC132	HC132-LS3	Harris County MUD # 132 - Lift Station # 3	21310 Atascocita Point Dr	PMLSCLEAN	Lift Station Cleanup	6-M	11/2/2021	4/1/2022

HC132 - InfraSMART (Scheduled Maintenance Asset Reliability Tracker)

11 Feb 2022 09:48:39AM CST

Sched#	District	Asset ID	Asset Description	Asset Address	Activity Code	Activity Description	Interval	Last Comp	Next Sched
<u>3103</u>	HC132	HC132-LS3	,	21310 Atascocita	PM1YESCN	Annual Electrical System	12-M	4/2/2021	4/1/2022
			Station # 3	Point Dr		& MCC PM (Electrical)			
<u>3291</u>	HC132	HC132-WP1	Harris County MUD # 132 -	8502 Rebawood	PM1YCHMFD		12-M	5/4/2021	4/1/2022
			Water Plant # 1	Dr		System PM			
						(Chlorination) must verify			
<u>3104</u>	HC132	HC132-WP1	Harris County MUD # 132 -	8502 Rebawood	PM1YESCN	Annual Electrical System	12-M	4/13/2021	4/1/2022
			Water Plant # 1	Dr		& MCC PM (Electrical)			
<u>3292</u>	HC132	HC132-WP2	Harris County MUD # 132 -	19441 W Lake	PM1YCHMFD	Annual Chemical Feed	12-M	5/4/2021	4/1/2022
			Water Plant # 2	Houston Pkwy		System PM			
						(Chlorination) must verify			
3105	HC132	HC132-WP2	Harris County MUD # 132 -	19441 W Lake	PM1YESCN	Annual Electrical System	12-M	4/14/2021	4/1/2022
			Water Plant # 2	Houston Pkwy		& MCC PM (Electrical)			
<u>1394</u>	HC132	HC132-LS1	Harris County MUD # 132 - Lift	8411 Fm 1960	PM3MADLR	Three Month	3-M	11/29/2021	5/1/2022
			Station # 1	Rd E		Communication & Alarm			
						System PM (Electrical)			
<u>1395</u>	HC132	HC132-LS2	Harris County MUD # 132 - Lift	7603 Kings River	PM3MADLR	Three Month	3-M	11/24/2021	5/1/2022
			Station # 2	Pt		Communication & Alarm			
						System PM (Electrical)			
<u>1396</u>	HC132	HC132-LS3	Harris County MUD # 132 - Lift	21310 Atascocita	PM3MADLR	Three Month	3-M	11/29/2021	5/1/2022
			Station # 3	Point Dr		Communication & Alarm			
						System PM (Electrical)			
1397	HC132	HC132-WP1	Harris County MUD # 132 -	8502 Rebawood	PM3MADLR	Three Month	3-M	11/29/2021	5/1/2022
			Water Plant # 1	Dr		Communication & Alarm			
						System PM (Electrical)			
1398	HC132	HC132-WP2	Harris County MUD # 132 -	19441 W Lake	PM3MADLR	Three Month	3-M	12/2/2021	5/1/2022
			Water Plant # 2	Houston Pkwy		Communication & Alarm			
				-		System PM (Electrical)			

Harris County Municipal Utility District No. 132							
DISPOSITION	NUMBER OF CALLS	PERCENTAGE					
Adjustment Requests	2	1.85%					
Billing Inquiries	27	25.00%					
Call Back no Answer	2	1.85%					
Current Resident/Pulled Meter	3	2.78%					
Delinquency	17	15.74%					
Escalation	0	0.00%					
General Account Inquiries	21	19.44%					
High Consumption	0	0.00%					
IVR/AVR Payment Inquiries	1	0.93%					
Misapplied Payment	0	0.00%					
Miscellaneous	5	4.63%					
MVI	5	4.63%					
MVI/MVO	1	0.93%					
MVO	2	1.85%					
New Service	5	4.63%					
No Water	1	0.93%					
Outbound call to Area Manager/ Other De	4	3.70%					
Password Reset	0	0.00%					
Payment Plan	0	0.00%					
Policy Dispute	0	0.00%					
Reread	0	0.00%					
Service Outages/Leaks	9	8.33%					
Smart Meter Inquiries	0	0.00%					
Tax Assessor	2	1.85%					
Trash Inquiry	0	0.00%					
Water Quality Concern	1	0.93%					

Sample	PWSID	PWS Name	Sample Site	County	Collection	Collection	Collector	Analysis	System	Sample	Source	Chlorine	Total	E. coli
ID	PWSID	PWS Name	Sample Site	County	Date	Time	Collector	Time	Type	Туре	Source	mg/L	Coliform	E. COII
1220525	1010616	HC MUD 132	7722 Twelth Fairway	Harris	01/05/22	12:06	RD	18:00	Public	Distribution	Well	3.00	not found	not found
1220526	1010616	HC MUD 132	20327 Sunny Shore	Harris	01/05/22	12:13	RD	18:00	Public	Distribution	Well	3.30	not found	not found
1220527	1010616	HC MUD 132	20335 Atascocita Shores	Harris	01/05/22	12:21	RD	18:00	Public	Distribution	Well	3.90	not found	not found
1220528	1010616	HC MUD 132	8338 Bunker Bend	Harris	01/05/22	12:28	RD	18:00	Public	Distribution	Well	2.50	not found	not found
1220529	1010616	HC MUD 132	8702 Summit Pines	Harris	01/05/22	12:35	RD	18:00	Public	Distribution	Well	2.60	not found	not found
1221813	1010616	HC MUD 132	7722 Twelth Fairway	Harris	01/14/22	11:34	RD	17:30	Public	Distribution	Well	3.10	not found	not found
1221814	1010616	HC MUD 132	Woods on Fairway 16	Harris	01/14/22	11:41	RD	17:30	Public	Distribution	Well	2.90	not found	not found
1221815	1010616	HC MUD 132	8602 Pine Shores	Harris	01/14/22	11:48	RD	17:30	Public	Distribution	Well	2.60	not found	not found
1221816	1010616	HC MUD 132	8702 Summit Pines	Harris	01/14/22	11:55	RD	17:30	Public	Distribution	Well	3.00	not found	not found
1221825	1010616	HC MUD 132	7068 FM 1960 24 Fitness	Harris	01/14/22	13:04	RD	17:30	Public	Distribution	Well	2.80	not found	not found

				INFRAN	MARK Work O	rder					
District	: HC132	WO# : 2	316981	Dept: 5	725 WO Type: L	S Res	sp: MTX	Issued:	8/11/2020		
Asset ID	/Description:	HC132-LS1/H	arris Cour	nty MUD #	132 - Lift Station # 1						
Activity	Code/Description	on: MTXLSF	REP/Gene	eral Repair	of a Lift Station Asse	et					
Address	ddress/Location: 8411 Fm 1960 Rd E Sched:										
Addition	dditional Address/Location or Task Details: Check generator smoking - natural gas-										
Req By:	eq By: David Assigned To: Accounts Receivable GL Code: 40800										
Utility S	UCC Start: UCC End:										
OLD	Meter ID:		Read:		MIU:		Special (reventative aintenance		
NEW	Meter ID:		Read:		MIU:		Gallons	Flushed:			
Date Co	mplete: 11/	19/2021	Attachm	ents: 4	Backcharge To:		L-B-S:				
Mater	ial / Inventory ID	Vendo	or / Descr	<u>ription</u>		PO# / P-Ca	rd Qty	<u>'</u>	<u>Price</u>		
PO		Kentech in	nv# 28451			109725	1.00		\$31,553.72		
PO		Kentech in	nv# 28765			128515	1.00		\$2,090.00		
Labor	/ Equipment ID		Job Class		Date	Time In	Time ()t	OT?		
Labor	/ Equipment ID	3	JOD CIASS	<u> </u>	<u>Date</u>	<u>IIIIIe III</u>	<u> </u>	<u>Jul</u>	<u>01 r</u>		
Milestor	ne: Closed	Invoice#:	1135860	<u> </u>	Date Invoiced: 2	/7/2022	Total Pri	ce:	\$33,643.72		
	Milestone:ClosedInvoice#:1135860Date Invoiced:2/7/2022Total Price:\$33,643.72Mgr Rev Req:NoBid Price:\$0.00Manager Name:Billing Notification:No										
_	-	uild genset an			failing. issued PO to	o replace. repl					

Page 1 of 1

KENTECH INC. PO BOX 3022 HUMBLE, TX 77347 OFFICE 281-358-0980 FAX 281-354-8895 INVOICE # 28451

DATE 8/17/2021

BILL

TO INFRAMARK-HOUSTON ATTN RICK ACKER

13931 SERVICE CENTER RD, BLDG 1

TOMBALL, **TX**, **77377**

Ship To

EMAIL MARK & RICK INVOICES

ap@inframark.com

	P.O. NUMBER	TERMS		PF	ROJECT	
PO#109725		NET/30	2943	34		
ITEM	DESCRIPTION	Q	TY	PRICE	Tax1	AMOUNT
SIR00022	SERVICE-SUBCONTRACTOR-PERFO COMPLETE IN FRAME ENGINE BUILI		;	\$28,685.2 0		\$28,685.20

Sub Total	\$28,685.20
State Tax 0.00% on \$0.00	\$0.00
Total	\$28,685.20

TERMS OF PAYMENT: UNLESS SPECIFIC TERMS OF PAYMENT ARE STATED ABOVE, WHICH SHALL THEN BE THE GOVERNING TERMS, THIS INVOICE SHALL OTHERWISE BE DUE AND PAYABLE AS FOLLOWS: PARTS AND SERVICE-30 DAYS FROM INVOICE DATE; EQUIPMENT SALES-PAYMENT IN ADVANCE, PRIOR TO DELIVERY OF THE EQUIPMENT. A SERVICE CHARGE OF 1.5% PER MONTH WILL BE CHARGED ON UNPAID BALANCE IF NOT PAID WITHIN THE INITIAL TERM.

THANK YOU FOR YOUR BUSINESS!

KENTECH INC. PO BOX 3022 HUMBLE, TX 77347 OFFICE 281-358-0980 FAX 281-354-8895

INVOICE # 28765 DATE 10/20/2021

BILL TO

INFRAMARK-HOUSTON ATTN RICK ACKER

13931 SERVICE CENTER RD, BLDG 1

TOMBALL, TX, 77377

Ship To **EMAIL MARK & RICK INVOICES** ap@inframark.com HC132-LS1

	P.O. NUMBER	TERM	vis 💮	PROJECT					
MARK		NET/30	3.	1020					
DATE		DESCRIPTION	QTY	PRICE	Tax1	AMOUN			
9/24/21	INSTALL NEW TUR	BO ON 14KW CUMMINS U	TIV						
	TURBO	**************************************	1	\$1,900.00	ev s	\$1,900.0			
	Approved Mark Lang	grord							
	Project #: <u>HC137</u> Item #: <u>STR000 27</u>	_							
	W/O #: 2316981 Dept #: 5725								
	Billable? YesNo								
	PO#: Rocieved								
	PO #:				·				

TERMS OF PAYMENT: UNLESS SPECIFIC TERMS OF PAYMENT ARE STATED ABOVE, WHICH SHALL THEN BE THE GOVERNING TERMS, THIS INVOICE SHALL OTHERWISE BE DUE AND PAYABLE AS FOLLOWS: PARTS AND SERVICE-30 DAYS FROM INVOICE DATE; EQUIPMENT SALES-PAYMENT IN ADVANCE, PRIOR TO DELIVERY OF THE EQUIPMENT. A SERVICE CHARGE OF 1.5% PER MONTH WILL BE CHARGED ON UNPAID BALANCE IF NOT PAID WITHIN THE INITIAL TERM.

Total

State Tax 0.00% on \$0.00

\$0.00

\$1,900.00

		•	INFRAN	MARK Work C	Order				
District: HC132	WO# : 2	679341	Dept: 5	725 WO Type :	LS	Resp:	MTX	Issued:	10/11/2021
Asset ID/Description: HC	132-LS1/Ha	arris Coun	ty MUD #	132 - Lift Station #	1				
Activity Code/Description:	MTXLSF	REP/Gene	ral Repair	of a Lift Station As	set				
Address/Location: 841	1 Fm 1960	Rd E						Sched:	
Additional Address/Location	on or Task	Details:	Worldw	vide Generator					
Req By:		Assigne	d To: Acc	ounts Receivable			GL Code:	40800	
Utility Staking #:				UCC Start:			UCC End		
OLD Meter ID:		Read:		MIU:		Specia			anned aintenance
NEW Meter ID:		Read:		MIU:			Gallons F	lushed:	
Date Complete: 1/31/2	2022	Attachm	ents: 1	Backcharge To:			L-B-S:		
Material / Inventory ID	Vendo	r / Descr	<u>iption</u>		PO# /	P-Card	<u>Qty</u>		<u>Price</u>
PO	Worldwide inv# Inv-Q-		oducts		127296		1.00		\$4,011.70
Labor / Equipment ID		lob Class	<u>i</u>	<u>Date</u>	Tim	ne In	Time O	ut	OT?
Milestone: Closed Mgr Rev Req: No	Invoice#:	1135860		Date Invoiced: Manager Name:	2/7/2022		Total Pric		\$4,011.70 : No
Field Comments:	er Responsil				D/Reason:				

Page 1 of 1



5711 Brittmoore Rd. Houston, TX 77041 Direct: 713-538-2090 Main: 713-434-2300 **RENTAL INVOICE**

Invoice #: Contract #: Date:

Inv-Q-056839 C-050258 10/05/2021

Bill To:
Inframark
13931 Service Center Rd
Tomball, TX 77377

P.O. No. Terms							
PO Needed Net 30							
Customer Contact Preference:							
Mail							
A/P Email: ashley.miller@inframark.com							

CC Email: rick.acker@inframark.com

RENTAL PERIOD: 09/08/2021 - 10/05/2021 = 28 DAYS

Item	Description	Qty	Amount
004256	200KW-Standbym HC132, , 277/480/ 3 Phase	1	\$2,857.00
	4/0 Cable 50 ft, ,	5	\$310.00
	4/0 Female Pigtail, ,	5	\$240.00
	4/0 Male Pigtail, ,	5	\$240.00
Prepared by: aglover	@wpowerproducts.com	Subtotal	\$3,647.00
		TERP Tax (1.5%) Sales Tax (8.25%) Prepayment	\$0.00 \$0.00
		Convenience Fee (3%) Balance Due:	\$3,647.00

Thank you for your business. Please remit payment per terms on the invoice.

There will be a 1.5% interest (18% per annum) charge per month on late invoices and 3% fee for all Credit Card payments.

Wire Instructions:

Beneficiary: Worldwide Power Products

Account: 5500170047 Bank: Cadence Bank 1108 Hwy 182

East Starkville, MS 39759

ABA: 062206295 SWIFT: CDBKUS44

MS142 MISC. Toll. \$7.00 S15.40 Manager Name: Date Summary Summar					INFRA	MARK	Work	Order				
Addits	Distric	t: HC132	WO#: 2	757507	Dept:	5060 W	O Type:	MS	Resp:	CSEM	Issued:	1/12/2022
Additional Address/Location or Task Details: Jet S/S line due to back up. Req By: Dylan Ellis - 281-312-9669 Asigned To: Accounts Receivable UCC End: UIIIITY Staking #: UCC Start: UCC End: OLD Meter ID: Read: MIU: Special Class: Date Complete: 1/12/2022 Atlanhemits: MIU: Gallons Flushed: Date Complete: 1/12/2022 Altachemits: MIU: Gallons Flushed: Date Complete: 1/12/2022 Gallons Flushed: Gallons Flushed: Date Complete: 1/12/2022 Gallons Flushed: Gallons Flushed: Date Complete: 1/12/2022 Gallons Flushed: Gallons Flushed: Date Date Complete: 1/12/2022 Gallons Flushed: Gallons Flushed: Date Date Date Date	Asset II	D/Description: /										
Addition or Task Details: Deta	Activity	Code/Description:	MSJET/	Sewer Sy	ystem Ma	in Line Cle	eaning					
Req By: Dylan Ellis - 281 - 312 - 9669 Assigned To: Accounts Receivable UCC Ent: UCC E	Addres	s/Location: 871	0 FM 1960	E							Sched:	
UcC Start: UCC Start: UCC Start: UCC Start: Special Class: Sp	Additio	nal Address/Location	on or Task	Details:	Jet S	/S line due	e to back ι	лр.				
NEW Meter ID	Req By	: Dylan Ellis - 281-	312-9669	Assign	ed To: A	ccounts R	eceivable			GL Code:	41400	
NEW Meter ID ID ID ID ID ID ID I	Utility S	Staking #:				UCC S	tart:			UCC End	:	
Date Complete: 1/12/□□□ Attachments: 0 Backcharge To: L-B-S: Material / Inventory ID Vendor / Description PO# / P-Card Qty Price SA0012 Gloves - Sol-Vex - Green 2.00 \$5.91 MS142 MISC, Toll. \$7.00	OLD	Meter ID:		Read:		MIU:				Special C	lass:	
Material / Inventory ID	NEW	Meter ID:		Read:		MIU:				Gallons F	lushed:	
SA0012 Gloves - Sol-Vex - Green 2.00 \$5.91 MS142 MISC. Toll. \$7.00 2.00 \$15.40 MSC. Toll. \$7.00 3.00 \$15.40 MSC. Toll. \$7.00 4.00 \$1.00 MSC. Toll. \$7.00 4.00 \$1.00 MSC. Toll. \$7.00 4.00 \$1.00 MSC. Toll. \$7.00 4.00 \$1.260.00 MSC. Toll. \$7.12 4.00 4.00 MSC. Toll. \$7.12 4.00 4.00 MSC. Toll. \$7.12 4.00 4.00 MSC. Toll. \$7.00 4.00 4.00 MSC. Solve \$7.12 5.50 5.00 <t< td=""><td>Date Co</td><td>omplete: 1/12/2</td><td>2022</td><td>Attachn</td><td>nents: 0</td><td>Backcl</td><td>harge To:</td><td></td><td></td><td>L-B-S:</td><td></td><td></td></t<>	Date Co	omplete: 1/12/2	2022	Attachn	nents: 0	Backcl	harge To:			L-B-S:		
MS142 MISC. Toll. \$7.00	Mate	rial / Inventory ID	Vendo	or / Desc	ription			<u>PO# /</u>	P-Card	Qty		<u>Price</u>
Milestone: Closed Invoice#: 1135860 Manager Name: Billing Notification: No	SA0012		Gloves - S	ol-Vex -	Green					2.00		\$5.91
700529 - Jose Angel 1/11/2022 6.50 Y \$0.00 700529 - Jose Angel 1/11/2022 0.50 N \$0.00 701406 - Kevin Gutierrez 1/11/2022 6.50 Y \$524.89 701406 - Kevin Gutierrez 1/11/2022 0.50 N \$26.92 TX621142 - Vactor Truck w/ Operator VTRTRK 1/11/2022 7.00 N \$1,260.00 TX109008 - Maintenance Truck MTRK 1/11/2022 7.00 N \$224.00 Truck 1/11/2022 7.00 N \$224.00 Milestone: Closed Invoice#: 1135860 Date Invoiced: 2/7/2022 Total Price: \$2,057.12 Mgr Rev Req: No Bid Price: \$0.00 Manager Name: Billing Notification: No	MS142		MISC. Toll	1. \$7.00						2.00		\$15.40
700529 - Jose Angel 1/11/2022 6.50 Y \$0.00 700529 - Jose Angel 1/11/2022 0.50 N \$0.00 701406 - Kevin Gutierrez 1/11/2022 6.50 Y \$524.89 701406 - Kevin Gutierrez 1/11/2022 0.50 N \$26.92 TX621142 - Vactor Truck w/ Operator VTRTRK 1/11/2022 7.00 N \$1,260.00 TX109008 - Maintenance Truck MTRK 1/11/2022 7.00 N \$224.00 Truck 1/11/2022 7.00 N \$224.00 Milestone: Closed Invoice#: 1135860 Date Invoiced: 2/7/2022 Total Price: \$2,057.12 Mgr Rev Req: No Bid Price: \$0.00 Manager Name: Billing Notification: No												
700529 - Jose Angel 1/11/2022 6.50 Y \$0.00 700529 - Jose Angel 1/11/2022 0.50 N \$0.00 701406 - Kevin Gutierrez 1/11/2022 6.50 Y \$524.89 701406 - Kevin Gutierrez 1/11/2022 0.50 N \$26.92 TX621142 - Vactor Truck w/ Operator VTRTRK 1/11/2022 7.00 N \$1,260.00 TX109008 - Maintenance Truck MTRK 1/11/2022 7.00 N \$224.00 Truck 1/11/2022 7.00 N \$224.00 Milestone: Closed Invoice#: 1135860 Date Invoiced: 2/7/2022 Total Price: \$2,057.12 Mgr Rev Req: No Bid Price: \$0.00 Manager Name: Billing Notification: No												
700529 - Jose Angel 1/11/2022 6.50 Y \$0.00 700529 - Jose Angel 1/11/2022 0.50 N \$0.00 701406 - Kevin Gutierrez 1/11/2022 6.50 Y \$524.89 701406 - Kevin Gutierrez 1/11/2022 0.50 N \$26.92 TX621142 - Vactor Truck w/ Operator VTRTRK 1/11/2022 7.00 N \$1,260.00 TX109008 - Maintenance Truck MTRK 1/11/2022 7.00 N \$224.00 Truck 1/11/2022 7.00 N \$224.00 Milestone: Closed Invoice#: 1135860 Date Invoiced: 2/7/2022 Total Price: \$2,057.12 Mgr Rev Req: No Bid Price: \$0.00 Manager Name: Billing Notification: No												
700529 - Jose Angel 1/11/2022 6.50 Y \$0.00 700529 - Jose Angel 1/11/2022 0.50 N \$0.00 701406 - Kevin Gutierrez 1/11/2022 6.50 Y \$524.89 701406 - Kevin Gutierrez 1/11/2022 0.50 N \$26.92 TX621142 - Vactor Truck w/ Operator VTRTRK 1/11/2022 7.00 N \$1,260.00 TX109008 - Maintenance Truck MTRK 1/11/2022 7.00 N \$224.00 Truck 1/11/2022 7.00 N \$224.00 Milestone: Closed Invoice#: 1135860 Date Invoiced: 2/7/2022 Total Price: \$2,057.12 Mgr Rev Req: No Bid Price: \$0.00 Manager Name: Billing Notification: No												
700529 - Jose Angel 1/11/2022 6.50 Y \$0.00 700529 - Jose Angel 1/11/2022 0.50 N \$0.00 701406 - Kevin Gutierrez 1/11/2022 6.50 Y \$524.89 701406 - Kevin Gutierrez 1/11/2022 0.50 N \$26.92 TX621142 - Vactor Truck w/ Operator VTRTRK 1/11/2022 7.00 N \$1,260.00 TX109008 - Maintenance Truck MTRK 1/11/2022 7.00 N \$224.00 Truck 1/11/2022 7.00 N \$224.00 Milestone: Closed Invoice#: 1135860 Date Invoiced: 2/7/2022 Total Price: \$2,057.12 Mgr Rev Req: No Bid Price: \$0.00 Manager Name: Billing Notification: No												
700529 - Jose Angel 1/11/2022 6.50 Y \$0.00 700529 - Jose Angel 1/11/2022 0.50 N \$0.00 701406 - Kevin Gutierrez 1/11/2022 6.50 Y \$524.89 701406 - Kevin Gutierrez 1/11/2022 0.50 N \$26.92 TX621142 - Vactor Truck w/ Operator VTRTRK 1/11/2022 7.00 N \$1,260.00 TX109008 - Maintenance Truck MTRK 1/11/2022 7.00 N \$224.00 Truck 1/11/2022 7.00 N \$224.00 Milestone: Closed Invoice#: 1135860 Date Invoiced: 2/7/2022 Total Price: \$2,057.12 Mgr Rev Req: No Bid Price: \$0.00 Manager Name: Billing Notification: No												
700529 - Jose Angel 1/11/2022 6.50 Y \$0.00 700529 - Jose Angel 1/11/2022 0.50 N \$0.00 701406 - Kevin Gutierrez 1/11/2022 6.50 Y \$524.89 701406 - Kevin Gutierrez 1/11/2022 0.50 N \$26.92 TX621142 - Vactor Truck w/ Operator VTRTRK 1/11/2022 7.00 N \$1,260.00 TX109008 - Maintenance Truck MTRK 1/11/2022 7.00 N \$224.00 Truck 1/11/2022 7.00 N \$224.00 Milestone: Closed Invoice#: 1135860 Date Invoiced: 2/7/2022 Total Price: \$2,057.12 Mgr Rev Req: No Bid Price: \$0.00 Manager Name: Billing Notification: No												
700529 - Jose Angel 1/11/2022 6.50 Y \$0.00 700529 - Jose Angel 1/11/2022 0.50 N \$0.00 701406 - Kevin Gutierrez 1/11/2022 6.50 Y \$524.89 701406 - Kevin Gutierrez 1/11/2022 0.50 N \$26.92 TX621142 - Vactor Truck w/ Operator VTRTRK 1/11/2022 7.00 N \$1,260.00 TX109008 - Maintenance Truck MTRK 1/11/2022 7.00 N \$224.00 Truck 1/11/2022 7.00 N \$224.00 Milestone: Closed Invoice#: 1135860 Date Invoiced: 2/7/2022 Total Price: \$2,057.12 Mgr Rev Req: No Bid Price: \$0.00 Manager Name: Billing Notification: No						_						
700529 - Jose Angel 1/11/2022 0.50 N \$0.00 701406 - Kevin Gutierrez 1/11/2022 6.50 Y \$524.89 701406 - Kevin Gutierrez 1/11/2022 0.50 N \$26.92 TX621142 - Vactor Truck w/ Operator 7 0.00 N \$1,260.00 Operator TX109008 - Maintenance MTRK 1/11/2022 7.00 N \$224.00 TX109008 - Maintenance MTRK 1/11/2022 7.00 N \$224.00 Truck 1/11/2022 7.00 N \$224.00 Twock 1/11/2022 7.00 N \$224.0			<u>.</u>	Job Clas	<u>s</u>				<u>nits</u>			
701406 - Kevin Gutierrez 1/11/2022 6.50 Y \$524.89 701406 - Kevin Gutierrez 1/11/2022 0.50 N \$26.92 TX621142 - Vactor Truck w/ Operator VTRTRK 1/11/2022 7.00 N \$1,260.00 TX109008 - Maintenance Truck MTRK 1/11/2022 7.00 N \$224.00 Truck Important of the company of the		•						1 1 1				
T01406 - Kevin Gutierrez T0040 T01406 - Kevin Gutierrez T0040 T01406 - Kevin Gutierrez T0040 T0400						1 1 1						
TX621142 - Vactor Truck w/ Operator VTRTRK 1/11/2022 7.00 N \$1,260.00 TX109008 - Maintenance Truck MTRK 1/11/2022 7.00 N \$224.00 Truck Important tr										-		· · · · · · · · · · · · · · · · · · ·
Operator TX109008 - Maintenance Truck MTRK 1/11/2022 7.00 N \$224.00 Truck Image: Closed Milestone: Closed Mgr Rev Req: No Invoice#: 1135860 Date Invoiced: 2/7/2022 Total Price: \$2,057.12 \$2,057.12 Mgr Rev Req: No Bid Price: \$0.00 Manager Name: Billing Notification: No						1 1 1						
Truck 6 7 <td></td> <td></td> <td>VIRIRK</td> <td></td> <td></td> <td>1/11/20</td> <td>)22</td> <td>7.00</td> <td></td> <td>N</td> <td></td> <td>\$1,260.00</td>			VIRIRK			1/11/20)22	7.00		N		\$1,260.00
Milestone: Closed Invoice#: 1135860 Date Invoiced: 2/7/2022 Total Price: \$2,057.12 Mgr Rev Req: No Bid Price: \$0.00 Manager Name: Billing Notification: No		08 - Maintenance	MTRK			1/11/20)22	7.00		N		\$224.00
Mgr Rev Req: No Bid Price: \$0.00 Manager Name: Billing Notification: No	Truck					-						
Mgr Rev Req: No Bid Price: \$0.00 Manager Name: Billing Notification: No						-						
Mgr Rev Req: No Bid Price: \$0.00 Manager Name: Billing Notification: No												
Mgr Rev Req: No Bid Price: \$0.00 Manager Name: Billing Notification: No												
Mgr Rev Req: No Bid Price: \$0.00 Manager Name: Billing Notification: No	Milesto	ne: Closed	Invoice#:	113586	0	Date In	voiced:	2/7/2022		Total Price	e:	\$2,057.12
Field Comments: Let 150 feet (fellow energters instructions) Week down the enterpoliting let	Mgr Re	v Req: No	Bid Price:		\$0.0	00 Manag	er Name:			Billing No	otification:	No
rield Comments. Det 150 leet (follow operators instructions) wash down the apts. parking lot.	Field Co	omments: Jet 15	0 feet (follo	w operat	ors instru	ctions) Wa	sh down	the apts. pa	arking lot.			
	No Prob	lom Found Creat	or Boomen-!	hilitar N	ow WO	Now Asset	\/a!d \&	O/Pagaan-				
No Droblem Found - Customer Been enablility - New WO - New Asset - Void WO/Decomp	NO Prob	iem Found Customo	er Kesponsi	DIIITY N	ew WO			O/Reason:				
No Problem Found Customer Responsibility New WO New Asset Void WO/Reason: Page 1 of 1						i age i	J					

			INFR	AMA	RK Work	Order				
District: HC132	WO#:	2758746	Dept:	5820	WO Type:	MS	Resp:	CD	Issued:	1/13/2022
Asset ID/Description: /										
Activity Code/Description:	CDM	SRPR/Repa	air, Repla	ce, Adj	ust, Reconditi	on a Sewer	System	Asset		
Address/Location: 720	08 Fm 19	60 E							Sched:	
Additional Address/Locati	on or Ta	sk Details:			ne store on At		where w	e need mark	kedEmerge	ency Cross
Req By: dylan ellis		Δesign			Repair sewer s Receivable	main		GL Code:	40700	
Utility Staking #: 225132	20984	Assign	eu 10. /		C Start: 1/1	3/2022 8:45	5 AM	UCC End:		
OLD Meter ID:	20001	Read:		MIL		0,2022 0.10	, , , , , ,	Special C		
NEW Meter ID:	MIL				Gallons F					
Date Complete: 1/13/2	2022	Read:	nents:		ckcharge To:			L-B-S:		
Material / Inventory ID	7	J. 1011 90 101		P-Card	Qtv		Price			
MS72	MISC. F	ndor / Desc Photos	<u>p</u>			1 0 11 1	<u> </u>	4.00		\$5.94
PCard	_	's Supply				pcard		1.00		\$616.48
T Gala	Cobain	о очрріў				pouru		1.00		φσ.τσ. το
Labor / Equipment ID		Job Clas	<u>ss</u>		<u>Date</u>	<u>Ur</u>	nits	OT?		<u>Price</u>
605835 - Billy T McCarthy	CC			1/1:	3/2022	8.00		N		\$586.89
604247 - Joe Clark	СС			1/1:	3/2022	8.00		N		\$486.78
002860 - Arnoldo Cuevas	TECH			1/1:	3/2022	8.00		N		\$597.13
TX116111 - Crew Truck	CRWTF	RK		1/1:	3/2022	8.00		N		\$320.00
TX120412 - Maintenance	MTRK			1/1:	3/2022	8.00		N		\$256.00
Truck				'						•
TX404213 - *Excavation	EXCAV	EQ		1/1:	3/2022	8.00		N		\$440.00
Equipment (Hourly)										
TX416113 - Utility Trailer	UTLTLF	₹		1/1:	3/2022	8.00		N		\$80.00
TX316112 - Mini Excavator	EXVTR	1		1/1:	3/2022	8.00		N		\$308.00
#2001										
Milestone: Closed	Invoice	#: 113586	60	Dat	e Invoiced:	2/7/2022		Total Pric	e:	\$3,697.22
Mgr Rev Req: No	Bid Pri	ce:	\$0.	00 Ma ı	nager Name:			Billing No	tification:	Yes
and r contra were	eplaced . actors be done we	we had to gan work or	go get m gas ma I made re	naterials in and i	s from vendor requested we	which took stay away f	a while a	and before o a until they v	our parts a were finish	out 7ft section rrived edonce they 81-9256 254-
No Problem Found Custom	er Respo	nsibility N	ew WO	New A	sset Void W ge 1 of 1	O/Reason:				

			INF	RA	MARK Work (Order		
Distric	t: HC132	WO#: 2	2766625 Dep	t: 5	5060 WO Type :	MS Res	p: CSEM	Issued: 1/24/2022
Asset II	D/Description: /							
Activity	Code/Description:	MSJET	/Sewer System	Main	Line Cleaning			
Addres	s/Location: 871	0 FM 1960	Ε					Sched:
Additio	nal Address/Location	on or Task	k Details: J	et S/S	S line due to back ι	ıp.		
Req By	: jimmy miles- 281-	-623-8499	Assigned To	: Acc	counts Receivable		GL Code:	41400
Utility S	Staking #:				UCC Start:		UCC End:	
OLD	Meter ID:		Read:		MIU:		Special C	lass:
NEW	Meter ID:		Read:		MIU:		Gallons F	lushed:
Date Co	omplete: 1/25/2	2022	Attachments	: 0	Backcharge To:		L-B-S:	
Mate	rial / Inventory ID	<u>Vend</u>	lor / Descriptio	<u>n</u>		PO# / P-Car	rd Qty	<u>Price</u>
SA0012		Gloves - S	Sol-Vex - Greer	1			3.00	\$8.86
MS142		MISC. To	II. \$7.00				2.00	\$15.40
	or / Equipment ID		Job Class		<u>Date</u>	<u>Units</u>	OT?	<u>Price</u>
	- Arturo Vasquez				1/24/2022	2.00	N	\$0.00
700372 Carlos	- Jose Sandoval				1/24/2022	2.00	N	\$114.54
701445	- Isaiah Charles				1/24/2022	2.00	N	\$148.41
TX6191 Operato	55 - Vactor Truck w/ or	VTRTRK			1/24/2022	4.00	N	\$720.00
TX1191 Truck	87 - Maintenance	MTRK			1/24/2022	2.00	N	\$64.00
Milesto	ne: Closed	Invoice#:	: 1135860		Date Invoiced:	2/7/2022	Total Pric	e : \$1,071.21
Mgr Re		Bid Price		\$∩ ∩¢	Manager Name:	ZITIZOZZ	Billing No	. , ,
_	omments: Jet lin		imes to clear bl			in line, manhole l		d missing pieces of the
No Prob	lem Found Custome	er Respons	sibility New Wo	O N	ew Asset Void W	O/Reason:		
					Page 1 of 1			

		IN	FRAN	MARK Work	Order				
District: HC132	WO# : 2	771635 De	pt : 5	060 WO Type :	MS	Resp:	CSEM	Issued:	1/28/2022
Asset ID/Description: /									
Activity Code/Description:	MSJET/	Sewer Syster	m Main	Line Cleaning					
Address/Location: 862	6 Timber V	iew Dr						Sched:	
Additional Address/Location	on or Task	Details:	Jet S/S	line to clear block	age.				
Req By: jimmy miles- 281	-623-8499	Assigned T	o: Acc	ounts Receivable			GL Code:	41400	
Utility Staking #:				UCC Start:			UCC End:		
OLD Meter ID:		Read:		MIU:			Special C	lass:	
NEW Meter ID:		Read:		MIU:			Gallons F	lushed:	
Date Complete: 1/28/2	2022	Attachment	t s: 0	Backcharge To:			L-B-S:		
Material / Inventory ID	Vendo	or / Descripti	<u>ion</u>		PO# /	P-Card	Qty		<u>Price</u>
SA0012	Gloves - S	ol-Vex - Gree	en				2.00		\$5.91
MS142	MISC. Toll	. \$7.00					1.00		\$7.70
Labor / Equipment ID	2	Job Class		<u>Date</u>	U	nits	OT?		<u>Price</u>
604093 - Victor De Luna				1/28/2022	3.00		N		\$0.00
601587 - Francisco Pena Jr				1/28/2022	3.00		N		\$204.63
TX619156 - Vactor Truck w/ Operator	VTRTRK			1/28/2022	4.00		N		\$720.00
TX120243 - Maintenance Truck	MTRK			1/28/2022	3.00		N		\$96.00
Milestone Olesed	1	4405000		Data lavada ad	0/7/0000		Tatal Dala		#4.004.04
Milestone: Closed	Invoice#: Bid Price:	1135860	<u></u> የሰ ሰሰ	Date Invoiced:	2/7/2022		Total Pric		\$1,034.24 No
Mgr Rev Req: No Field Comments: Jet cle		e in house lin		Manager Name:			billing NO	tification:	INO
	er Responsi			ew Asset Void W	O/Reason:				
		,		Page 1 of 1					

INFRAMARK Work Order 2692942 **Dept**: 5820 **WO Type**: MW District: HC132 WO#: Resp: CD Issued: 10/27/2021 Asset ID/Description: **Activity Code/Description:** CDMWRPR/Repair, Replace, Adjust, Recondition a Water System Asset HC132 District Area Address/Location: Sched: Additional Address/Location or Task Details: 7041 fm 1960front easementtown centerrepairing water meter connection Req By: dylan ellis Assigned To: Accounts Receivable GL Code: 40700 **Utility Staking #: UCC Start:** UCC End: Meter ID: Read: MIU: **Special Class: OLD** Meter ID: MIU: Gallons Flushed: NEW Read: **Date Complete:** 10/27/2021 Attachments: 6 **Backcharge To:** L-B-S: **Material / Inventory ID Vendor / Description** PO# / P-Card Qtv **Price** 5.00 \$7.43 MS72 MISC. Photos **PCard** Ace Hardware 1.00 \$36.05 OT? **Labor / Equipment ID Job Class Date Units Price** 700294 - Derrick Johnson **TECH** 10/27/2021 5.50 Ν \$302.01 605835 - Billy T McCarthy CC 10/27/2021 5.50 N \$403.49 700460 - Eduardo Quiroga TECH 10/27/2021 5.50 Ν \$293.69 TX116014 - Maintenance **MTRK** 10/27/2021 5.50 Ν \$176.00 Truck TX119132 - Maintenance **MTRK** 10/27/2021 5.50 Ν \$176.00 Truck TX404215 - *Excavation **EXCAVEQ** 10/27/2021 5.50 Ν \$302.50 Equipment (Hourly) TX417066 - Utility Trailer **UTLTLR** 10/27/2021 5.50 \$55.00 Ν 10/27/2021 TX315029 - Mini Excavator 5.50 N \$211.75 EXVTR1 #2001 1135860 2/7/2022 **Total Price:** Milestone: Closed Invoice#: **Date Invoiced:** \$1.963.92 Mgr Rev Req: **Bid Price:** \$0.00 Manager Name: **Billing Notification:** No **Field Comments:** We saw that the fitting slipped out of the pipe, looked like it was cut a little short, we cut the pvc pipe and added a longer piece, went got fitting, glue and primer, by the time he got back, the rain was coming down real hard, wind blowing vigorously, and it was thundering and lightning. We waited till it slowed down, then we dipped the water out the hole, connected the fittings, let them dry, notified the customer to turn on faucet, turned the water on, saw that there was no leak so we backfilled the area. No Problem Found **Customer Responsibility New WO New Asset** Void WO/Reason: Page 1 of 1

			INFR	MA	RK V	Vork (Order				
District: HC132	WO#:	2704697			_	Type:		Resp:	CD	Issued:	11/8/2021
Asset ID/Description: /						71				1 1 1 1 1 1 1	
Activity Code/Description:	CDM'	WRPR/Repa	air, Repla	ice, Ad	djust, R	econdi	tion a Wa	ter System	Asset		
Address/Location: HC	132 Distr		•		•					Sched:	
Additional Address/Locati	on or Ta	sk Details:	Prov krog		cavatio	n equip	ment for	Texas Hot	Taps to m	nake insertio	n valve behind
Req By: Dylan Ellis		Assigne	ed To: A	ccoun	ts Rec	eivable			GL Cod	e : 40700	
Utility Staking #:				UC	UCC Start:					d:	
OLD Meter ID:				MI	U:				Special	Class:	
NEW Meter ID:	Read:			MI	U:				Gallons	Flushed:	
Date Complete: 11/9/2	/9/2021 Attachments: 15			5 Ba	ckcha	rge To:			L-B-S:		
Material / Inventory ID	<u>Ver</u>	ndor / Desc	<u>ription</u>				PO#	/ P-Card	Qt	У	<u>Price</u>
PO	Texas F	lot Taps inv	# 00178	5			12856	9	1.00		\$11,655.17
PO	Wright 9	Solutions in	/# 31290				12857	70	1.00		\$1,628.00
MS72	MISC. F	Photos							7.00		\$10.40
SA0003		Orange							40.00		\$15.40
MS72	MISC. F								6.00		\$8.91
PCard	Ferguso	on							1.00		\$72.15
<u>Labor / Equipment ID</u>		Job Clas	<u>s</u>			<u>ate</u>		<u>Units</u>	<u>OT</u>	?	<u>Price</u>
700294 - Derrick Johnson	TECH				/8/2021		8.00		N		\$439.29
605835 - Billy T McCarthy	CC				/8/2021		8.00		N		\$586.89
700460 - Eduardo Quiroga Jr	TECH			11/	/8/2021		8.00		N		\$427.19
700294 - Derrick Johnson	TECH			11/	9/2021		2.50		N		\$137.28
605835 - Billy T McCarthy	CC			11/	9/2021		2.50		N		\$183.40
700460 - Eduardo Quiroga Jr	TECH			11/	9/2021		2.50		N		\$133.50
TX116014 - Maintenance Truck	MTRK			11/	/8/2021	l	8.00		N		\$256.00
TX119132 - Maintenance Truck	MTRK			11/	/8/2021		8.00		N		\$256.00
TX404215 - *Excavation Equipment (Hourly)	EXCAV	EQ		11/	/8/2021		8.00		N		\$440.00
TX417066 - Utility Trailer	UTLTLF	₹		11/	/8/2021		8.00		N		\$80.00
TX315029 - Mini Excavator #2001	EXVTR	1		11/	/8/2021		8.00		N		\$308.00
TX116014 - Maintenance Truck	MTRK			11/	/9/2021		2.50		N		\$80.00
TX119132 - Maintenance Truck	MTRK			11/	/9/2021		2.50		N		\$80.00
TX404215 - *Excavation Equipment (Hourly)	EXCAV	EQ		11/	/9/2021		2.50		N		\$137.50
TX417066 - Utility Trailer	UTLTLF)		11	9/2021		2.50		N		\$25.00

Page 1 of 1							
No Problem Found	Customer Respon	nsibility New WO	New Asset V	oid WO/Reason:			
Field Comments: We had contractors to cut up the concrete, once they cut it,we used the excavator to haul it onto the trailer, then we dug up the main line, made sure that the hole was six foot wide and six foot long. Once we dug it out to how the contractors wanted it, we fenced it off with orange fencing. We went got 6" pipe and an a-box to complete the job, once the contractors got done, we backfilled all the way to the valve, placed the pipe over the valve and finished backfilling, once we finished backfilled we cut the pipe down and placed the a-box over it, then lowered it to the grade of the concrete slab.							
Mgr Rev Req: N	lo Bid Pric	:e: \$0	0.00 Manager N	ame:	Billing Notificati	ion: No	
Milestone: Close	d Invoice#	#: 1135860	Date Invoid	ed: 2/7/2022	Total Price:	\$17,056.33	
TX315029 - Mini Ex #2001	cavator EXVTR1		11/9/2021	2.50	N	\$96.25	



PO Box 1036 Montgomery, TX 77356 (832) 966-1031 wesley@wsolutionsllc.com

Invoice

DATE	01/20/2022
INVOICE#	31290
TERMS	NET 30

BILL TO

Inframark Fernando Pena 283 Lockhaven Suite 208 Houston TX, 77073

SERVICE LOCATION

7625 Farm to Market 1960 Humble TX, 77346

JOB#	DATE	PO/REF#	DESCRIPTION						
21625	11/11/2021	128570	Sawcut and demo prior	Sawcut and demo prior to instavalve.					
			Completion Notes: Provide support to complete concrete demo and disposal prior to plug valve installation.						
Job Charges	Job Charges Qty Rate Total								
3 Man Crew w	3 Man Crew w/excavator 4.00 \$175.00 \$700.00								
Supervisor			4.00 \$50.00 \$200.00						
Utility Truck			4.00 \$20.00 \$80.00						
Breaker Hydraulic Ham	ımer		1.00 \$500.00 \$500.00						
Job Subtotal \$1,480.00									
Job Total					\$1,480.00				

CUSTOMER MESSAGE	Invoice Total:	\$1,480.00
Thanks again for the opportunity!	Deposits (-):	\$0.00
Please note our new address above.	Payments (-):	\$0.00
	Total Due:	\$1,480.00

1

INVOICE



Service Address

HC132 Atascocita, TX **Bill To**

Inframark, LLC 32259 Morton Road Brookshire, Texas 77423

(281) 578-4229

Texas Hot Taps

PO Box 988 Katy, Texas 77492-988

Phone: (713) 594-6806

Email: randy@texashottaps.com

Web: www.texashottaps.com SCR-U-2480334

COH-DBE/MBE/SBE 20-6-14560S

 Payment Terms
 30 Days

 Invoice #
 001785

 Date
 11/10/2021

 PO #
 128569

Description Total

	\$10,595.61
EZ Valve 8-inch CI,DI,C900 (9.05-9.15)	\$10,132.11
Fuel Surcharge	\$128.75
Delivery Ea	\$334.75

\$10,595.61
\$10,595.61

Notes:

Scope of Work:

- Mobilized to jobsite.
- Installed ONÉ 8" EZ Valve insertion valve on C900 pipe.

INFRAMARK Work Order

District: HC132 **WO#:** 2758113 **Dept:** 5820 **WO Type:** MW **Resp:** CD **Issued:** 1/12/2022

Asset ID/Description: /

Activity Code/Description: CDMWSL/Repair a Water System Service Line

Address/Location: 8306 Bunker Bend Dr Sched:

Additional Address/Location or Task Details: Tap line leakFront easement None emergency Cross street magnolia glen

Req By:dylan ellisAssigned To:Accounts ReceivableGL Code:40700

 Utility Staking #:
 2251216403
 UCC Start:
 1/14/2022 5:00 PM
 UCC End:

 OLD
 Meter ID:
 Read:
 MIU:
 Special Class:

NEW Meter ID: Read: MIU: Gallons Flushed:

Date Complete: 1/14/2022 Attachments: 9 Backcharge To: L-B-S:

Material / Inventory ID	Vendor / Description		PO# / P-Card	<u>Qty</u>	<u>Price</u>
MS72	MISC. Photos			9.00	\$13.37
BF0044	Coupling - Meter - 3/4" - Brass			1.00	\$7.70
GT0045	Gasket - Meter - Rubber - 3/4" X 1/8"			3.00	\$0.50
TU0006	Tubing - Poly - 1"			15.00	\$7.76
BF0015	Corporation Stop - 1" - Brass - CC X CTS X CC			1.00	\$49.50
PF0132	Coupling - 3/4" - S X S - SCH40			7.00	\$1.93
PF0332	Tee - 3/4" - SCH40			1.00	\$0.33
PF0093	Bushing - 3/4" x 1/2" - SCH40 - S X S			1.00	\$0.28
PP0017	Pipe - 3/4" - SCH40			5.00	\$3.80
Labor / Equipment ID	Job Class	<u>Date</u>	<u>Units</u>	OT?	<u>Price</u>

Labor / Equipment ID	Job Class	<u>Date</u>	<u>Units</u>	OT?	<u>Price</u>
700460 - Eduardo Quiroga Jr	CC	1/14/2022	6.50	N	\$378.30
701376 - Johnathan Whitfield	TECH	1/14/2022	6.50	N	\$416.13
604247 - Joe Clark	TECH	1/14/2022	6.50	N	\$395.51
TX116111 - Crew Truck	CRWTRK	1/14/2022	6.50	N	\$260.00
TX120412 - Maintenance Truck	MTRK	1/14/2022	6.50	N	\$208.00
TX404213 - *Excavation Equipment (Hourly)	EXCAVEQ	1/14/2022	6.50	N	\$357.50
TX416113 - Utility Trailer	UTLTLR	1/14/2022	6.50	N	\$65.00
TX316112 - Mini Excavator #2001	EXVTR1	1/14/2022	6.50	N	\$250.25
TX111066 - Utility Truck	UTLTRK	1/14/2022	6.50	N	\$104.00
TX404215 - *Excavation Equipment (Hourly)	EXCAVEQ	1/14/2022	6.50	N	\$357.50
Milestone: Closed	Invoice#: 1135860	Date Invoiced: 2	/7/2022	Total Price:	\$2,877.33

Mgr Rev Req: No Bid Price: \$0.00 Manager Name: Billing Notification: No Field Comments: Arrived to address, let resident know we'll be digging, called Ucc to locate, began digging around meter box

Arrived to address, let resident know we'll be digging, called Ucc to locate, began digging around meter box to determine where tubing is going, scratched back and dug to main, identified leak, shut off Corp, ran new tubing, replaced customers sprinkler I hit, opened up customers spouts, before opening up u branch, once we did, noticed leak on customer side, made customer aware and said we'd fix even though we didn't do it, 2 different

trips to Lowe's, problem was fixed, backfilled dirt, took pictures, cleaned area, filled out paperwork

No Problem Found Customer Responsibility New WO New Asset Void WO/Reason:



ENGINEER'S REPORT

Date: February 17, 2022

To: Harris County MUD No. 132 Board of Directors

From: Nicholas N. Bailey, P.E.

BGE, Inc.

7. Approve Engineer's Report:

a. Annual Tank Evaluations: Update

Tank	Next Evaluation	Age/Last Recoat	Comments
WP2 welded GST	N/A	2011/2021	2021: Full rehab currently underway.
WP1 HPT1	July-22	1997/2018	2021: Exterior and interior. Good overall condition.
WP1 HPT3	July-22	2010/2018	2021: Exterior and interior. Good overall condition.
WP1 bolted GST	July-22	1996/2018	2021: Exterior and interior. Fair overall condition.
WP2 HPT1	Oct-22	2014	2021: Exterior only. Fair overall condition. No corrective action recommended at this time.
WP1 HPT2	N/A	1998/2021	2021: Full rehab currently underway.
WP2 bolted GST	Oct-22	1994/Unknown	2021: Overall fair exterior condition with mild corrosion present. Exterior inspection only.
WP1 welded GST	Oct-22	2010	2021: Exterior only. Fair overall condition.
WP2 HPT2	May-22	2019	2021: Exterior and interior: Good overall condition.

We should begin to perform the 2022 tank inspections this spring or summer.

b. Capital Improvement Projects:

Engineer's Report Harris County MUD No. 132 February 17, 2022 Page 2 of 4

i. Waterline Replacement, Phase 2: ACTION ITEM

The contractor, Android Construction Services, LLC, is finishing installation of the water lines and switchovers of the service connections, along with site restoration in completed areas. We do not have a pay estimate this month but do have a request for change order for additional 2" service connections and the tie-in to the existing 6" meter in vault for the golf course. We are presenting and recommending approval of Change Order No. 4 in the amount of \$30,024.13 (copy attached).

The scope of Phase 2 includes replacement of the waterlines in the Pinehurst of Atascocita Sect 2, Atascocita Villas Sect 1, Club Point at Pinehurst of Atascocita Sect 3, and Atascocita Shores Section 2 platted subdivision sections.

ii. Waterline Replacement, Phase 3: ACTION ITEM

We have resubmitted revised construction plans to the City of Houston for final approval. We are requesting the Board's authorization to advertise for bids pending final approval. We estimate the Phase 3 construction cost to be approximately \$2,350,000.

The scope of Phase 3 includes Pinehurst of Atascocita Section 1, Pinehurst of Atascocita Section 9, and Golf Villas of Atascocita (Pinehurst of Atascocita Section 3, Reserve A).

iii. Rehabilitation of Lift Station Nos. 2 and 3: ACTION ITEM

The contractor, T. Gray Utility & Rehab, is now finishing work at Lift Station No. 2. We are presenting and recommending Pay Estimate No. 3 in the amount of \$34,120.13 to T. Gray Utility & Rehab (copy attached).

iv. Rehabilitation of Water Plant Facilities: ACTION ITEM

The contractor, D&M Tank, LLC, is now substantially complete with work on the project. The final inspection was held last week. We are presenting and recommending payment of Pay Estimate No. 4 in the amount of \$56,745.00 to D&M Tank, LLC (copy attached).

The scope of the project includes rehabilitation of the Welded Ground Storage Tank (GST) at Water Plant No. 2 (WP2) and the Hydropneumatic Tank No. 2 (HPT2) at Water Plant No. 1 (WP1).

Engineer's Report Harris County MUD No. 132 February 17, 2022 Page 3 of 4

v. Lift Station No. 1 Driveway: **Update**

TxDOT has set temporary pavement along FM1960 in front of the lift station at a location and elevation that makes the driveway into the facility very steep and limits facility access. Inframark is setting up a site meeting with the TxDOT reps to discussion the situation. We also are working on design on the site pavement improvements on the lift station property, which will include improvements to the area to the east of the existing lift station fence. We will coordinate with TxDOT regarding installation of a new driveway to the east of the existing one.

vi. Kings River Road Drainage: Update

We have addressed review comments from Harris County and have resubmitted for final approvals. The project scope consists of lowering of the roadside ditch on the south side of Kings River Road, which will help facilitate drainage in the areas behind the houses on the east side of Kings Crown Ct.

vii. Point Holes 8 and 9 Drainage Improvements: Update

The contractor, Compact TX Contracting, Inc., continues work on the project. They expect to be finished next week. The project involves drainage improvements with swales (no pipe) across Point Holes 8 and 9, which will help take flow out of the Sunny Shores drainage system. We do not have a pay estimate to present at this month's meeting.

Additional Drainage Areas: Update

Below is our list of areas of potential drainage improvements:

1. Drainage Channel Outfall to Atascocita Shores – We remain concerned about the area of the drainage channel between the bulkhead/weir and the outfall at Atascocita Shores Drive, especially in light of the recent fill that has been placed on the adjacent parcel to its south. There are a number of areas where a significant amount of dirt and silt have built up, which impedes the drainage capabilities of the channel and reduces the amount of storage capacity in the channel during large rainfall events. I will keep an eye out for partnership programs with Harris County

c. Atascocita Joint Operations Board: Update

The board met on Tuesday. An updated CIP was presented for approval.

Engineer's Report Harris County MUD No. 132 February 17, 2022 Page 4 of 4

d. Development Plan Reviews: Update

We also have received and reviewed plans for a proposed buildout for a Heartland Dental in the retail center at 6500 FM 1960 E.

e. Review and Authorize Capacity Commitments: ACTION ITEM

We received a capacity commitment request (copy attached) for 17,136 gallons per day of water and wastewater for a proposed 144 unit apartment development at 20001 Atascocita Shores Drive. This is the tract on the west side of Atascocita Shores, between the new convenience store and the drainage channel. The District has the capacity to serve the proposed development, and upon Board approval, we will draft a capacity commitment letter for execution.

ACTION ITEMS:

- 1. Approve Change Order No. 4 for the Waterline Replacement, Phase 2.
- 2. Authorize advertisement for bids on the Waterline Replacement, Phase 3 project pending final approval.
- 3. Approve Pay Estimate No. 3 to T. Gray Utility & Rehab for the Lift Station 2 and 3 Rehabilitation.
- 4. Approve Pay Estimate No. 3 to D&M Tank, LLC for the Water Plant 1 and 2 Rehabilitation.
- 5. Approve capacity commitment letter for proposed apartment development on Atascocita Shores Drive.

Harris County MUD No. 132

CHANGE ORDER

DATE:

WATERLINE REPLACEMENT PHASE 2

PROJECT:

Number Four

FEBRUARY 16, 2022

Owner:	HARRIS COUNTY MUD NO. 132 C/O NORTON ROSE FULBRIGHT US LLP 1301 McKinney, Suite 5100 HOUSTON, TEXAS 77010	
	ATTENTION: TIM STINE	
CONTRACTOR:	ANDROID CONSTRUCTION SERVICES, LLC ATTENTION: JOE GORDIN	ENGINEER: BGE, INC. JOB NO. 7587-00
Contractor is dir	ected to make the following changes in the Cont	tract Documents:
Description of C	Change in Scope of Work: See attached summ	ary
Reason for Cha	ange Order: Additional 6" and 2" Meter and Ser	rvice Line Connections
Change in Cont		Change in Contract Time:
Original Contrac		Change in Contract Time: Original Contract Time 210 Calendar Days
Original Contrac S 1,875,	et Price	Original Contract Time
Original Contract S 1,875, Net Changes from	et Price 397.00	Original Contract Time 210 Calendar Days
Original Contract S 1,875, Net Changes from S 48,	on Previous Change Orders	Original Contract Time 210 Calendar Days Net Changes from Previous Change Orders
Original Contract S 1,875, Net Changes fr S 48, Contract Price	on Previous Change Orders 990.65	Original Contract Time 210 Calendar Days Net Changes from Previous Change Orders 0 Calendar Days
Original Contract \$ 1,875. Net Changes fr. \$ 48. Contract Price \$ 1,924,	om Previous Change Orders 990.65 Prior to This CO	Original Contract Time 210 Calendar Days Net Changes from Previous Change Orders 0 Calendar Days Contract Time Prior to This CO
Original Contract S 1,875. Net Changes fr. S 48. Contract Price S 1,924, Net Increase (D	on Previous Change Orders 990.65 Prior to This CO 387.65	Original Contract Time 210 Calendar Days Not Changes from Previous Change Orders 0 Calendar Days Contract Time Prior to This CO 210 Calendar Days
Original Contract S 1,875. Net Changes fr. S 48. Contract Price S 1,924, Net Increase (D S 30,	on Previous Change Orders 990.65 Prior to This CO 387.65	Original Contract Time 210 Calendar Days Net Changes from Previous Change Orders 0 Calendar Days Contract Time Prior to This CO 210 Calendar Days Net Increase (Decrease) of This CO 0 Calendar Days Contract Time With All Approved Change Orders
Original Contract S 1,875. Net Changes from 48. Contract Price S 1,924. Net Increase (D S 30.) Contract Price	om Previous Change Orders 990.65 Prior to This CO 387.65 Decrease) of This CO 024.13	Original Contract Time 210 Calendar Days Net Changes from Previous Change Orders 0 Calendar Days Contract Time Prior to This CO 210 Calendar Days Net Increase (Decrease) of This CO 0 Calendar Days
Original Contract S 1,875. Net Changes fr. S 48. Contract Price S 1,924. Net Increase (DS 30. Contract Price S 1,954.	om Previous Change Orders 990.65 Prior to This CO 387.65 Decrease) of This CO 024.13 With All Approved Change Orders 411.78	Original Contract Time 210 Calendar Days Not Changes from Previous Change Orders 0 Calendar Days Contract Time Prior to This CO 210 Calendar Days Not Increase (Decrease) of This CO 0 Calendar Days Contract Time With All Approved Change Orders 210 Calendar Days
Original Contract S 1,875. Net Changes from 48. Contract Price S 1,924. Net Increase (D S 30.) Contract Price	om Previous Change Orders 990.65 Prior to This CO 387.65 Decrease) of This CO 024.13 With All Approved Change Orders 411.78	Original Contract Time 210 Calendar Days Net Changes from Previous Change Orders 0 Calendar Days Contract Time Prior to This CO 210 Calendar Days Net Increase (Decrease) of This CO 0 Calendar Days Contract Time With All Approved Change Orders
Original Contract S 1,875. Net Changes fr. S 48. Contract Price S 1,924, Net Increase (D S 30, Contract Price S 1,954, RECOMMENDER By:	om Previous Change Orders 990.65 Prior to This CO 387.65 Decrease) of This CO 024.13 With All Approved Change Orders 411.78 Approved: By:	Original Contract Time 210 Calendar Days Net Changes from Previous Change Orders 0 Calendar Days Contract Time Prior to This CO 210 Calendar Days Net Increase (Decrease) of This CO 0 Calendar Days Contract Time With All Approved Change Orders 210 Calendar Days
Original Contract S 1,875. Net Changes fr. S 48. Contract Price S 1,924, Net Increase (D S 30, Contract Price S 1,954,	om Previous Change Orders 990.65 Prior to This CO 387.65 Decrease) of This CO 024.13 With All Approved Change Orders 411.78 Approved: By:	Original Contract Time 210 Calendar Days Net Changes from Previous Change Orders 0 Calendar Days Contract Time Prior to This CO 210 Calendar Days Net Increase (Decrease) of This CO 0 Calendar Days Contract Time With All Approved Change Orders 210 Calendar Days ACCEPTED: By: Monuful f

Harris County MUD No. 132 Waterline Replacement Phase 2 BGE Job No. 7587-00 CO4-Summary

<u>ltem</u>	Quantity	<u>Unit</u>		Unit Cost	<u>Total</u>
2-Inch Long Service	4.00	EA	\$	2,400.00	\$ 9,600.00
Bore under Sunny Shores Drive to Connect 6" Meter (includes 12"x6" TS&V, 6-inch C900 PVC with 16" Steel Casing, Restrained Joints, Fittings, Disinfection and Pressure Testing, Restoration)	1.00	LS	\$	20,424.13	\$ 20,424.13
	GR	AND TO	ΓAL:		\$ 30,024.13



Android Construction Services, LLC

16195 S Hwy 288 B Angleton Texas 77515 713-236-0600

Date	RFI No.
2/8/2022	8

HC MUD 132 WATER LINE REPLACEMENT

Atascocita Shores Dr. & Sunny Shores Dr. Humble, TX 77346

Description		Amount
Breakdown Cost for Labor, Equipment and Material to Bore Under		
Sunny Shores Dr. to Connect 6" Meter. Includes 12 X 6 TS&V and 6" C900 Pipe with 16" Casing		
Materials to Bore 72 LF of 6" Pipe with 30 LF of 16" Steel Casing	\$6,524.13	\$6,524.13
Includes: Materials for a 12 x 6 TS&V, 80 LF of 6" C900 Restraint		
Joint Pipe, 30 LF of 16" Casing, With 6" Casing Spacers & End		
Seals, Necessary Fittings to Connect 6" Meter:		
Labor and Equipment to Install Steel Casing	\$3,750.00	\$3,750.00
Labor and Equipment to Install 6" C900 Restraint Joint Pipe to Connect 6" Meter:	\$3,200.00	\$3,200.00
Labor and Equipment to Install 12 x 6 TS&V:	\$2,750.00	\$2,750.00
Labor and Equipment for Excavation and Backfill:	\$1,750.00	\$1,750.00
Disinfection and Pressure Testing:	\$1,250.00	\$1,250.00
Restoration	\$1,200.00	\$1,200.00
Subtotal Cost		\$20,424.13
TOTAL COST:		\$20,424.13

CERTIFICATE OF INTERESTED PARTIES **FORM 1295** 1 of 1 OFFICE USE ONLY Complete Nos. 1 - 4 and 6 if there are interested parties. Complete Nos. 1, 2, 3, 5, and 6 if there are no interested parties. **CERTIFICATION OF FILING** 1 Name of business entity filing form, and the city, state and country of the business entity's place Certificate Number: of business. 2022-851571 Android Construction Services, LLC ANGLETON, TX United States Date Filed: 02/16/2022 Name of governmental entity or state agency that is a party to the contract for which the form is being filed. Harris County Municipal Utility District No. 132 Date Acknowledged: Provide the identification number used by the governmental entity or state agency to track or identify the contract, and provide a description of the services, goods, or other property to be provided under the contract. 7587-00 Water Line Replacement Phase 2 - Change Order 4 - Additional 6" and 2" Meter and Service Line Connections Nature of interest 4 Name of Interested Party City, State, Country (place of business) (check applicable) Controlling Intermediary Android Construction Services, LLC Angleton, TX United States 5 Check only if there is NO Interested Party. **6 UNSWORN DECLARATION** _____, and my date of birth is February 12, 1960 My name is Monique Gordin My address is ___ 124 Otter Trail <u>Lake Jackson</u> TX 77566 USA (country) I declare under penalty of perjury that the foregoing is true and correct. Brazoria Texas , on the 16th day of February, 20 22. County, State of Executed in (month) (year)

Forms provided by Texas Ethics Commission

www.ethics.state.tx.us

Signature of authorized agent of contracting business entity (Declarant)

Version V1.1.191b5cdc



February 3, 2022

Harris County MUD No. 132 c/o Myrtle Cruz Inc 3401 Louisiana Street, Suite 400 Houston, Texas 77002

Attention: Karrie Kay

Re: Pay Estimate No. 3
Harris County MUD 132
Lift Station No. 2 and No. 3 Rehabilitation
BGE Job No. 7678-00

Dear Ms. Kay:

Enclosed herewith is Pay Estimate No. 3 from T. Gray Utility & Rehab Co., LLC for work performed on the referenced project for the period indicated. I have reviewed the quantities completed and submitted for payment, and recommend that this estimate be processed for payment. The enclosed estimate is for your further handling and processing.

Should you have any questions regarding this pay estimate, please contact me at 281-558-8700.

Sincerely,

Gary L. Goessler, PE Project Manager, Construction Management TBPE Registration No. F-1046

cc: Marcus Tamez – T. Gray Utility & Rehab Co., LLC
Troy Stevens – T. Gray Utility & Rehab Co., LLC
Kathleen Ellison – Norton Rose Fulbright US LLP
Jane Maher – Norton Rose Fulbright US LLP
Nick Bailey, PE – BGE
Kyle Adams, PE – BGE
Aaron Orozco, PE – BGE

G:\TXH\Projects\Districts\HCMUD132\7678-00-LS_2_3_Rehab\PW\03_Constr\07_Pay_Est\PE3.docx

Lift Station No. 2 and No. 3 Rehabilitation

T. Gray Utility & Rehab Co., LLC 5039 Steffani Lane

Contractor.

Houston, Texas 77041

Attention: Marcus Tamez

Капіе Кау
tion:
Atten

Pay Estimate No.	က		BGE Job No.	7678-00
Original Contract Amount:	±.	240,895.00	Estimate Period:	08/01/21 - 01/31/22
Change Orders:	69		Contract Date:	October 26, 2020
Current Contract Amount:	49	240,895.00	Notice to Proceed:	December 1, 2020
Completed to Date:	69	147,531.25	Contract Time:	150 Calendar Days
Retainage 10%	↔	14,753.13	Time Charged:	427 Calendar Days
Baiance:	₩	132,778.13	Approved Extensions:	0 Calendar Days
Less Previous Payments:	69	98,658.00	Time Remaining:	-277 Calendar Days
Current Payment Due:	€9	34,120.13		

Recommended for Approval:

Gary L. Goessler, PE Project Manager, Construction Management TBPE Registration No. F-1046



February 2, 2022

Harris County MUD No. 132 c/o Myrtle Cruz Inc 3401 Louisiana Street, Suite 400 Houston, Texas 77002

Attention: Karrie Kay

Re: Pay Estimate No. 4

Harris County MUD 132

Water Plant 1 and 2 Rehabilitation

BGE Job No. 8955-00

Dear Ms. Kay:

Enclosed herewith is Pay Estimate No. 4 from D&M Tank LLC for work performed on the referenced project for the period indicated. I have reviewed the quantities completed and submitted for payment, and recommend that this estimate be processed for payment. The enclosed estimate is for your further handling and processing.

Should you have any questions regarding this pay estimate, please contact me at 281-558-8700.

Sincerely,

Gary L. Goessler, PE

Project Manager, Construction Management

TBPE Registration No. F-1046

cc: Mario Vela Jr – D&M Tank LLC
Mario Vela – D&M Tank LLC
Kathleen Ellison – Norton Rose Fulbright US LLP
Jane Maher – Norton Rose Fulbright US LLP
Nick Bailey, PE – BGE
Kyle Adams, PE – BGE
Aaron Orozco, PE – BGE

G:\TXH\Projects\Districts\HCMUD132\8955-00-WP1_2_Rehab\PW\03_Constr\07_Pay_Esr\PE4.docx

Water Plant 1 and 2 Rehabilitation

Contractor: D&M Tank LLC 6901 Mansfield Cardinal Road

Kennedale, Texas 76060

Harris County MUD No. 132	c/o Myrtle Cruz Inc	3401 Louisiana Street, Suite 400	Houston, Texas 77002
Owner:			

Karrie Kay Attention:

	257,880.00
4	€>
Pay Estimate No.	Original Contract Amount:

,	
₩	
Change Orders:	

257,880.00	
£: \$	
itract Amoun	
Current Con	

227,700.00	22,770.00
↔	69
Date:	10%
Completed to Date:	Retainage

148,185.00 Less Previous Payments: \$

56,745.00

Current Payment Due:

204,930.00

Balance:

Recommended for Approval:

Gary L. Goessler, PE

Project Manager, Construction Management TBPE Registration No. F-1046

Attention: Mario Vela Jr.

8955-00 BGE Job No.

01/01/22 - 01/31/22 Estimate Period:

October 18, 2021 Octber 6, 2021 Notice to Proceed: Contract Date:

180 Calendar Days Contract Time:

106 Calendar Days Time Charged: 0 Calendar Days Approved Extensions: 74 Calendar Days Time Remaining:



February 14, 2022

Lisa Diecks – Project Coordinator Hill Foley Rossi and Associates, LLC 3680 Pleasant Hill Road, Suite 200 Duluth, Georgia 30096

Re: Harris County Municipal Utility District No. 132 (the "District")
Proposed Heartland Dental
6500 FM 1960 E, Humble, TX 77346
Construction Plan Review

Dear Ms. Diecks:

The construction plans for the proposed Heartland Dental have been reviewed. BGE, Inc. (BGE) offers no objection concerning the water and sanitary sewer connections being made according to these approved drawings. The District's approval of the construction plans is for the waterline and sanitary sewer connections only.

You or the contractor shall contact Mr. Allen Jenkins with Inframark, the District's Operator, at (281) 209-2100 for all water line and sanitary sewer requirements, inspections, payment of fees, etc. Any connections, modifications, or adjustments to District facilities shall be witnessed, inspected and approved by Inframark prior to backfill. Any comments or concerns from Inframark, based on their field review of the construction for compliance with the District's Rate Order Resolution, shall be adequately addressed. This includes the installation and proper sizing of water taps, backflow prevention, grease traps, sampling wells, service lines, and other items as required.

Thank you for your cooperation with the District's construction review process. Please contact me if you have any questions or if you need any additional information.

Sincerely,

Nicholas N. Bailey, P.E.

BGE. Inc.

cc: Board of Directors; Harris County MUD 132

Ms. Kathleen Ellison and Ms. Jane Maher; Norton Rose Fulbright

Mr. Allen Jenkins; Inframark



CATALYST TECHNICAL GROUP, INC.

440 Cobia Drive, #1503, Katy, TX 77494 , TBPE Firm # 15775 **Phone**: 832-913--1888 **Email:** info@texasctgroup.com

February 12, 2022

Mr. Nicholas N. Bailey, PE 1450 Lake Robbins Drive, Suite 310 The Woodlands, TX 77380

Phone: 832-592-2725, Email: NBailey@bgeinc.com

REF: *Utility Availability Request* for proposed Apartments @ 20001 Atascocita Shore Dr. Humble Texas - 77346. (HCMUD 132)

Dear Mr. Nicholas

Catalyst Technical Group, Inc (CTG) has been retained to provide engineering services for a proposed development at the above referenced location in Harris County. The site is currently vacant. The proposed development will incorporate the construction of Two new Four-story apartment buildings (Total 144 apartments) and Club house with pool

Legal Description:

5.942 acres of land in the John survey, abstract no. 479, Harris county, Texas, and being out of reserves "D" in block 8 of Atascocita shores section 3, according to the plat thereof recorded in volume 212, page 66 of the map records of Harris county, Texas

Name	Units	1	Service Unit Equivalency		Water Capacity (GPD) *	Wastewater Capacity (GPD) *
Residence						***************************************
Apartment						
with						
Washer/Dryer	144	0.476	Per Apt.	68.544	17,136	17,136
TOTAL				68.544	17,136	17,136

^{*}Note: 1 Service Unit = 250 GPD

Please consider this correspondence as a request for the Utility Availability letter for this site to aid the intended development. Should you have any questions or need further information on this project please feel free to call or email me (info@texasctgroup.com) at your convenience.

Regards,

Rafiq Rahim Ali Project Manager

Attachments: HCAD Printout of the property; Conceptual Site Plan; Topo survey

HARRIS COUNTY APPRAISAL DISTRICT REAL PROPERTY ACCOUNT INFORMATION 1064880000001

Tax Year: 2021

Print

Owner and Property Information											
Owner Name & M A FAMILY MANAGMENT LLC Mailing Address: 1404 BOXWOOD CT LUFKIN TX 75904-5383					Legal Description: RES D BLK 8 ATASCOCITA SHORES SEC 3 Property Address: 0 ATASCOCITA SHORES DR HUMBLE TX 77346						
State Class Code	Land Use Code	Building Class	Total Units	Land Area	Buildin Area	g Net Rentable Area	Neighborhood	Market Area	Map Facet	Key Map ^{ï27}	
C2 Real, Vacant Commercial	8002 Land Neighborhood Section 2	Е	ō	257,623 SF	0	0	9619.07	330 ISD 18 - Kingwood Area	5968C	3385	

Value Status Information

Value Status	Value Status Notice Date		Shared CAD	
Noticed	4/2/2021	Protest Received	No	

Exemptions and Jurisdictions

Exemption Type	Districts	Jurisdictions	Exemption Value	ARB Status	2020 Rate	2021 Rate
None	018	HUMBLE ISD		Not Certified	1.384050	
	040	HARRIS COUNTY		Not Certified	0.391160	
	041	HARRIS CO FLOOD CNTRL		Not Certified	0.031420	
	042	PORT OF HOUSTON AUTHY		Not Certified	0.009910	
	043	HARRIS CO HOSP DIST		Not Certified	0.166710	
	044	HARRIS CO EDUC DEPT		Not Certified	0.004993	
	045	LONE STAR COLLEGE SYS		Not Certified	0.107800	
	432	HC MUD 132		Not Certified	0.088000	
	631	HC EMERG SRV DIST 46		Not Certified	0.100000	

Texas law prohibits us from displaying residential photographs, sketches, floor plans, or information indicating the age of a property owner on our website. You can inspect this information or get a copy at HCAD's information center at 13013 NW Freeway.

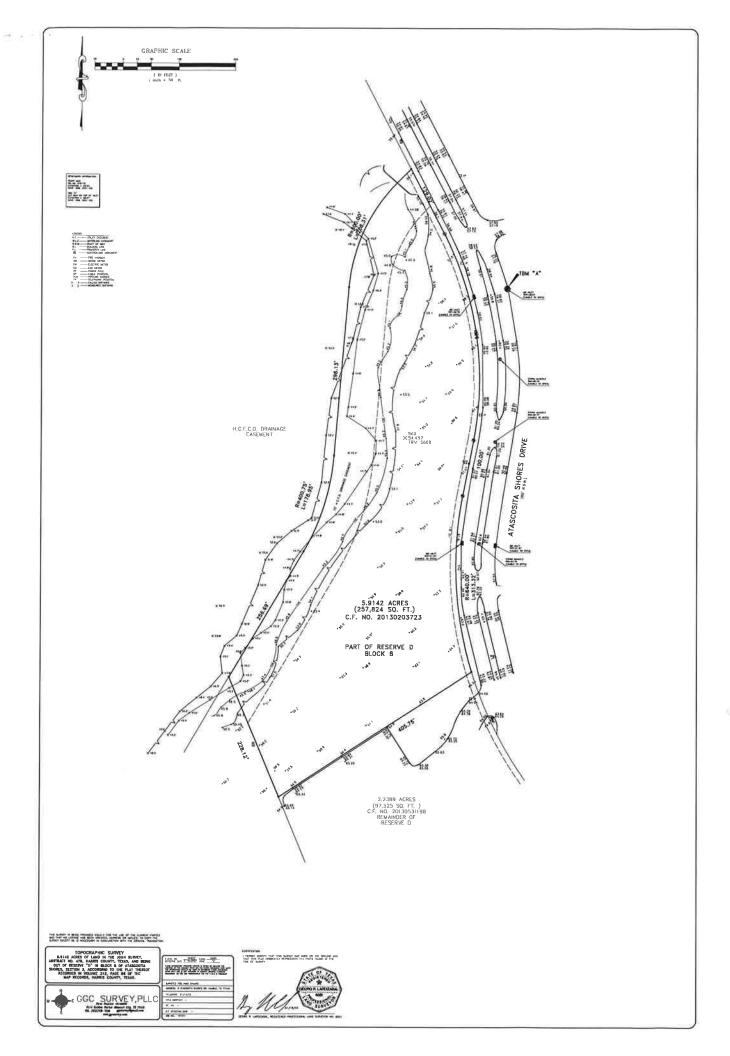
Valuations

Value a	as of January 1, 20	20	Value as of January 1, 2021		
Market Appraised			Market	Appraised	
Land	778,022		Land	778,022	
Improvement	0		Improvement	0	
Total	778,022	778,022	Total	778,022	778,022

Land

Market Value Land												
Line	Description	Site Code	4	Unite	Size Factor	Site Factor	Appr O/R Factor	Appr O/R Reason	Total Adj	Unit Price	Adj Unit Price	Value
1	8002 Land Neighborhood Section 2	4300	SF	154,574	1.00	1.00	1,00	Shape or Size	1.00	5.00	5.00	772,870.00
2	4546 Drainage Easement	4546	SF	103,049	1.00	1.00	1.00	Restr or Non-Conf	1.00	0.05	0.05	5,152.00

Building



Harris County Municipal Utility District No. 132

1301 McKinney, Suite 5100 Houston, Texas 77010-3095

February 17, 2022

Texas Department of Transportation Houston District Design-Utility Section 7600 Washington Avenue, 4th Floor Houston, TX 77007 Attention: Hope Leal Hope.leal@txdot.gov

Re: Utility Joint Use Acknowledgement Reimbursable Utility Adjustment in

connection with U Number: 715957

Gentlemen:

Reference is made to that certain Quit Claim of Easements and Facilities of even date herewith executed by Harris County Municipal Utility District No. 132 (the "District"), which instrument quitclaims the District's right and title to the easements and the facilities in the highway right of way of FM 1960 from east of Twigsworth Lane to West of San Jacinto River Bridge (the "Highway Right of Way") to the State of Texas acting through the Texas Department of Transportation. Following the execution of such instrument, the District will not retain title to any property rights within the Highway Right of Way and consequently, the District hereby cancels the Utility Joint Use Acknowledgement Reimbursable Utility Adjustment arrangement with Texas Department of Transportation.

Nothing herein should be construed to apply to District facilities within the Highway Right of Way under permits from the Texas Department of Transportation.

Very truly yours,

Tim Stine, President

^{108470253.1} Exhibit G

Notice of Confidentiality Rights: If you are a natural person, you may remove or strike any of the following information from this instrument before it is filed for record in the public records: your Social Security Number or your Driver's License Number.



NOTE: THIS FORM IS INTENDED SOLELY FOR USE BY THE TEXAS DEPARTMENT OF TRANSPORTATION. USE OF THIS FORM BY PRIVATE PARTIES ATTEMPTING TO QUITCLAIM OR CONVEY PROPERTY MAY RESULT IN THE UNINTENDED CONVEYANCE OF THE GRANTOR'S INTEREST TO THE STATE OF TEXAS.

QUITCLAIM DEED

THE STATE OF TEXAS	§	ROW CSJ: 1685-03-101
	§	
COUNTY OF HARRIS	§	KNOW ALL MEN BY THESE PRESENTS:

That, Harris County Municipal Utility District No. 132, a political subdivision of the State of Texas located in the County of Harris, State of Texas, hereinafter referred to as Grantors, whether one or more, for and in consideration of the sum of Ten Dollars (\$10.00) and other good and valuable consideration to Grantors in hand paid by the State of Texas, acting by and through the Texas Transportation Commission, the receipt of which is hereby acknowledged, and for which no lien is retained, either expressed or implied, have Quitclaimed and do by these presents Bargain, Sell, Release and forever Quitclaim unto the State of Texas all of Grantors' right, title, interest, claim and demand in and to those certain tracts or parcels of land, including any improvements thereon, situated in the County of Harris, State of Texas, more particularly described in Exhibit "A," attached hereto and incorporated herein for any and all purposes; provided however, THE PROPERTIES ARE TRANSFERRED TO AND ACCEPTED BY THE STATE OF TEXAS IN THEIR EXISTING CONDITION, "AS IS" AND WITHOUT WARRANTY OR REPRESENTATION, EXPRESS OR IMPLIED, AS TO MERCHANTABILITY, SUITABILITY, OR FITNESS FOR A PARTICULAR PURPOSE.

TO HAVE AND TO HOLD for said purposes together with all and singular the rights, privileges, and appurtenances thereto in any manner belonging unto the said State of Texas forever.

IN WITNESS WHEREOF, this instrument was approved by the Board of Directors of Harris County Municipal Utility District No. 132 on the 17th day of February, 2022 and executed by the President of Harris County Municipal Utility District No. 132.

Harris County Municipal Utility District No. 132
By: Tim Stine, President

Grantee's Address: TxDOT Headquarters, 125 E. 11th Street, Austin, TX 78701

Form ROW-N-30 (Rev. 12/19) Page 2 of 3

Acknowledgement State of Texas County of This instrument was acknowledged before me on				
The ack	nowledging person(s) personally appeared by:			
	physically appearing before me. appearing by an interactive two-way audio and video communication that meets the requirements for online notarization under Texas Government Code chapter 406, subchapter C.			
	Notary Public's Signature			
State of County	Texas of Harris			
This ins	strument was acknowledged before me on February, 2022 by Tim Stine, President of Harris County Municipal			
District	No. 132, a political subdivision of the State of Texas, on behalf of said political subdivision.			
The ack	enowledging person(s) personally appeared by:			
	physically appearing before me. appearing by an interactive two-way audio and video communication that meets the requirements for online notarization under Texas Government Code chapter 406, subchapter C.			
	Notary Public's Signature			

Form ROW-N-30 (Rev. 12/19) Page 3 of 3

EXHIBIT "A"

- 1. Water Main Easement recorded in the Real Property Records of Harris County, Texas under File No. K000655 on May 1, 1985;
- 2. Sanitary Sewer Force Main and Waterline Easement recorded in the Real Property Records of Harris County, Texas under File No. H646984 on October 6, 1982;
- 3. Water Line Easement recorded in the Real Property Records of Harris County, Texas under File No. H766530 on January 6, 1983;
- 4. Sanitary Sewer Force Main recorded in the Real Property Records of Harris County, Texas under File No. H766531 on January 6, 1983.

CERTIFICATE FOR ORDER CALLING DIRECTORS ELECTION

THE STATE OF TEXAS COUNTY OF HARRIS HARRIS COUNTY MUNICIPAL UTILITY DISTRICT NO. 132	\$ \$
We, the undersigned officers of the Board of Directors Municipal Utility District No. 132 (the "District") hereby certify as	` ,
1. The Board convened in regular session, open to to at Norton Rose Fulbright US LLP, 1301 McKinney, Suite 5100, teleconference at 1-346-248-7799 Meeting ID: 986 1325 9968 members of the Board, to-wit:	, Houston, Texas 77010 and via
Tim Stine, President Don House, Vice President Gregg Mielke, Secretary Michael Whitaker, Assistant Secretary Darrell Jamison, Assistant Secre	•
All members of the Board were present, except Director(s) a quorum. Whereupon among other business, the following was written	, thus constituting is transacted at such Meeting: <i>A</i>
ORDER CALLING DIRECTORS ELEC	CTION
was duly introduced for the consideration of the Board and read and seconded that such Order be adopted; and, after due discus it the adoption of such Resolution, prevailed and carried by the f	ssion, such motion, carrying with
AYES: NOES:	

2. A true, full, and correct copy of the aforesaid Order adopted at the Meeting described in the above and foregoing paragraph is attached to and follows this Certificate; such Order has been duly recorded in the Board's minutes of such Meeting; the above and foregoing paragraph is a true, full, and correct excerpt from the Board's minutes of such Meeting pertaining to the adoption of such Resolution; the persons named in the above and foregoing paragraph are the duly chosen, qualified, and acting officers and members of the Board as indicated therein; each of the officers and members of the Board was duly and sufficiently notified officially and personally, in advance, of the time, place, and purpose of such Meeting, and that such Order would be introduced and considered for adoption at such Meeting and each of such officers and members consented, in advance, to the holding of such Meeting for such purpose; and such Meeting was open to the public, and public notice of the time, place, and purpose of such Meeting was given, all as required by Chapter 551, Texas Government Code, as amended, and Section 49.063, Texas Water Code, as amended.

51241119.2 Exhibit H

SIGNED AND SEALED this February 17, 2022.

	HARRIS COUNTY MUNICIPAL UTILITY DISTRICT NO. 132
	President, Board of Directors
ATTEST:	
Secretary, Board of Directors	
(DISTRICT SEAL)	

ORDER CALLING DIRECTORS ELECTION

WHEREAS, Harris County Municipal Utility District No. 132 (the "District") is required to hold a Directors Election on the first Saturday in May unless each candidate in the election is unopposed; and

WHEREAS, the Board of Directors (the "Board") of the District deems it necessary and appropriate to establish the procedures whereby such election may be held;

IT IS, THEREFORE, ORDERED BY THE BOARD THAT:

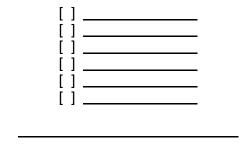
- 1. Pursuant to Section 49.103 of the Texas Water Code and Section 41.001 of the Election Code, an election shall be held for and within the District on May 7, 2022 from 7:00 a.m. to 7:00 p.m. for the election of two Directors for the District, each of whom shall serve a four-year term.
- 2. The Board finds it is impracticable to hold the election at a public building within the District. The election shall be held in the _____ Room of the Atascocita Lutheran Church, 7927 FM 1960 East, Humble, Texas, 77346, a location within the District. The entire District shall be and its boundaries are designated as one election precinct.
- 3. Early voting in such election by personal appearance shall be conducted in the Room at the Atascocita Lutheran Church, 7927 FM 1960 FM East, Humble, Texas, 77346, being the main early voting polling place within the boundaries of the District. The Early Voting Clerk shall keep the office open for early voting by personal appearance from April 25, 2022, through April 29, 2022 (Monday through Friday), from 10 a.m. to 7:00 p.m. and Monday, May 2, 2022, and Tuesday, May 3, 2022, from 10:00 a.m. to 7:00 p.m.
- 4. Applications for ballot by mail shall be mailed to Jane Maher, Election Agent for Harris County Municipal Utility District No. 132, at 1301 McKinney Street, Suite 5100, Houston, Texas 77010, which is the Early Voting Clerk's official mailing address. The Early Voting Clerk's email address is jane.maher@nortonrosefulbright.com. Telephone: 713-651-5589. Applications for ballots by mail may be delivered by common or contract carrier to the same address. Applications for Ballots by Mail (ABBMs) must be received no later than the close of business on April 26, 2022. Federal Post Card Applications (FPCAs) must be received no later than the close of business on April 26, 2022.
- 5. The ballots for such election shall be prepared in sufficient number and in conformity with the Texas Election Code, as it may be amended from time to time, and shall be substantially as follows:

HARRIS COUNTY MUNICIPAL UTILITY DISTRICT NO. 132

DIRECTORS ELECTION MAY 7, 2022

OFFICIAL BALLOT

Vote for none, one or two candidates of your choice by placing an "X" or filling in the shape beside the candidates' names.



- 6. Such election shall be held and conducted in all respects as provided by applicable law. Notice of the election will be given by posting notice of the election on the bulletin board within the District used for posting notices of the meetings of the Board and in a public place in each election precinct in the District at least 21 days before the election.
- 7. In the event the Secretary of the Board certifies that a candidate is unopposed for election to an office, the Board hereby determines that, pursuant to Sections 2.051 through 2.054 of the Election Code, it will declare such unopposed candidate elected to the office without an election.
- 8. Voting will be conducted by paper ballot or by electronic voting system certified by the Texas Secretary of State as complying with the requirements of an accessible voting system established by the Help America Vote Act, if requested by a qualified voter in the District not later than the 45th day before the date of the election.
- 9. The officers of the Board are each authorized to evidence adoption of this Order and directed to do any and all things legal and necessary to hold such election and otherwise to carry out the intent hereof.
- 10. In case any provision in this Order shall be invalid, illegal or unenforceable, the validity, legality and enforceability of the remaining provisions shall not in any way be affected or impaired thereby.

* * *